

Published: March 20, 2020 3:29 pm

Most	Impa	cted	Counties

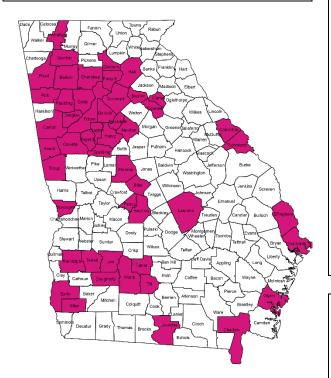
Most Impacted Counties			
Counties	Cases	*Change	Fatalities
Fulton	79	+13	2
Cobb	45	+8	1
Bartow	40	+14	0
Dougherty	38	+18	4
DeKalb	35	+13	0
Gwinnett	20	+8	0
Cherokee	13	-4	0
Fayette	10	+1	1
Clarke	9	+1	0
Clayton	9	+3	0
Lee	8	+5	0
Richmond	7	+5	0
Carroll	7	+7	0
Lowndes	6	0	0
Henry	6	+3	0
Floyd	6	0	2
Hall	5	0	0
Coweta	5	+2	0
Newton	4	+1	0
Paulding	3	0	0
Gordon	3	-1	0
Forsyth	3	0	0
Troup	2	0	0
Terrell	2	+2	0
Glynn	2	0	0
Worth	2	+2	0
Unknown	24		

Fatality numbers unavailable at the time of this report. Updated numbers will be reflected on tomorrow's report.

- * Change within the past 24 hours
- * Number in red indicates increase in cases

Changes in RED

Cumulative Cases Positives Fatalities Georgia 420 13 U.S. 14,631 210 World 266,082 11,153



COVID-19 cases positive counties: 50

Unknown counties have not yet been confirmed by DPH.

Situation Report # 005

Hot Topic

Relief Supplies Ordered

- 1. 1,450 Ventilators
- 2. 520,000 Surgical masks
- 3. 510,000 Pairs of surgical gloves
- 4. 295,000 Medical face shields
- 5. 260,000 Isolation gowns
- 6. 260,000 N95 masks
- 7. 25,000 Clean room bouffant (hair covers)
- 8. 25,000 Pairs of shoe covers
- 9. 25,000 Surgical gowns
- 10. 10,000 gallons of hand sanitizer from Old Fourth Distillery
- 11. 2,000 Tyvek suits
- 12. 1,000 Pairs of medical goggles
- 13. 13 Trailers for isolation site (with the 7 DPH bought we have 20 total)
- 14. 8 Tents for drive thru testing sites
- 15. 2 Aeroclave sanitizers These are used to disinfect and sanitize buildings the large unit can sanitize a high school gym in 15 minutes.
- 16. 1 Federal medical station

Reference

www.dph.georgia.gov www.gema.ga.gov www.cdc.gov www.coronavirus.gov www.gadoe.org

COVID-19 Hotline



Published: March 21, 2020 12:40 pm

Most Impacted Counties

Most Impacted Counties			
Counties	Cases	*Change	Fatalities
Fulton	92	+13	2
Bartow	56	+16	0
Cobb	49	+4	1
Dougherty	46	+8	6
DeKalb	37	+2	0
Gwinnett	23	+3	0
Cherokee	17	+4	0
Lee	14	+6	0
Clayton	11	+2	0
Clarke	10	+1	0
Fayette	9	-1	1
Richmond	9	+2	0
Floyd	8	+2	2
Carroll	7	0	0
Coweta	7	+2	0
Lowndes	7	+1	0
Hall	6	+1	0
Henry	6	0	0
Newton	4	0	0
Forsyth	3	0	0
Gordon	3	0	0
Paulding	3	0	0
Polk	3	+1	0
Troup	3	+1	0
Baldwin	2	+2	
Chatham	2	+1	0
Unknown	31	+7	

Fatality numbers unavailable at the time of this report. Updated numbers will be reflected on tomorrow's report.

- * Change within the past 24 hours
- * Number in red indicates increase in cases

Changes in RED

Cumulative Cases Positives Fatalities Georgia 507 14 U.S. 19,931 275 World 287,239 11,921



COVID-19 cases positive counties: 55

Unknown counties have not yet been confirmed by DPH.

Situation Report # 006

Hot Topic?

Relief Supplies Ordered

- 1. 1,450 Ventilators
- 2. 520,000 Surgical masks
- 3. 510,000 Pairs of surgical gloves
- 4. 295,000 Medical face shields
- 5. 260,000 Isolation gowns
- 6. 260,000 N95 masks
- 7. 25,000 Clean room bouffant (hair covers)
- 8. 25,000 Pairs of shoe covers
- 9. 25,000 Surgical gowns
- 10. 10,000 gallons of hand sanitizer from Old Fourth Distillery
- 11. 2,000 Tyvek suits
- 12. 1,000 Pairs of medical goggles
- 13. 13 Trailers for isolation site (with the 7 DPH bought we have 20 total)
- 14. 8 Tents for drive thru testing sites
- 15. 2 Aeroclave sanitizers These are used to disinfect and sanitize buildings the large unit can sanitize a high school gym in 15 minutes.
- 16. 1 Federal medical station

Reference

www.dph.georgia.gov www.gema.ga.gov www.cdc.gov www.coronavirus.gov www.gadoe.org

COVID-19 Hotline

(844) 442-2681

COVID2019 SITREP-V4



Published:

Most Impacted Counties

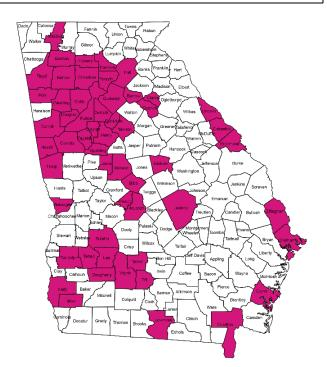
	i impacted		•
Counties	Cases	*Change	Fatalities
			·

*Change within the past 24 hours Number in red indicates increase in cases

Changes in RED

Cumulative Cases

	Positives	Fatalities
Georgia		
U.S.		
World		



COVID-19 cases positive counties:

*Based on patient county of residence when known

Situation Report #

Hot Topic

Access for Deaf and Hard of Hearing

GEMA/HS is working closely with the group All Hands On to provide critical information to the Deaf and Hard of Hearing Community in Georgia. A team of American Sign Language interpreters is embedded at the State Operations Center and is producing informational videos regarding COVID-19 in ASL that are broadcast across our social media platforms. They are also providing interpreting services for Governor's press conferences. Presidential Executive Order 13166 - "Improving Access to Services for Persons with Limited English Proficiency" requires meaningful access consistent with the fundamental mission of the agency. Georgia is in full compliance with this EO.

Fatality Statistics

Median age: 67

Median Age Range: **42-85 years**Sex: Male **11** Female **12**

Cases with pre-existing condition: 19 (3 unknown)

Reference

www.dph.georgia.gov www.gema.ga.gov www.cdc.gov www.coronavirus.gov

COVID-19 Hotline

(844) 442-2681

COVID2019 SITREP-V4



Published: March 23, 2020 1:01 pm

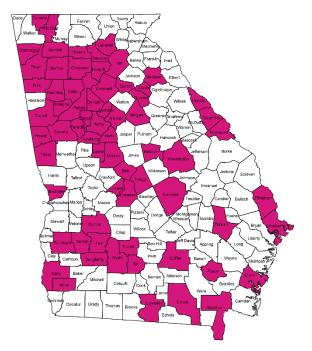
Most Impacted Counties			
Counties	Cases	*Change	Fatalities
Fulton	145	+37	2
Cobb	79	+18	5
DeKalb	75	+30	
Dougherty	64	+16	6
Bartow	61	+4	1
Gwinnett	34	+7	1
Carroll	21	+7	
Cherokee	20	+2	
Clayton	18	+5	1
Lee	16	0	
Clarke	14	+5	
Richmond	11	+1	
Fayette	10	+1	2
Floyd	10	+1	1
Hall	10	+1	
Coweta	9	+1	2
Henry	9	+2	1
Lowndes	8	0	
Douglas	7	+3	
Forsyth	7	+3	
Gordon	5	+1	
Paulding	5	+1	
Chatham	4	0	
Glynn	4	+1	
Unknown	45	+7	

^{*} Change within the past 24 hours

Number in red indicates increase in cases

Changes in RED

Cumulative Cases				
Positives Fatalities				
Georgia	772	25		
U.S.	35,530	473		
World 354,677 15,436				



COVID-19 cases positive counties: 67

Situation Report # 008

Hot Topic

Why are reporting numbers different?

In order for DPH to report a COVID-19 case or death, the case must be confirmed by the department through testing or postmortem examination. It is a necessary step in ensuring that the information released is accurate. The biggest current lag in reporting is providers receiving results and reporting them to the state, as the state does not directly receive many of the test results. Any private provider who orders a test receives the results and then must report them to the Department of Public Health since COVID-19 is now a reportable disease.

Fatality Statistics

Median age: 69

Age Range: **42-85 years**Sex: Male **12** Female: **13**

Cases with pre-existing condition: 20 (4 unknown)

Reference

www.dph.georgia.gov www.gema.ga.gov www.cdc.gov www.coronavirus.gov www.gadoe.org

COVID-19 Hotline

^{*}Based on patient county of residence when known



Published: March 24, 2020 1:06 pm

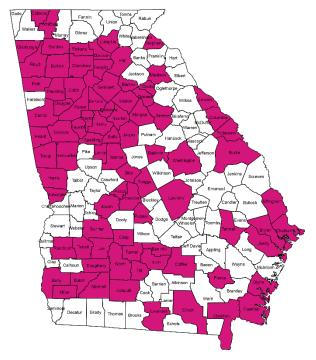
Most Impacted Counties			
Counties	Cases	*Change	Fatalities
Fulton	184	+39	4
DeKalb	94	+19	
Dougherty	90	+26	5
Cobb	86	+7	5
Bartow	75	+14	1
Gwinnett	45	+11	1
Cherokee	28	+8	
Carroll	26	+5	
Clayton	21	+3	1
Lee	20	+4	1
Clarke	16	+2	
Hall	14	+4	
Henry	13	+4	1
Fayette	12	+2	2
Douglas	11	+4	
Floyd	11	+1	1
Lowndes	11	+3	
Richmond	11	0	
Coweta	10	+1	2
Forsyth	8	+1	1
Polk	8	+4	
Chatham	7	+3	
Gordon	7	+2	1
Rockdale	7	+3	
Unknown	81	+36	

^{*} Change within the past 24 hours

Number in red indicates increase in cases

Changes in RED

Cumulative Cases				
Positives Fatalities				
Georgia	1,026	32		
U.S. 46,805 593				
World	398,107	17,454		



COVID-19 cases positive counties: 85

*Based on patient county of residence when known

Situation Report # 009

Hot Topic

Suspension of Service Cutoff by Utility Companies

In response to the loss of jobs and income during the COVID-19 pandemic, a number of Georgia utility companies, (light, gas, water, phone, etc.) have suspended disconnecting service due to nonpayment. To see if this applies to your provider, you may download a listing of companies currently providing this service on our website, https://gema.georgia.gov/ under Coronavirus Information.

Fatality Statistics

Median age: 68

Age Range: **33-95 years**Sex: Male **18** Female: **14**

Cases with pre-existing condition: 24 (7 unknown)

Reference

www.dph.georgia.gov www.gema.ga.gov www.cdc.gov www.coronavirus.gov www.gadoe.org

COVID-19 Hotline



Published: March 25, 2020 12:57 pm

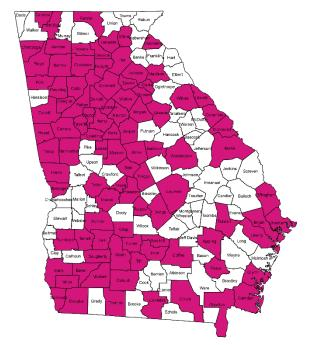
Most Impacted Counties			
Counties	Cases	*Change	Fatalities
Fulton	198	+14	4
DeKalb	116	+22	
Dougherty	109	+19	7
Cobb	101	+15	5
Bartow	78	+3	1
Gwinnett	48	+3	1
Cherokee	31	+3	
Carroll	27	+1	
Lee	25	+5	3
Clayton	22	+1	1
Clarke	19	+3	
Hall	19	+5	
Douglas	17	+6	1
Floyd	14	+3	1
Fayette	12	0	2
Henry	12	-1	1
Lowndes	11	0	
Coweta	10	0	2
Richmond	10	-1	
Forsyth	9	+1	1
Rockdale	9	+2	1
Gordon	8	+1	1
Polk	8	0	
Chatham	7	0	
Unknown	153	+72	

^{*} Change within the past 24 hours

Number in red indicates increase in cases

Changes in RED

Cumulative Cases					
Positives Fatalities					
Georgia 1,247 40					
U.S. 55,568 809					
World	World 441,187 19,784				



COVID-19 cases positive counties: 96

Hospitalized: 394

Situation Report # 010

Hot Topic

Quarantine vs Isolation

While you may have heard these terms used interchangeably, they mean very different things. Quarantine is what happens when a person is not sick, who has **NOT** tested positive for the virus, separates hin/herself by staying home or sheltering in place.

When a person has tested positive for COVID-19, whether they are well or sick, but do not need to be hospitalized, is placed in isolation, or should isolate from other household members and not go out into the public for any reason.

Fatality Statistics

Median age: 67

Age Range: 33-99 years

Sex: Male 23 Female: 17

Cases with pre-existing condition: 27

(12 unknown)

Reference

www.dph.georgia.gov www.gema.ga.gov www.cdc.gov www.coronavirus.gov www.gadoe.org

COVID-19 Hotline

^{*}Based on patient county of residence when known



Published: March 26, 2020 1:24 pm

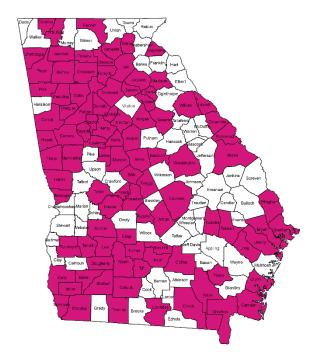
Most Impacted Counties			
Counties	Cases	*Change	Fatalities
Fulton	211	+13	7
Dougherty	156	+47	9
DeKalb	129	+13	1
Cobb	115	+14	5
Bartow	86	+8	1
Gwinnett	75	+27	1
Carroll	50	+23	
Cherokee	38	+7	
Clayton	32	+10	1
Lee	30	+5	3
Henry	25	+13	1
Clarke	24	+5	1
Hall	21	+2	
Douglas	18	+1	1
Floyd	16	+2	1
Forsyth	15	+6	1
Fayette	14	+2	2
Coweta	12	+2	2
Lowndes	12	+1	
Rockdale	12	+3	1
Spalding	11	+5	
Columbia	10	+4	
Mitchell	10	+6	
Newton	10	+3	
Unknown	166	+13	

^{*} Change within the past 24 hours

Number in red indicates increase in cases

Changes in RED

<u>Cumulative Cases</u>		
	Positives	Fatalities
Georgia	1,525	48
U.S.	69,684	1,049
World	495,086	22,295



COVID-19 cases positive counties: 97

Hospitalized: 473

Situation Report # 011

Hot Topic

Calling 911

In this era of COVID-19 pandemic, our Emergency Response Services, police, fire, and paramedic are having to respond to non emergencies. Do Not call 911 if you do not have a critical emergency. Businesses or individuals not adhering to social distancing nor shelter in place orders is NOT a critical emergency.

Some examples of critical emergency are:

- Heart Attacks
 - CrimesStrokes
- Car Accidents
- ShootingsFires
- Seizures
- Break-insDrownings

Fatality Statistics

Median age: 67

Age Range: 33-95 years
Sex: Male 25 Female: 23

Cases with pre-existing condition: 32

(15 unknown)

Reference

www.dph.georgia.gov www.gema.ga.gov www.cdc.gov www.coronavirus.gov www.gadoe.org

COVID-19 Hotline

^{*}Based on patient county of residence when known



Published: March 27, 2020 1:40 pm

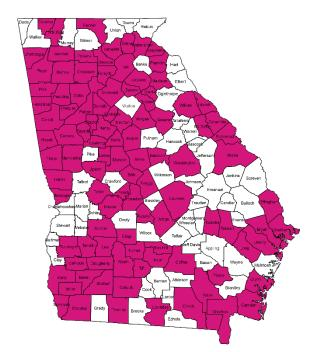
Mo	Most Impacted Counties			
Counties	Cases	*Change	Fatalities	
Fulton	307	+96	12	
Dougherty	193	+37	12	
DeKalb	181	+52	2	
Cobb	144	+29	5	
Gwinnett	102	+27	1	
Bartow	98	+12	1	
Carroll	55	+5		
Cherokee	46	+8		
Clayton	46	+14	1	
Henry	40	+15	1	
Lee	35	+5	5	
Clarke	32	+8	2	
Douglas	27	+9	1	
Hall	24	+3		
Floyd	20	+4	1	
Coweta	19	+7	2	
Fayette	19	+5	2	
Forsyth	19	+4	1	
Lowndes	16	+4	1	
Rockdale	16	+4	1	
Newton	15	+5		
Mitchell	14	+4		
Gordon	12	+3	1	
Paulding	12	+5		
Unknown	217	+51	2	

^{*} Change within the past 24 hours

Number in red indicates increase in cases

Changes in RED

<u>Cumulative Cases</u>		
	Positives	Fatalities
Georgia	2,001	64
U.S.	92,932	1,380
World	566,269	25,423



COVID-19 cases positive counties: 103

Hospitalized: 566

Situation Report # 012

Hot Topic

Working Together

GEMA/HS along with our state partners,
Department of Natural Resources (DNR), Georgia
Forestry Commission, Technical College System
of Georgia, Georgia National Guard, and many
others, are working together to collect and
distribute much needed medical resources to
combat COVID-19.

Trucks loaded with critical items are dispatched to medical facilities to ensure medical providers have what they need in our fight against COVID-19.

Fatality Statistics

Median age: 68

Age Range: **31-95 years**Sex: Male **31** Female: **31**

Cases with pre-existing condition: 44

(19 unknown)

Reference

www.dph.georgia.gov www.gema.ga.gov www.cdc.gov www.coronavirus.gov www.gadoe.org

COVID-19 Hotline

^{*}Based on patient county of residence when known



Published: March 28, 2020 4:08 pm

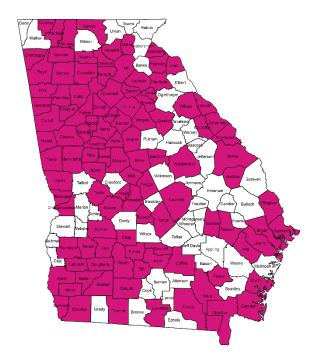
Mo	Most Impacted Counties			
Counties	Cases	*Change	Fatalities	
Fulton	373	+66	12	
DeKalb	240	+59	2	
Dougherty	205	+12	13	
Cobb	181	+37	8	
Gwinnett	129	+27	1	
Bartow	116	+18	1	
Carroll	64	+9		
Clayton	57	+11	1	
Cherokee	52	+6	1	
Henry	50	+10	1	
Lee	37	+2	5	
Clarke	35	+3	2	
Douglas	35	+8	1	
Hall	31	+7		
Floyd	27	+7	1	
Fayette	25	+6	2	
Forsyth	21	+2	1	
Lowndes	20	+4	1	
Coweta	19	0	2	
Paulding	19	+7		
Rockdale	17	+1	1	
Chatham	15	+5		
Early	15	+5	1	
Newton	15	0		
Unknown	230	+13	2	

^{*} Change within the past 24 hours

Number in red indicates increase in cases

Changes in RED

<u>Cumulative Cases</u>		
	Positives	Fatalities
Georgia	2,366	69
U.S.	116,505	1,925
World	652,079	30,313



COVID-19 cases positive counties: 103

Hospitalized: 617

*Based on patient county of residence when known

Situation Report # 013

Hot Topic

Coronavirus Risk to Pets

CDC has not received any reports of pets or other animals becoming sick with COVID-19. Currently, in the United States, there is no evidence to suggest that any animals, including pets, livestock, or wildlife, might be a source of COVID-19 infection. However, because all animals can carry germs that may make people sick, it's always a good idea to practice healthy habits around pets and other animals.

- Wash your hands after handling animals, their food, waste, or supplies.
- Practice good pet hygiene and clean up after your pets properly.
- Take pets to the veterinarian regularly and ask if you have questions about your pet's health.

For more information, visit CDC's Healthy Pets, Healthy People website.

Fatality Statistics

Median age: 68

Age Range: 31-95 years Sex: Male 35 Female: 32

Reference

www.dph.georgia.gov www.gema.ga.gov www.cdc.gov

www.coronavirus.gov

www.gadoe.org

COVID-19 Hotline



Published: March 29, 2020 2:12 pm

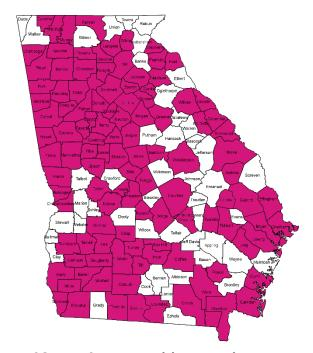
Me	Most Impacted Counties				
Counties	Counties Cases *Change Fatalities				
Fulton	407	34	12		
DeKalb	272	32	3		
Dougherty	239	34	17		
Cobb	222	41	9		
Gwinnett	143	14	1		
Bartow	119	3	1		
Carroll	64	0	0		
Clayton	59	2	1		
Cherokee	56	4	1		
Henry	55	5	1		
Lee	43	6	6		
Douglas	37	2	1		
Clarke	35	0	2		
Hall	32	1			
Floyd	27	0	2		
Fayette	26	1	3		
Forsyth	25	4	1		
Paulding	23	4			
Coweta	22	3	2		
Lowndes	20	0	1		
Rockdale	18	1	1		
Newton	17	2			
Early	16	1	1		
Chatham	15	0			
Unknown	262	32	2		

^{*} Change within the past 24 hours

Number in red indicates increase in cases

Changes in RED

<u>Cumulative Cases</u>			
Positives Fatalities			
Georgia	2,651	80	
U.S.	132,637	2,197	
World	704,095	32,137	



COVID-19 cases positive counties: 114

Hospitalized: 666

Situation Report # 014

Hot Topic

How to protect pets if you are sick

If you are sick with COVID-19 (either suspected or confirmed), you should restrict contact with pets and other animals, just like you would around other people. Although there have not been reports of pets or other animals becoming sick with COVID-19, it is still recommended that people sick with COVID-19 limit contact with animals until more information is known about the virus. When possible, have another member of your household care for your animals while you are sick. Avoid contact with your pet including, petting, snuggling, being kissed or licked, and sharing food. If you must care for your pet or be around animals while you are sick, wash your hands before and after you interact with them.

Fatality Statistics

Median age: 68

Age Range: **29-95 years**Sex: Male **43** Female: **36**

<u>Reference</u>

www.dph.georgia.gov www.gema.ga.gov www.cdc.gov

www.coronavirus.gov

www.gadoe.org

COVID-19 Hotline

(844) 442-2681

COVID2019 SITREP-V4

^{*}Based on patient county of residence when known



Published: March 30, 2020 4:50 pm

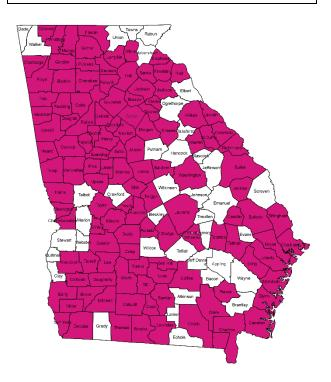
Me	Most Impacted Counties			
Counties	Cases	*Change	Fatalities	
Fulton	463	56	14	
DeKalb	281	9	3	
Dougherty	267	28	17	
Cobb	245	23	9	
Gwinnett	158	15	1	
Bartow	121	2	1	
Carroll	81	17	0	
Cherokee	61	5	1	
Clayton	61	2	1	
Henry	58	3	1	
Lee	44	1	6	
Clarke	41	6	5	
Douglas	39	2	1	
Hall	34	2		
Forsyth	33	8	1	
Fayette	32	5	3	
Coweta	28	6	2	
Floyd	28	1	2	
Paulding	24	1		
Lowndes	20	0	1	
Tift	19	6		
Newton	18	1		
Rockdale	18	0	1	
Chatham	16	1		
Unknown	175		0	

^{*} Change within the past 24 hours

Number in red indicates increase in cases

Changes in RED

Cumulative Cases Positives Fatalities Georgia 2,809 87 U.S. 153,246 2,828 World 766,336 36,873



COVID-19 cases positive counties: 121

Hospitalized: 707

Situation Report # 015

Hot Topic

Emotional Health

The outbreak of coronavirus disease 2019 (COVID-19) may be stressful for people. Fear and anxiety about a disease can be overwhelming and cause strong emotions in adults and children. Coping with stress will make you, the people you care about, and your community stronger.

Everyone reacts differently to stressful situations. How you respond to the outbreak can depend on your background, the things that make you different from other people, and the community you live in.

Learn more about taking care of your emotional health here:

https://emergency.cdc.gov/coping/selfcare.asp

Fatality Statistics

Median age: 68

Age Range: **29-95 years**Sex: Male **48** Female: **38**

Reference

www.dph.georgia.gov www.gema.ga.gov www.cdc.gov www.coronavirus.gov

www.coronavirus.gov

www.gadoe.org

COVID-19 Hotline

(844) 442-2681

COVID2019 SITREP-V4

^{*}Based on patient county of residence when known



Published: March 31, 2020 3:50 pm

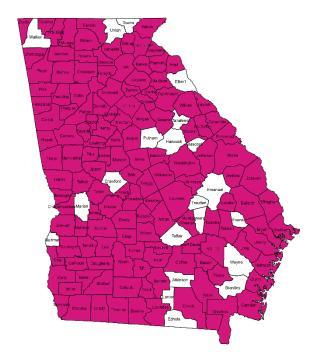
Me	Most Impacted Counties			
Counties	Cases	*Change	Fatalities	
Fulton	547	+84	17	
Dougherty	455	+188	18	
DeKalb	325	+44	3	
Cobb	272	+27	11	
Gwinnett	233	+75	2	
Bartow	129	+8	2	
Carroll	122	+41	1	
Clayton	96	+35	3	
Lee	85	+41	6	
Henry	76	+18	2	
Cherokee	74	+13	2	
Hall	65	+31	0	
Clarke	50	+9	5	
Douglas	48	+9	1	
Fayette	44	+12	4	
Forsyth	43	+10	1	
Coweta	40	+12	2	
Richmond	40	+23	0	
Terrell	39	+19	2	
Rockdale	34	+16	2	
Floyd	33	+5	2	
Sumter	32	+15	2	
Mitchell	31	+15	1	
Newton	29	+7	0	
Unknown	159		0	

^{*} Change within the past 24 hours

Number in red indicates increase in cases

Changes in RED

Cumulative Cases			
Positives Fatalities			
Georgia	3,817	108	
U.S. 177,452 3,440			
World 838,061 41,261			



COVID-19 cases positive counties: 139

Hospitalized: 818

Situation Report # 016

Hot Topic

Caring for Someone at Home with COVID-19

Most people who get sick with COVID-19 will have only mild illness and should recover at home. Care at home can help stop the spread of COVID-19. If you are caring for someone at home, monitor for emergency signs, prevent the spread of germs, treat symptoms, and carefully consider when to end home isolation.

If you develop emergency warning signs, get medical attention immediately. Emergency warning signs include*:

- Trouble breathing
- Persistent pain or pressure in the chest
- New confusion or inability to arouse
- Bluish lips or face

Fatality Statistics

Median age: 69

Age Range: **29-95 years**Sex: Male **60** Female: **48**

<u>Reference</u>

www.dph.georgia.gov www.gema.ga.gov www.cdc.gov www.coronavirus.gov www.gadoe.org

COVID-19 Hotline

^{*}Based on patient county of residence when known

^{*}This list is not all inclusive. Please consult your medical provider for any other symptoms that are severe or concerning.



Published: April 1, 2020 1:45 pm

Me	Most Impacted Counties			
Counties	Cases	*Change	Fatalities	
Fulton	624	+77	19	
Dougherty	480	+25	27	
DeKalb	365	+40	4	
Cobb	293	+21	15	
Gwinnett	250	+17	4	
Bartow	144	+15	4	
Carroll	131	+9	1	
Clayton	122	+26	3	
Lee	94	+9	7	
Henry	90	+14	2	
Cherokee	83	+9	4	
Hall	69	+4	0	
Floyd	60	+27	2	
Douglas	55	+7	2	
Clarke	51	+1	5	
Fayette	48	+4	4	
Forsyth	48	+5	1	
Terrell	46	+7	2	
Rockdale	45	+11	2	
Coweta	42	+2	2	
Richmond	41	+1	0	
Mitchell	38	+7	1	
Sumter	37	+5	2	
Chatham	36	+11	2	
Unknown	516	+357	0	

^{*} Change within the past 24 hours

Number in red indicates increase in cases

Changes in RED

<u>Cumulative Cases</u>		
Positives Fatalities		
Georgia	4,638	139
U.S. 199,092 4,127		
World 905,279 45,371		



COVID-19 cases positive counties: 139

Hospitalized: 952

Situation Report # 017

Hot Topic

CDC's COVID-19 Apple App

Apple Inc., in partnership with the White House Coronavirus Task Force and the U.S. Department of Health and Human Services, including the Centers for Disease Control and Prevention (CDC), released an app and website that guides Americans through a series of questions about their health and exposure, to determine if they should seek care for COVID-19 symptoms.

The tool provides CDC recommendations on next steps including guidance on social distancing and self-isolating, how to closely monitor symptoms, recommendations on testing, and when to contact a medical provider.

Users can download the free app from Apple's App Store or access the tool online at **www.apple.com/covid19**. Everyone has a role to play as we work together to stop the spread of COVID-19.

Fatality Statistics

Median age: 71

Age Range: **29-95 years**Sex: Male **76** Female: **57**

Reference

www.dph.georgia.gov www.gema.ga.gov www.cdc.gov www.coronavirus.gov www.gadoe.org

COVID-19 Hotline

^{*}Based on patient county of residence when known



Published: April 2, 2020 3:30 pm

Most Impacted Counties					
Counties	Counties Cases *Change Fatalities				
Fulton	712	+88	22		
Dougherty	507	+27	29		
DeKalb	396	+31	6		
Cobb	329	+36	17		
Gwinnett	282	+32	6		
Clayton	148	+26	5		
Bartow	147	+3	4		
Carroll	133	+2	2		
Henry	108	+18	2		
Lee	100	+6	7		
Cherokee	92	+9	4		
Hall	72	+3	0		
Floyd	71	+11	2		
Douglas	60	+5	3		
Clarke	54	+3	7		
Rockdale	54	+9	2		
Fayette	52	+4	4		
Forsyth	51	+3	1		
Houston	47	+12	5		
Terrell	46	0	2		
Sumter	45	+8	3		
Chatham	44	+8	2		
Coweta	44	+2	2		
Early	41	+7	1		
Unknown	778	+262	1		

^{*} Change within the past 24 hours

Number in red indicates increase in cases

Changes in RED

<u>Cumulative Cases</u>			
Positives Fatalities			
Georgia	5,348	163	
U.S. 234,462 5,607			
World 998,047 51,335			



COVID-19 cases positive counties: 142

Hospitalized: 1,056

*Based on patient county of residence when known

Situation Report # 018

Hot Topic

Domestic Violence resources during COVID-19

People who are surviving violence in their relationships and families may be experiencing increased isolation and danger caused by social distancing measures during the Coronavirus pandemic. Survivors often have specific needs around safety, health and confidentiality. Remember that you are not alone and support remains available to you.

- The National Domestic Violence Hotline is 24/7, confidential and free: 1-800-799-7233 and through chat.
- The National Sexual Assault Hotline is 24/7, confidential and free: 800.656.HOPE (4673) and through chat.

Fatality Statistics

Median age: 73

Age Range: **29-96 years** Sex: Male **94** Female: **67**

Reference

www.dph.georgia.gov www.gema.ga.gov www.cdc.gov

www.coronavirus.gov www.gadoe.org

COVID-19 Hotline



Published: April 3, 2020 3:05 pm

Most Impacted Counties			
Counties	Cases	*Change	Fatalities
Fulton	882	+170	23
Dougherty	560	+53	30
DeKalb	448	+52	8
Cobb	381	+52	18
Gwinnett	329	+47	8
Clayton	195	+47	6
Bartow	154	+7	3
Carroll	143	+10	2
Henry	125	+17	3
Lee	115	+15	8
Cherokee	104	+12	5
Hall	79	+7	0
Floyd	77	+6	2
Douglas	71	+11	4
Rockdale	63	+9	2
Forsyth	60	+9	1
Sumter	59	+14	3
Chatham	58	+14	3
Fayette	58	+6	4
Clarke	57	+3	8
Coweta	53	+9	2
Houston	53	+6	5
Richmond	50	+9	1
Terrell	50	+4	2
Unknown	507		4

^{*} Change within the past 24 hours

Number in red indicates increase in cases

Changes in RED

Cumulative Cases			
Positives Fatalities			
Georgia 5,831 184			
U.S. 261,438 6,699			
World 1,076,017 58,004			



COVID-19 cases positive counties: 147

Hospitalized: 1,158

*Based on patient county of residence when known

Situation Report # 019

Hot Topic

Executive Order and Essential Businesses

Do I need a letter to prove that I can keep working?

You do not need a letter from your company or the government to prove that you fall into one of the exceptions for Essential Services, Necessary Travel, Critical Infrastructure, or Minimum Basic Operations businesses.

If you have questions about Critical Infrastructure, please contact the Department of Economic Development. You can email **covidcomments@georgia.org** for assistance or visit **georgia.org** for more information.

Fatality Statistics

Median age: 75

Age Range: 29-98 years

Sex: Male 111 Female: 72

Reference

www.dph.georgia.gov www.gema.ga.gov

www.cdc.gov

www.coronavirus.gov

www.gadoe.org

COVID-19 Hotline



Published: April 4, 2020 2:30 pm

Most Impacted Counties			
Counties	Cases	*Change	Fatalities
Fulton	941	+59	26
Dougherty	636	+76	30
DeKalb	500	+52	8
Cobb	428	+47	20
Gwinnett	364	+35	8
Clayton	224	+29	9
Bartow	160	+6	7
Henry	150	+25	3
Carroll	149	+6	2
Lee	128	+13	8
Cherokee	114	+10	5
Hall	84	+5	0
Douglas	80	+9	4
Sumter	80	+21	4
Floyd	79	+2	3
Rockdale	70	+7	2
Chatham	64	+6	3
Forsyth	63	+3	1
Early	62	+14	1
Fayette	62	+4	4
Clarke	60	+3	8
Coweta	58	+5	2
Houston	58	+5	5
Mitchell	52	+9	1
Unknown	245		4

^{*} Change within the past 24 hours

Number in red indicates increase in cases

Changes in RED

<u>Cumulative Cases</u>			
Positives Fatalities			
Georgia 6,160 201			
U.S. 290,606 8,098			
World	1,159,515	62,376	



COVID-19 cases positive counties: 147

Hospitalized: 1,239

*Based on patient county of residence when known

Situation Report # 020

Hot Topic

Shelter In Place Issues?

To report observations or complaints related to the Shelter In Place Order, contact **Your Local Sheriff's Department**.

Department of Public Safety Communications Centers:

- Troop A Cartersville 770-387-3702
- Troop B Gainesville 770-535-6922
- Troop C Atlanta 404-624-6077
- Troop D Newnan 770-254-7201
- Troop E Grovetown 706-210-2050
- Troop F Statesboro 912-688-6999
- Troop G Americus 229-931-7000
- Troop H Tifton 229-386-3333
- Troop I Brunswick 912-262-2380

Department of Natural Resources

800-241-4113

Fatality Statistics

Median age: 73

Age Range: 29-98 years
Sex: Male 121 Female: 79

Reference

www.dph.georgia.gov www.gema.ga.gov www.cdc.gov

www.coronavirus.gov www.gadoe.org

COVID-19 Hotline



Published: April 5, 2020 2:45 pm

Most Impacted Counties					
Counties	Counties Cases *Change Fatalities				
Fulton	962	21	27		
Dougherty	686	50	30		
DeKalb	543	43	9		
Cobb	456	28	23		
Gwinnett	408	44	7		
Clayton	238	14	9		
Henry	167	17	3		
Bartow	160	0	7		
Carroll	158	9	2		
Lee	136	8	8		
Cherokee	122	8	5		
Hall	117	33	0		
Douglas	86	6	5		
Chatham	83	19	3		
Sumter	83	3	4		
Floyd	81	2	3		
Rockdale	76	6	2		
Forsyth	72	9	1		
Coweta	67	9	2		
Fayette	67	5	4		
Early	64	2	1		
Clarke	62	2	8		
Houston	62	4	6		
Terrell	58	6	2		
Unknown	278		5		

^{*} Change within the past 24 hours

Number in red indicates increase in cases

Changes in RED

Cumulative Cases		
Positives Fatalities		
Georgia	6,647	211
U.S.	321,762	9,132
World	1,249,107	67,260



COVID-19 cases positive counties: 147

Hospitalized: 1,283

*Based on patient county of residence when known

Situation Report # 021

Hot Topic

Price Gouging

On March 14, Governor Kemp issued an Executive Order and declared a Public Health State of Emergency in the State of Georgia. He further ordered that during preparation, response and recovery activities for this Public Health Emergency, price gouging of goods and services necessary to support Public Health would be detrimental to the social and economic welfare of the citizens of this State. Accordingly, he enacted price gouging controls for the State of Georgia.

For more information, visit
http://consumer.ga.gov/form/price-gouging-form?fbclid=lwAR2jdtKj2p0blasI2OPQd-FI5VLQjQYNBFnRjI-WlcRruEsJshqbKOeTQE

Fatality Statistics

Median age: 73

Age Range: **29-98 years** Sex: Male **127** Female: **82**

Reference

www.dph.georgia.gov www.gema.ga.gov www.cdc.gov www.coronavirus.gov www.gadoe.org

COVID-19 Hotline



Published: April 6, 2020 2:15 pm

Most Impacted Counties					
Counties	Counties Cases *Change Fatalities				
Fulton	1027	65	28		
Dougherty	716	30	31		
DeKalb	579	36	10		
Cobb	515	59	25		
Gwinnett	443	35	10		
Clayton	244	6	9		
Bartow	179	19	7		
Henry	178	11	3		
Carroll	163	5	2		
Lee	147	11	9		
Cherokee	133	11	5		
Hall	131	14	0		
Chatham	104	21	3		
Douglas	102	16	5		
Sumter	87	4	4		
Floyd	84	3	3		
Forsyth	80	8	1		
Rockdale	80	4	2		
Coweta	76	9	2		
Early	76	12	1		
Fayette	74	7	4		
Clarke	69	7	8		
Terrell	65	7	3		
Houston	64	2	6		
Unknown	320		5		

^{*} Change within the past 24 hours

Number in red indicates increase in cases

Changes in RED

<u>Cumulative Cases</u>			
Positives Fatalities			
Georgia	7,314	229	
U.S.	347,003	9,683	
World 1,292,564 70,798			



COVID-19 cases positive counties: 152

Hospitalized: 1,332

*Based on patient county of residence when known

Situation Report # 022

Hot Topic

New guidance clarifies eligibility of faithbased organizations participating in the Paycheck Protection Program and Economic Injury Disaster Loan program.

The Small Business Administration issued guidance clarifying that all faith-based organizations impacted by Coronavirus are eligible to participate in the Paycheck Protection Program and the Economic Injury Disaster Loan program, without restrictions based on their religious identity or activities, to the extent they meet the eligibility criteria outlined in the CARES Act that was passed by Congress, signed into law by President Trump. For more information, visit https://www.sba.gov/about-sba/sba-newsroom/press-releases-media-advisories/sba-clarifies-eligibility-faith-based-organizations-participate-paycheck-protection-and-economic.

Fatality Statistics

Median age: 73

Age Range: **29-98 years** Sex: Male **140** Female: **88**

Reference

www.dph.georgia.gov www.gema.ga.gov www.cdc.gov www.coronavirus.gov www.gadoe.org

COVID-19 Hotline



Published: April 7, 2020 1:05 pm

Mo	Most Impacted Counties			
Counties	Cases	*Change	Fatalities	
Fulton	1,124	+97	36	
Dougherty	939	+223	52	
DeKalb	645	+66	11	
Cobb	550	+35	29	
Gwinnett	525	+82	10	
Clayton	266	+22	10	
Hall	196	+65	0	
Lee	195	+48	15	
Henry	194	+16	3	
Bartow	187	+8	11	
Carroll	177	+14	4	
Sumter	147	+60	6	
Cherokee	144	+11	5	
Chatham	117	+13	4	
Douglas	111	+9	5	
Forsyth	94	+14	1	
Early	92	+16	5	
Mitchell	90	+31	10	
Floyd	89	+5	3	
Terrell	87	+22	9	
Rockdale	85	+5	2	
Randolph	81	+55	4	
Coweta	79	+3	2	
Fayette	79	+5	4	
Unknown	489		7	

^{*} Change within the past 24 hours

Number in red indicates increase in cases

Changes in RED

<u>Cumulative Cases</u>			
Positives Fatalities			
Georgia	8,818	329	
U.S.	378,289	11,830	
World 1,381,014 78,269			



COVID-19 cases positive counties: 155

Hospitalized: 1,774

Situation Report # 023

Hot Topic

Georgia COVID-19 Emotional Support Line

The Georgia COVID-19 Emotional Support Line provides **24/7** free and confidential assistance to callers needing emotional support or resource information, as a result of the COVID-19 pandemic.

The Emotional Support Line is staffed by volunteers, including mental health professionals and others who have received training in crisis counseling.

Call **866.399.8938** for additional information.

Fatality Statistics

Median age: 73

Age Range: **29-100 years**Sex: Male **195** Female: **134**

Reference

www.dph.georgia.gov www.gema.ga.gov www.cdc.gov www.coronavirus.gov www.gadoe.org

COVID-19 Hotline

^{*}Based on patient county of residence when known



Published: April 8, 2020 1:15 pm

Me	Most Impacted Counties			
Counties	Cases	*Change	Fatalities	
Fulton	1240	116	41	
Dougherty	986	47	61	
DeKalb	706	61	11	
Cobb	588	38	29	
Gwinnett	565	40	15	
Clayton	293	27	11	
Hall	228	32	0	
Henry	215	21	3	
Lee	208	13	15	
Bartow	192	5	12	
Carroll	183	6	4	
Sumter	168	21	5	
Cherokee	151	7	6	
Chatham	125	8	4	
Douglas	122	11	5	
Mitchell	108	18	11	
Forsyth	99	5	2	
Early	98	6	5	
Floyd	93	4	3	
Terrell	93	6	9	
Houston	92	13	7	
Rockdale	86	1	2	
Fayette	85	6	4	
Randolph	82	1	3	
Unknown	857		6	

^{*} Change within the past 24 hours

Number in red indicates increase in cases

Changes in RED

<u>Cumulative Cases</u>			
Positives Fatalities			
Georgia 9,901 362			
U.S. 401,166 12,936			
World 1,452,378 83,615			



COVID-19 cases positive counties: 155

Hospitalized: 1,993

*Based on patient county of residence when known

Situation Report # 024

Hot Topic

Georgia Leaders Plan to Extend Public Health State of Emergency

Today, Governor Brian Kemp, Lieutenant Governor Geoff Duncan, and House Speaker David Ralston announced plans to extend Georgia's public health state of emergency through **May 13, 2020** in order to mitigate the spread of COVID-19.

Extending the public health state of emergency through May 13, 2020 will allow for the continual deployment of resources to communities in need, lend support to frontline medical providers, and prepare for potential patient surge in healthcare facilities.

Fatality Statistics

Median age: 74

Age Range: **29-100 years**Sex: Male **215** Female: **145**

Reference

www.dph.georgia.gov www.gema.ga.gov www.cdc.gov www.coronavirus.gov www.gadoe.org

COVID-19 Hotline



Published: April 9, 2020 12:50 pm

Mo	Most Impacted Counties			
Counties	Cases	*Change	Fatalities	
Fulton	1,276	+36	45	
Dougherty	1,020	+34	62	
DeKalb	742	+36	12	
Cobb	629	+41	29	
Gwinnett	603	+38	17	
Clayton	297	+4	11	
Hall	238	+10	0	
Henry	225	+10	3	
Lee	212	+4	14	
Bartow	196	+4	12	
Sumter	190	+22	5	
Carroll	183	+0	4	
Cherokee	159	+8	6	
Chatham	131	+6	4	
Douglas	127	+5	5	
Mitchell	116	+8	14	
Early	105	+7	5	
Forsyth	104	+5	2	
Houston	103	+11	7	
Floyd	99	+6	4	
Muscogee	98	+41	2	
Terrell	96	+3	9	
Randolph	91	+9	4	
Fayette	89	+4	3	
Unknown	1,020		8	

^{*} Change within the past 24 hours

Number in red indicates increase in cases

Changes in RED

<u>Cumulative Cases</u>				
Positives Fatalities				
Georgia	orgia 10,566 379			
U.S. 432,596 14,831				
World 1,506,936 90,057				



COVID-19 cases positive counties: 155

Hospitalized: 2,159

*Based on patient county of residence when known

Situation Report # 025

Hot Topic

Statewide Shelter in Place Extended

On April 8, 2020 at his press briefing, as well as the updated Public Health Executive Order, Governor Brian P. Kemp announced the extension of his Executive Order to Ensure a Safe & Healthy Georgia, also known as the **Statewide Shelter In Place**, through April 30, 2020.

All visitors and residents of the State of Georgia, except for those providing essential services, are required to shelter in place in their homes or places of residence and take every possible precaution to limit social interaction.

Fatality Statistics

Median age: 74

Age Range: **29-100 years**Sex: Male **226** Female: **153**

Reference

www.dph.georgia.gov www.gema.ga.gov www.cdc.gov www.coronavirus.gov www.gadoe.org

COVID-19 Hotline



Published: April 10, 2020 1:00 pm

Most Impacted Counties			
Counties	Cases	*Change	Fatalities
Fulton	1,364	+88	48
Dougherty	1,062	+42	67
DeKalb	795	+53	13
Cobb	662	+33	33
Gwinnett	646	+43	17
Clayton	310	+13	11
Hall	250	+12	0
Henry	242	+17	3
Lee	222	+10	15
Sumter	211	+21	9
Bartow	207	+11	15
Carroll	197	+14	5
Cherokee	170	+11	7
Douglas	142	+15	5
Chatham	136	+5	5
Mitchell	131	+15	13
Muscogee	127	+29	3
Forsyth	113	+9	2
Houston	111	+8	7
Early	105	0	5
Terrell	100	+4	10
Floyd	99	0	5
Randolph	98	+7	5
Richmond	95	+11	4
Unknown	1,246		5

^{*} Change within the past 24 hours

Number in red indicates increase in cases

Changes in RED

Cumulative Cases				
	Positives	Fatalities		
Georgia	Georgia 11,483 416			
U.S.	473,093	17,836		
World 1,631,310 98,401				



COVID-19 cases positive counties: 155

Hospitalized: 2,351

*Based on patient county of residence when known

Situation Report # 026

Hot Topic

Severe Weather Sheltering During the Current Pandemic

Severe weather is expected across Georgia over the weekend. The American Meteorological Society released guidance regarding sheltering during the COVID-19 pandemic since public tornado shelter options will be limited or non-existent.

You can find more information at the link below.

https://www.ametsoc.org/index.cfm/ams/abo ut-ams/ams-statements/statements-of-theams-in-force/tornado-sheltering-guidelinesduring-the-covid-19-pandemic/

Fatality Statistics

Median age: 74

Age Range: 27-100 years Sex: Male 248 Female: 168

Reference

www.dph.georgia.gov www.gema.ga.gov www.cdc.gov www.coronavirus.gov www.gadoe.org

COVID-19 Hotline



Published: April 11, 2020 1:20 pm

Most Impacted Counties			
Counties	Cases	*Change	Fatalities
Fulton	1,422	+58	50
Dougherty	1,076	+14	69
DeKalb	835	+40	13
Cobb	696	+34	33
Gwinnett	675	+29	18
Clayton	331	+21	11
Hall	275	+25	0
Henry	249	+7	3
Lee	234	+12	15
Sumter	222	+11	9
Bartow	209	+2	15
Carroll	201	+4	5
Cherokee	182	+12	7
Douglas	147	+5	5
Muscogee	144	+17	4
Chatham	142	+6	5
Richmond	138	+43	3
Mitchell	135	+4	13
Forsyth	121	+8	4
Houston	113	+2	7
Early	106	+1	6
Floyd	105	+6	5
Terrell	104	+4	10
Randolph	103	+5	5
Unknown	1,397		4

^{*} Change within the past 24 hours

Number in red indicates increase in cases

Changes in RED

Cumulative Cases			
Positives Fatalities			
Georgia 12,159 428			
U.S. 503,594 18,860			
World 1,724,736 104,938			



COVID-19 cases positive counties: 155

Hospitalized: 2,479

*Based on patient county of residence when known

Situation Report # 027

Hot Topic

Weighing Your Risk

With severe weather, you need to weigh the risks of the storms versus your risk of exposure. If you cannot take refuge in your home, discuss sheltering with neighbors, friends, or family. Hotels can also be an option.

If you need to shelter with family or neighbors, do your best to maintain distance and follow CDC guidance.

If your community has shelters, verify now which will be open and operating during the pandemic. https://www.cdc.gov/coronavirus/2019-ncov/prevent-getting-sick/prevention.html

Fatality Statistics

Median age: 74

Age Range: 22-100 years
Sex: Male 253 Female: 175

Reference

www.dph.georgia.gov www.gema.ga.gov www.cdc.gov www.coronavirus.gov www.gadoe.org

COVID-19 Hotline



Published: April 12, 2020 1:25 pm

Mo	Most Impacted Counties			
Counties	Cases	*Change	Fatalities	
Fulton	1,467	45	50	
Dougherty	1,154	78	72	
DeKalb	869	34	14	
Cobb	714	18	32	
Gwinnett	690	15	19	
Clayton	362	31	11	
Hall	279	4	0	
Henry	260	11	3	
Lee	239	5	15	
Sumter	227	5	9	
Bartow	212	3	15	
Carroll	204	3	5	
Cherokee	186	4	7	
Douglas	153	6	5	
Chatham	147	5	5	
Muscogee	146	2	4	
Richmond	140	2	3	
Mitchell	136	1	13	
Forsyth	130	9	5	
Early	121	15	6	
Houston	115	2	7	
Floyd	108	3	5	
Terrell	107	3	10	
Randolph	105	2	5	
Unknown	773		0	

^{*} Change within the past 24 hours

Number in red indicates increase in cases

Changes in RED

<u>Cumulative Cases</u>			
Positives Fatalities			
Georgia 12,452 433			
U.S. 530,830 20,614			
World	1,793,224	110,052	



COVID-19 cases positive counties: 157

Hospitalized: 2,505

Situation Report # 028

Hot Topic

Tornado Sheltering Guidelines during the COVID-19 Pandemic

Don't let the virus prevent you from seeking refuge from a tornado. If a public tornado shelter is your best available refuge from severe weather, take steps to ensure you follow CDC guidelines for physical distancing and disease prevention. If you cannot take refuge in your home, shelter with neighbors, friends or family. If your community has shelters, reach out to your local EMA to verify which will be open and operating during the pandemic. For more information, visit http://tiny.cc/qlnwmz

Fatality Statistics

Median age: 74

Age Range: 22-100 years
Sex: Male 255 Female: 178

Reference

www.dph.georgia.gov www.gema.ga.gov www.cdc.gov www.coronavirus.gov www.gadoe.org

COVID-19 Hotline

^{*}Based on patient county of residence when known



Published: April 13, 2020 1:20 pm

Me	Most Impacted Counties			
Counties	Cases	*Change	Fatalities	
Fulton	1,598	131	52	
Dougherty	1,217	63	77	
DeKalb	980	111	14	
Cobb	782	68	35	
Gwinnett	739	49	22	
Clayton	391	29	12	
Hall	292	13	0	
Henry	280	20	4	
Lee	253	14	15	
Sumter	245	18	9	
Bartow	216	4	16	
Carroll	214	10	5	
Cherokee	198	12	7	
Douglas	167	14	5	
Muscogee	161	15	4	
Chatham	152	5	5	
Mitchell	147	11	15	
Richmond	147	7	4	
Forsyth	138	8	5	
Houston	129	14	8	
Early	126	5	6	
Coweta	119	15	2	
Randolph	117	12	6	
Terrell	114	7	10	
Unknown	663		0	

^{*} Change within the past 24 hours

Number in red indicates increase in cases

Changes in RED

<u>Cumulative Cases</u>			
Positives Fatalities			
Georgia	13,315	464	
U.S.	558,526	22,146	
World	1,870,076	116,052	



COVID-19 cases positive counties: 157

Hospitalized: 2,589

*Based on patient county of residence when known

Situation Report # 029

Hot Topic

Sign-up for DPH COVID-19 Alerts

Given the recent COVID-19 pandemic the Georgia Department of Public Health is partnering with Georgia Poison Center and PunchAlert to provide you with the latest alerts, information and recommendations from local governmental officials. PunchAlert is free and allows you to receive instant updates for COVID-19.

Text one of the following phrases to 77297:

- COVIDGAGEN for General Public Messages (English)
- COVIDGAESP for General Public Messages (Spanish)

Fatality Statistics

Median age: 74

Age Range: 22-100 years Sex: Male 268 Female: 193

<u>Reference</u>

www.dph.georgia.gov www.gema.ga.gov www.cdc.gov www.coronavirus.gov www.gadoe.org

COVID-19 Hotline



Published: April 14, 2020 12:55 pm

Most Impacted Counties					
Counties	Cases	*Change	Fatalities		
Fulton	1,774	+176	57		
Dougherty	1,286	+69	78		
Dekalb	1,067	+87	15		
Cobb	874	+92	39		
Gwinnett	794	+55	26		
Clayton	427	+36	12		
Hall	339	+47	0		
Henry	302	+22	4		
Sumter	265	+20	11		
Lee	257	+4	15		
Carroll	230	+16	6		
Bartow	224	+8	17		
Cherokee	211	+13	7		
Douglas	184	+17	5		
Muscogee	172	+11	4		
Chatham	156	+4	5		
Richmond	156	+9	7		
Mitchell	151	+4	15		
Forsyth	148	+10	5		
Houston	136	+7	9		
Early	132	+6	6		
Terrell	129	+15	11		
Coweta	126	+7	2		
Randolph	126	+9	6		
Unknown	442		0		

^{*} Change within the past 24 hours

Number in red indicates increase in cases

Changes in RED

Cumulative Cases				
Positives Fatalities				
Georgia	14,223	501		
U.S.	584,073			
World	1,945,055	121,897		

Medical Facility Essential Elements

ER Bed 3,429 Capacity	ER Beds 837 In Use	ER Bed 2,592 Availability
Critical Care 2,898 Capacity	Critical Care 2,044 In Use	Critical Care 854 Availability
General Inpatient 14,242 Bed Capacity	General Inpatient 8,670 Beds In Use	General Inpatient 5,575 Bed Availability
Adult Ventilators 2,780 Capacity	Adult Ventilators 1,077 In Use	Adult Ventilators 1,703 Availability

COVID-19 cases positive counties: 157

Hospitalized: 2,769

Situation Report # 030

Hot Topic

Social Distancing During Storm Recovery

Georgia is known for its community spirit, and neighbors helping neighbors during disasters. As we recover from this weekend's severe storms, it's still important to practice social distancing.

If you're lending a hand to a neighbor, be aware of the number of people on the property and maintain at least six feet between people whenever possible. Wear a mask and be sure to wash your hands!

Fatality Statistics

Median age: 74

Age Range: **22-100 years**Sex: Male **286** Female: **215**

Reference

www.dph.georgia.gov www.gema.ga.gov www.cdc.gov www.coronavirus.gov www.gadoe.org

COVID-19 Hotline

^{*}Based on patient county of residence when known



Published: April 15, 2020 1:25 pm

Most Impacted Counties					
Counties	Cases	*Change	Fatalities		
Fulton	1844	+70	62		
Dougherty	1308	+22	83		
Dekalb	1191	+124	15		
Cobb	924	+50	43		
Gwinnett	852	+58	29		
Clayton	456	+29	13		
Hall	374	+35	1		
Henry	321	+19	5		
Sumter	273	+8	12		
Lee	264	+7	15		
Carroll	237	+7	6		
Bartow	235	+11	17		
Cherokee	225	+14	8		
Douglas	197	+13	6		
Muscogee	177	+5	4		
Mitchell	172	+21	20		
Richmond	168	+12	8		
Chatham	160	+4	5		
Forsyth	153	+5	5		
Houston	142	+6	9		
Early	141	+9	6		
Coweta	136	+10	3		
Terrell	135	+6	11		
Upson	135	+11	5		
Unknown	263		0		

^{*} Change within the past 24 hours

Number in red indicates increase in cases

Changes in RED

Cumulative Cases				
Positives Fatalities				
Georgia	14,987	552		
U.S.	610,774	26,119		
World	2,008,850	129,045		

Medical Facility Essential Elements

ER Bed 3,432 Capacity	ER Beds 804 In Use	ER Bed 2,628 Availability
Critical Care 2,950 Capacity	Critical Care 2,071 In Use	Critical Care 879 Availability
General Inpatient 14,409 Bed Capacity	General Inpatient 8,916 Beds In Use	General Inpatient 5,493 Bed Availability

COVID-19 cases positive counties: 157

Hospitalized: 2,922

Situation Report # 031

Hot Topic

DPH increases testing access

Effective immediately, all symptomatic individuals will be eligible for COVID-19 testing. Priority will be given to health care workers, first responders, law enforcement, long-term care facility residents and staff. Individuals can now be referred either by their health care provider or their local health department. Local health departments can be found on the DPH homepage at https://dph.georgia.gov/, under COVID-19 in Georgia.

Fatality Statistics

Median age: 73

Age Range: **22-100 years**Sex: Male **315** Female: **236**

Reference

www.dph.georgia.gov www.gema.ga.gov www.cdc.gov www.coronavirus.gov www.gadoe.org

COVID-19 Hotline

^{*}Based on patient county of residence when known



Published: April 16, 2020 1:25 pm

Most Impacted Counties					
Counties	Cases	*Change	Fatalities		
Fulton	1,929	+85	63		
Dougherty	1,338	+30	83		
Dekalb	1,247	+56	18		
Cobb	990	+66	47		
Gwinnett	896	+44	32		
Clayton	468	+12	13		
Hall	411	+37	5		
Henry	330	+9	5		
Sumter	277	+4	14		
Lee	265	+1	15		
Carroll	243	+6	7		
Cherokee	242	+17	8		
Bartow	237	+2	21		
Douglas	202	+5	6		
Muscogee	192	+15	4		
Richmond	189	+21	8		
Mitchell	183	+11	20		
Forsyth	162	+9	5		
Chatham	161	+1	5		
Houston	154	+12	9		
Early	146	+5	6		
Coweta	140	+4	3		
Upson	139	+4	5		
Terrell	137	+2	12		
Unknown	144		0		

^{*} Change within the past 24 hours

Number in red indicates increase in cases

Changes in RED

Cumulative Cases					
Positives Fatalities					
Georgia	15,669	587			
U.S.	640,291 31,5				
World	2,090,110	140,773			

Medical Facility Essential Elements

ER Bed 3,488 Capacity	ER Beds 799 In Use	ER Bed 2,689 Availability
Critical Care 2,985 Capacity	Critical Care 2,098 In Use	Critical Care 887 Availability
General Inpatient 14,255 Bed Capacity	General Inpatient 8,594 Beds In Use Previous: 8,783 Decrease: -189	General Inpatient 5,661 Bed Availability

COVID-19 cases positive counties: 157

Hospitalized: 3,108

Situation Report # 032

Hot Topic

Stress Awareness during COVID-19

The outbreak of COVID-19 has brought stress to many households. If you, or someone you care about, are feeling overwhelmed with emotions like sadness, depression, or anxiety, or feel like you want to harm yourself or others, then take action by doing the following:

- Call 911
- Disaster Distress Helpline call
 1-800-985-5990, or text TalkWithUs to
 66746

Fatality Statistics

Median age: 73

Age Range: 22-100 years
Sex: Male 335 Female: 252

Reference

www.dph.georgia.gov www.gema.ga.gov www.cdc.gov www.coronavirus.gov www.gadoe.org

COVID-19 Hotline

^{*}Based on patient county of residence when known



Published April 17, 2020 2:40 pm

Most Impacted Counties					
Counties	Cases	*Change	Fatalities		
Fulton	2,025	+96	73		
Dougherty	1,381	+43	91		
Dekalb	1,349	+102	23		
Cobb	1,072	+82	51		
Gwinnett	1,017	+121	36		
Hall	563	+152	6		
Clayton	491	+23	14		
Henry	344	+14	5		
Sumter	302	+25	14		
Lee	269	+4	15		
Cherokee	266	+24	8		
Carroll	260	+17	7		
Bartow	242	+5	22		
Richmond	238	+49	10		
Douglas	220	+18	6		
Muscogee	207	+15	4		
Mitchell	203	+20	22		
Bibb	188	+70	1		
Forsyth	184	+22	6		
Chatham	173	+12	5		
Houston	164	+10	10		
Early	163	+17	8		
Upson	162	+23	8		
Coweta	149	+9	3		
Unknown	255		0		

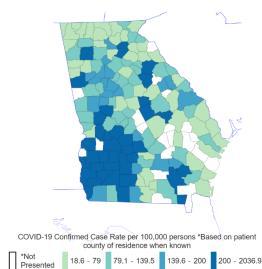
^{*} Change within the past 24 hours

Number in red indicates increase in cases

Changes in RED

<u>Cumulative Cases</u>			
	Positives	Fatalities	
Georgia	17,194	650	
U.S.	662,045	28,998	
World	2,204,511	149,378	

COVID-19 Confirmed Case Rate per 100,000 persons by County



Rate indicates the number of cases among Georgia residents per 100,000 population using 2019 Census data projections as the denominator. Rates for counties with fewer than 5 cases may not be accurate and are not presented in this report.

COVID-19 cases positive counties157

Hospitalized3,324

*Based on patient county of residence when known

Situation Report # 033

Hot Topic

DPH Testing Access

All symptomatic individuals will be eligible for COVID-19 testing. Priority will be given to health care workers, first responders, law enforcement, long-term care facility residents and staff.

Individuals can now be referred either by their health care provider or their local health department. Local health departments can be found on the DPH homepage athttps//dph.georgia.gov/, under COVID-19 in Georgia.

Fatality Statistics

Median age**75**Age Range**22-100 years**SexMale **362** Female **287**

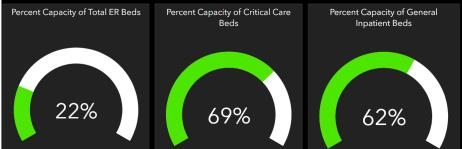
Reference

www.dph.georgia.gov www.gema.ga.gov www.cdc.gov www.coronavirus.gov www.gadoe.org

COVID-19 Hotline

RCH Regions

В M.



Medical Facility Essential Elements

	E	ER Beds Critical Care Beds General Inpati			Critical Care Beds		tient		
	Сар	Use	Avail	Сар	Use	Avail	Сар	Use	Avail
Region A	133	25	108	47	36	11	461	206	255
Region B	185	27	158	156	106	50	691	455	236
Region C	210	47	163	199	130	69	837	545	292
Region D	1,089	264	825	1,234	834	400	4,497	2,644	1,853
Region E	142	13	129	70	45	25	633	389	244
Region F	304	69	235	236	209	27	1,535	1,050	485
Region G	231	39	192	182	99	83	1,291	720	571
Region H	90	18	72	43	32	11	263	142	121
Region I	142	44	98	133	92	41	622	413	209
Region J	301	56	245	205	141	64	1,004	594	410
Region K	177	47	130	136	99	37	678	436	242
Region L	107	20	87	73	55	18	481	276	205
Region M	84	22	62	60	39	21	325	152	173
Region N	251	67	184	278	197	81	1,127	795	332

Cap – Capacity Use – In Use Avail - Availability



Published April 18, 2020 1:05 pm

Most Impacted Counties						
Counties	Cases	*Change	Fatalities			
Fulton	2,054	+29	74			
Dougherty	1,406	+25	91			
Dekalb	1,396	+47	24			
Cobb	1,100	+28	51			
Gwinnett	1,050	+33	36			
Hall	607	+44	6			
Clayton	505	+14	17			
Henry	353	+9	7			
Sumter	311	+9	14			
Cherokee	276	+10	8			
Lee	272	+3	15			
Carroll	270	+10	9			
Richmond	258	+20	10			
Bartow	246	+4	22			
Douglas	226	+6	6			
Mitchell	212	+9	23			
Muscogee	211	+4	4			
Bibb	192	+4	1			
Forsyth	188	+4	7			
Chatham	177	+4	5			
Upson	170	+8	8			
Early	165	+2	8			
Houston	164	0	10			
Coweta	156	+7	3			
Unknown	220		0			

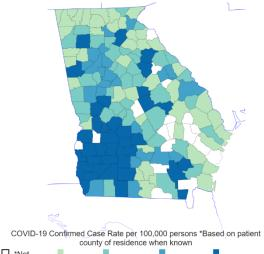
^{*} Change within the past 24 hours

Number in red indicates increase in cases

Changes in RED

<u>Cumulative Cases</u>						
Positives Fatalities						
Georgia	17,669	673				
U.S.	694,296	31,456				
World	2,284,018	156,901				

COVID-19 Confirmed Case Rate per 100,000 persons by County



Rate indicates the number of cases among Georgia residents per 100,000 population using 2019 Census data projections as the denominator. Rates for counties with fewer than 5 cases may not be accurate and are not presented

COVID-19 cases positive counties: 157

Hospitalized: 3,420

*Based on patient county of residence when known

Situation Report # 034

Hot Topic

DPH Testing Access

All symptomatic individuals will be eligible for COVID-19 testing. Priority will be given to health care workers, first responders, law enforcement, long-term care facility residents and staff.

Individuals can now be referred either by their health care provider or their local health department. Local health departments can be found on the DPH homepage at:

https//dph.georgia.gov/, under COVID-19 in Georgia.

Fatality Statistics

Median age: 75

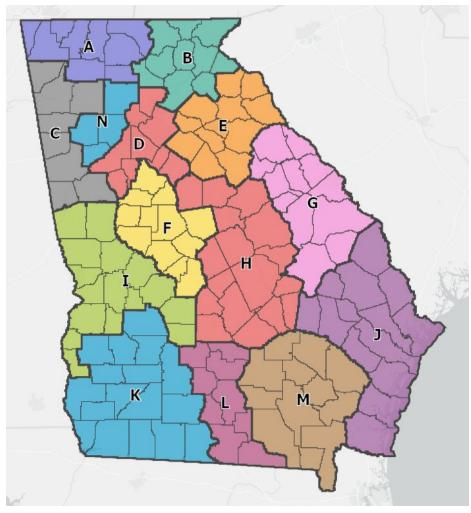
Age Range: 22-100 years Sex: Male 375 Female 297

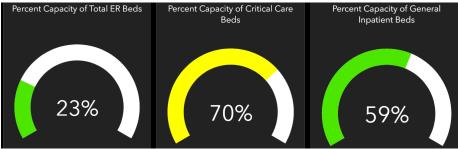
Reference

www.dph.georgia.gov www.gema.ga.gov www.cdc.gov www.coronavirus.gov www.gadoe.org

COVID-19 Hotline

RCH Regions





Medical Facility Essential Elements

	ER Beds			Critical Care Beds		General Inpatient Beds			
	Сар	Use	Avail	Сар	Use	Avail	Сар	Use	Avail
Region A	133	22	111	47	36	11	459	210	249
Region B	185	22	163	156	112	44	684	444	240
Region C	210	55	155	199	119	80	837	519	318
Region D	1,089	316	773	1,233	848	385	4,571	2,589	1,982
Region E	142	32	110	70	46	24	633	371	262
Region F	304	66	238	236	205	31	1,531	1,052	479
Region G	231	34	197	182	113	69	1,291	711	580
Region H	90	17	73	45	29	16	270	125	145
Region I	142	40	102	130	98	32	625	382	243
Region J	301	59	242	205	142	63	1,004	574	430
Region K	177	36	141	145	104	41	680	434	246
Region L	107	19	88	73	54	19	481	279	202
Region M	84	19	65	60	37	23	325	139	186
Region N	251	61	190	273	199	74	1,126	787	339

Cap – Capacity Use – In Use Avail - Availability



Published April 19, 2020 1:05 pm

Most Impacted Counties						
Counties	Cases	*Change	Fatalities			
Fulton	2110	56	75			
Dekalb	1452	56	24			
Dougherty	1422	16	94			
Cobb	1125	25	51			
Gwinnett	1099	49	38			
Hall	621	14	6			
Clayton	519	14	17			
Henry	367	14	7			
Sumter	332	21	14			
Cherokee	293	17	8			
Carroll	281	11	9			
Lee	272	0	15			
Richmond	264	6	10			
Bartow	248	2	22			
Douglas	230	4	6			
Muscogee	219	8	4			
Mitchell	213	1	23			
Forsyth	200	12	7			
Bibb	199	7	1			
Chatham	179	2	5			
Upson	170	0	8			
Early	169	4	8			
Houston	166	2	10			
Coweta	161	5	3			
Unknown	254		0			

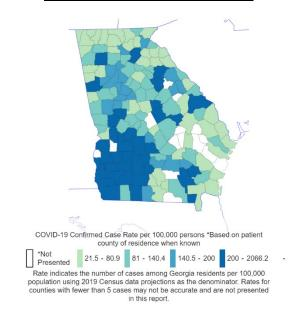
^{*} Change within the past 24 hours

Number in red indicates increase in cases

Changes in RED

<u>Cumulative Cases</u>						
	Positives	Fatalities				
Georgia	18,301	687				
U.S.	735,366	39,095				
World 2,356,475 162,070						

COVID-19 Confirmed Case Rate per 100,000 persons by County



COVID-19 cases positive counties: 157

Hospitalized: 3,464

*Based on patient county of residence when known

Situation Report # 035

Hot Topic

DPH Testing Access

All symptomatic individuals will be eligible for COVID-19 testing. Priority will be given to health care workers, first responders, law enforcement, long-term care facility residents and staff.

Individuals can now be referred either by their health care provider or their local health department. Local health departments can be found on the DPH homepage at: https//dph.georgia.gov/. under COVID-19 in

https://dph.georgia.gov/, under COVID-19 in Georgia.

Fatality Statistics

Median age: 75

Age Range: **22-101 years**Sex: Male **381** Female **305**

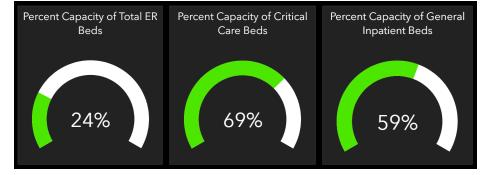
Reference

www.dph.georgia.gov www.gema.ga.gov www.cdc.gov www.coronavirus.gov www.gadoe.org

COVID-19 Hotline

RCH Regions

G K



Medical Facility Essential Elements

	ER Beds		Crit	Critical Care Beds			General Inpatient Beds		
	Сар	Use	Avail	Сар	Use	Avail	Сар	Use	Avail
Region A	133	19	114	47	38	9	459	208	251
Region B	185	72	113	156	95	61	692	410	282
Region C	210	36	174	199	120	79	837	523	314
Region D	1,089	306	783	1,234	814	420	4,549	2,580	1,969
Region E	142	24	118	70	50	20	633	361	272
Region F	304	62	242	225	201	24	1,491	1,019	472
Region G	231	67	164	182	120	62	1,291	651	640
Region H	90	22	68	45	33	12	270	116	154
Region I	142	39	103	130	99	31	625	383	242
Region J	301	45	256	205	155	50	1,004	572	432
Region K	177	32	145	146	98	48	685	442	243
Region L	107	14	93	73	53	20	481	266	215
Region M	84	20	64	60	33	27	325	154	171
Region N	251	60	191	273	193	80	1,126	800	326

Cap – Capacity Use – In Use Avail - Availability



Published April 20, 2020 1:20 pm

Most Impacted Counties						
Counties	Cases	*Change	Fatalities			
Fulton	2,174	64	78			
Dekalb	1,508	56	25			
Dougherty	1,436	14	97			
Cobb	1,174	49	54			
Gwinnett	1,164	65	42			
Hall	649	28	9			
Clayton	535	16	18			
Henry	380	13	8			
Sumter	332	0	16			
Cherokee	312	19	8			
Carroll	282	1	9			
Lee	273	1	16			
Richmond	273	9	10			
Bartow	250	2	22			
Douglas	239	9	6			
Muscogee	228	9	4			
Mitchell	206	7	23			
Forsyth	205	5	7			
Bibb	204	5	1			
Chatham	185	6	6			
Houston	178	12	10			
Upson	174	4	10			
Early	173	4	8			
Coweta	168	7	3			
Unknown	266		0			

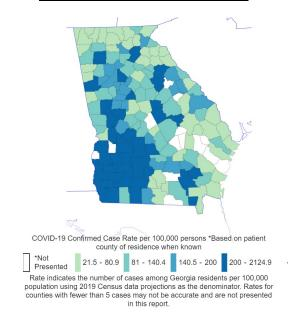
^{*} Change within the past 24 hours

Number in red indicates increase in cases

Changes in RED

<u>Cumulative Cases</u>						
Positives Fatalities						
Georgia	18,947	733				
U.S.	761,991	40,724				
World	2,432,092	166,794				

COVID-19 Confirmed Case Rate per 100,000 persons by County



COVID-19 cases positive counties: 157

Hospitalized: 3,550

*Based on patient county of residence when known

Situation Report # 036

Hot Topic

DPH Testing Access

All symptomatic individuals will be eligible for COVID-19 testing. Priority will be given to health care workers, first responders, law enforcement, long-term care facility residents and staff.

Individuals can now be referred either by their health care provider or their local health department. Local health departments can be found on the DPH homepage at:

https://dph.georgia.gov/, under COVID-19 in Georgia.

Fatality Statistics

Median age: 75

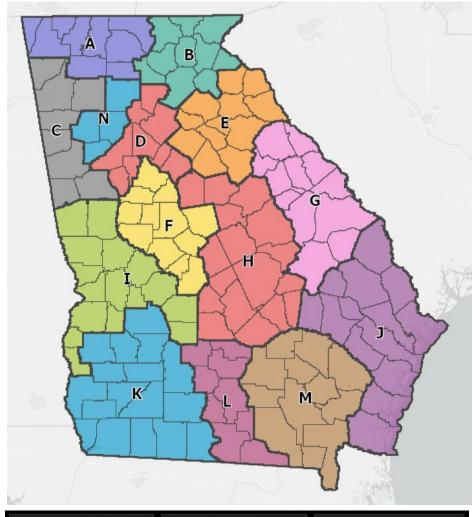
Age Range: 22-101 years Sex: Male 410 Female 323

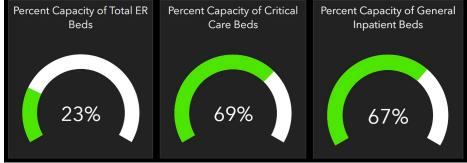
<u>Reference</u>

www.dph.georgia.gov www.gema.ga.gov www.cdc.gov www.coronavirus.gov www.gadoe.org

COVID-19 Hotline

RCH Regions





Medical Facility Essential Elements

	ER Beds		Crit	Critical Care Beds		General Inpatient Beds			
	Сар	Use	Avail	Сар	Use	Avail	Сар	Use	Avail
Region A	133	17	116	47	25	22	461	183	278
Region B	185	24	161	156	93	63	686	460	226
Region C	210	49	161	199	113	86	837	1,649	-812
Region D	1,089	324	765	1,233	830	403	4,551	2,523	2,028
Region E	142	22	120	70	49	21	633	377	256
Region F	304	72	232	228	221	7	1,491	1,069	422
Region G	231	45	186	182	112	70	1,291	675	616
Region H	90	15	75	45	30	15	270	124	146
Region I	142	40	102	130	92	38	625	386	239
Region J	301	45	256	204	148	56	1,004	592	412
Region K	177	33	144	152	100	52	714	445	269
Region L	107	19	88	73	50	23	481	253	228
Region M	84	19	65	60	29	31	325	164	161
Region N	251	80	171	272	199	73	1,096	810	286

Cap – Capacity

Use – In Use

Avail - Availability



Published April 21, 2020 1:25 pm

Most Impacted Counties					
Counties	Cases	*Change	Fatalities		
Fulton	2,208	+34	82		
Dekalb	1,534	+26	29		
Dougherty	1,446	+10	103		
Gwinnett	1,222	+58	42		
Cobb	1,215	+41	59		
Hall	720	+71	9		
Clayton	546	+11	20		
Henry	384	+4	11		
Sumter	333	+1	18		
Cherokee	322	+10	10		
Carroll	307	+25	11		
Richmond	295	+22	12		
Lee	277	+4	17		
Bartow	256	+6	24		
Douglas	244	+5	7		
Muscogee	234	+6	4		
Mitchell	214	+8	23		
Forsyth	213	+8	8		
Bibb	203	(1)	2		
Chatham	185	0	6		
Houston	185	+7	12		
Upson	179	+5	11		
Early	173	0	10		
Coweta	170	+2	4		
Unknown	470		0		

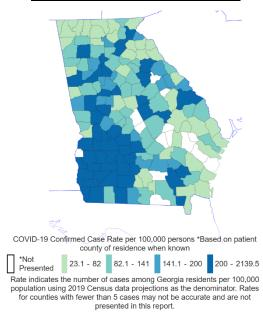
^{*} Change within the past 24 hours

Number in red indicates increase in cases

Changes in RED

Cumulative Cases					
Positives Fatalities					
Georgia	19,881	799			
U.S.	788,920	42,458			
World	2,501,156	171,810			

COVID-19 Confirmed Case Rate per 100,000 persons by County



COVID-19 cases positive counties: 157

Hospitalized: 3,779

*Based on patient county of residence when known

Situation Report # 037

Hot Topic

Virtual Screening for COVID-19

Free virtual screenings for COVID-19 are now available 24/7 through Augusta University Health's website or through the AU Health ExpressCare App.

Learn more at:

https://www.augustahealth.org/expresscare/covid-19-virtual-screening.

Fatality Statistics

Median age: 75

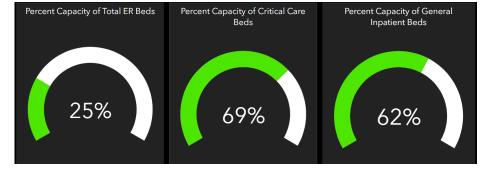
Age Range: **22-101 years**Sex: Male **434** Female **365**

Reference

www.dph.georgia.gov www.gema.ga.gov www.cdc.gov www.coronavirus.gov www.gadoe.org

COVID-19 Hotline

G K M.



Medical Facility Essential Elements

	ER Beds		Critical Care Beds		General Inpatient Beds				
	Сар	Use	Avail	Сар	Use	Avail	Сар	Use	Avail
Region A	133	27	106	47	25	22	461	186	275
Region B	185	26	159	156	97	59	694	491	203
Region C	210	42	168	191	117	74	837	553	284
Region D	1,089	328	761	1,234	829	402	4,757	2,711	2,046
Region E	142	31	111	70	48	22	632	383	249
Region F	304	68	236	228	200	28	1,494	1,098	396
Region G	231	55	176	182	115	67	1,291	724	567
Region H	90	24	66	45	35	10	265	136	129
Region I	142	42	100	133	103	30	636	425	211
Region J	301	62	239	204	147	57	1,004	629	375
Region K	177	43	134	147	98	49	701	447	254
Region L	107	25	82	73	55	18	481	260	221
Region M	84	19	65	60	33	27	325	184	141
Region N	251	73	178	277	200	77	1,167	844	323



Published April 22, 2020 1:25 pm

Most Impacted Counties					
Counties	Cases	*Change	Fatalities		
Fulton	2,222	+14	84		
Dekalb	1,587	+53	30		
Dougherty	1,468	+22	107		
Gwinnett	1,263	+41	46		
Cobb	1,259	+44	61		
Hall	778	+58	9		
Clayton	548	+2	21		
Henry	388	+4	10		
Sumter	341	+8	20		
Cherokee	331	+9	10		
Carroll	311	+4	11		
Richmond	309	+14	13		
Lee	292	+15	17		
Mitchell	278	+64	23		
Bartow	258	+2	27		
Douglas	253	+9	8		
Muscogee	237	+3	4		
Forsyth	223	+10	8		
Bibb	217	+14	4		
Chatham	193	+8	6		
Houston	188	+3	13		
Upson	186	+7	12		
Early	176	+3	12		
Coweta	168	(2)	4		
Unknown	667		0		

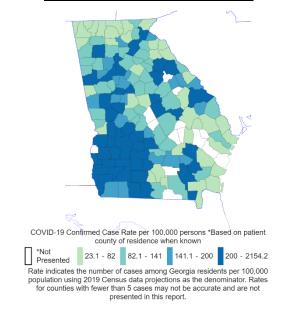
^{*} Change within the past 24 hours

Number in red indicates increase in cases

Changes in RED

Cumulative Cases				
	Positives	Fatalities		
Georgia	20,740	836		
U.S.	830,789	45,638		
World	2,603,147	180,784		

COVID-19 Confirmed Case Rate per 100,000 persons by County



COVID-19 cases positive counties: 157

Hospitalized: 3,959

*Based on patient county of residence when known

Situation Report # 038

Hot Topic

Expanded COVID-19 Testing

COVID-19 testing has expanded in Georgia, but you still need a referral. There are three ways to get one: You can be referred by your healthcare provider. You can also call your local Health Department for a referral. Augusta University Health provides 24/7 free virtual screenings on their website or on the AU Health ExpressCare app. You can learn more by visiting their website: https://www.augustahealth.org/ex.../covid-19-virtual-screening. All testing is free.

Fatality Statistics

Median age: **75**

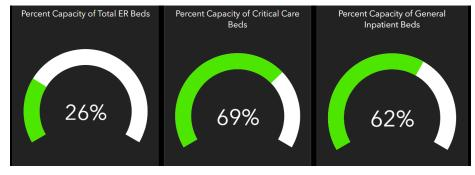
Age Range: **22-101 years**Sex: Male **457** Female **379**

Reference

www.dph.georgia.gov www.gema.ga.gov www.cdc.gov www.coronavirus.gov www.gadoe.org

COVID-19 Hotline

G K M.



Medical Facility Essential Elements

	ER Beds		Crit	ical Ca Beds	are	General Inpatient Beds		tient	
	Сар	Use	Avail	Сар	Use	Avail	Сар	Use	Avail
Region A	133	28	105	47	31	16	461	182	279
Region B	185	41	144	156	98	58	666	475	191
Region C	210	55	155	191	116	75	837	553	284
Region D	1,089	352	737	1,235	838	397	4,682	2,784	1,898
Region E	142	30	112	70	43	27	630	390	240
Region F	304	73	231	230	194	36	1,496	1,104	392
Region G	231	46	185	182	108	74	1,291	768	523
Region H	90	21	69	45	35	10	270	157	113
Region I	142	44	98	133	104	29	753	437	316
Region J	301	56	245	204	139	65	1,004	636	368
Region K	161	33	128	149	91	58	745	456	289
Region L	107	16	91	73	56	17	481	268	213
Region M	84	21	63	60	40	20	325	202	123
Region N	251	68	183	280	217	63	1,301	890	411



Published April 23, 2020 1:25 pm

Most Impacted Counties					
Counties	Cases	*Change	Fatalities		
Fulton	2,308	+86	86		
Dekalb	1,639	+52	33		
Dougherty	1,479	+11	110		
Gwinnett	1,304	+41	46		
Cobb	1,284	+25	65		
Hall	932	+154	9		
Clayton	600	+52	21		
Henry	402	+14	10		
Cherokee	348	+17	10		
Sumter	344	+3	21		
Richmond	331	+22	14		
Carroll	305	(6)	11		
Lee	295	+3	18		
Mitchell	284	+6	23		
Douglas	262	+9	8		
Bartow	259	+1	27		
Muscogee	252	+15	4		
Forsyth	231	+8	8		
Bibb	227	+10	5		
Chatham	199	+6	6		
Houston	191	+3	13		
Upson	188	+2	14		
Early	186	+10	15		
Coweta	173	+5	4		
Unknown	536		1		

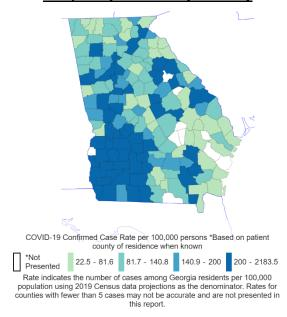
^{*} Change within the past 24 hours

Number in red indicates increase in cases

Changes in RED

Cumulative Cases			
	Positives	Fatalities	
Georgia	21,512	872	
U.S.	845,959	46,972	
World	2,665,122	186,131	

COVID-19 Confirmed Case Rate per 100,000 persons by County



COVID-19 cases positive counties: 157

Hospitalized: 4,069

*Based on patient county of residence when known

Situation Report # 039

Hot Topic

Walgreens to Open Drive-Thru Rapid COVID-19
Testing in Alpharetta

Governor Brian P. Kemp announced today that Walgreens will open a drive-thru rapid COVID-19 testing site at one of their locations in Alpharetta beginning Friday, April 24. Testing at this location is available by appointment only, and only to individuals who meet eligibility criteria established by the Centers for Disease Control and Prevention (CDC).

Fatality Statistics

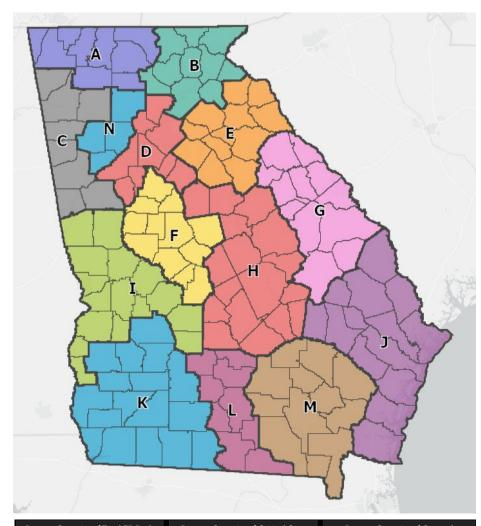
Median age: 75

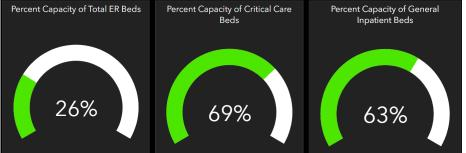
Age Range: **22-101 years**Sex: Male **478** Female **393**

Reference

www.dph.georgia.gov www.gema.ga.gov www.cdc.gov www.coronavirus.gov www.gadoe.org

COVID-19 Hotline





Medical Facility Essential Elements

	ER Beds		Crit	ical Ca Beds	are	Gen	eral Inpa Beds	tient	
	Сар	Use	Avail	Сар	Use	Avail	Сар	Use	Avail
Region A	133	22	111	47	31	16	461	172	289
Region B	185	108	77	156	119	37	696	514	182
Region C	210	62	148	191	113	78	837	552	285
Region D	1,089	305	784	1,217	817	400	4,598	2,679	1,919
Region E	142	21	121	70	44	26	633	413	220
Region F	304	63	241	230	206	24	1,490	1,113	377
Region G	231	48	183	182	112	70	1,291	789	502
Region H	90	18	72	45	39	6	270	160	110
Region I	142	47	95	126	104	22	776	459	317
Region J	301	72	229	204	139	65	1,004	633	371
Region K	161	25	136	147	88	59	743	461	282
Region L	107	18	89	73	49	24	481	267	214
Region M	84	14	70	60	40	20	325	185	140
Region N	251	62	189	288	205	83	1,152	882	270



Published April 24, 2020 2:45 pm

Most Impacted Counties					
Counties	Cases	*Change	Fatalities		
Fulton	2,468	+160	90		
Dekalb	1,709	+70	35		
Dougherty	1,487	+8	108		
Gwinnett	1,366	+62	46		
Cobb	1,343	+59	69		
Hall	984	+52	9		
Clayton	623	+23	21		
Henry	418	+16	10		
Cherokee	365	+17	10		
Richmond	344	+13	14		
Sumter	344	0	21		
Carroll	317	+12	11		
Lee	298	+3	19		
Mitchell	290	+6	24		
Douglas	274	+12	8		
Bartow	265	+6	28		
Muscogee	258	+6	4		
Forsyth	240	+9	8		
Bibb	236	+9	5		
Houston	203	+12	13		
Chatham	200	+1	6		
Upson	193	+5	14		
Early	184	(2)	15		
Coweta	182	+9	4		
Unknown	412		0		

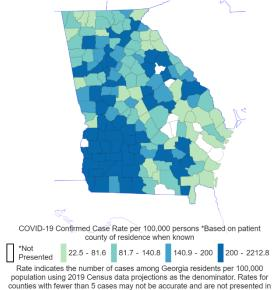
^{*} Change within the past 24 hours

Number in red indicates increase in cases

Changes in RED

<u>Cumulative Cases</u>				
	Positives	Fatalities		
Georgia	22,147	892		
U.S.	883,826	50,373		
World	2,766,611	194,456		

COVID-19 Confirmed Case Rate per 100,000 persons by County



COVID-19 cases positive counties: 157

Hospitalized: 4,221

*Based on patient county of residence when known

Situation Report # 040

Hot Topic

Walgreens to Open Drive-Thru Rapid **COVID-19 Testing in Alpharetta**

Governor Brian P. Kemp announced that Walgreens will open a drive-thru rapid COVID-19 testing site at one of their locations in Alpharetta beginning today, April 24, 2020.

Testing at this location is available by appointment only, and only to individuals who meet eligibility criteria established by the Centers for Disease Control and Prevention (CDC). The testing site will be open seven days a week, 9 AM to 5 PM.

Fatality Statistics

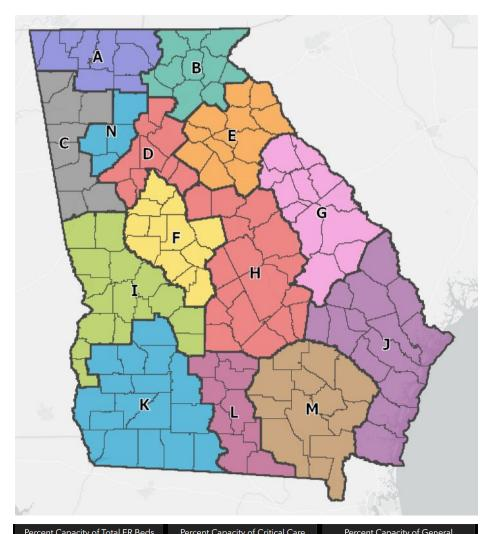
Median age: 75

Age Range: 22-101 years Sex: Male **486** Female **405**

Reference

www.dph.georgia.gov www.gema.ga.gov www.cdc.gov www.coronavirus.gov www.gadoe.org

COVID-19 Hotline



referr Capacity of Total EN Beds	Beds	Inpatient Beds
25%	70%	62%

Medical Facility Essential Elements

	ER		Crit	Critical Care		General Inpatient			
	Beds		Beds			Beds			
	Сар	Use	Avail	Сар	Use	Avail	Сар	Use	Avail
Region A	133	19	114	47	27	20	461	171	290
Region B	185	35	150	156	102	54	701	465	236
Region C	210	56	154	191	103	88	837	571	266
Region D	1,089	336	753	1,219	842	377	4,581	2,699	1,882
Region E	142	27	115	70	46	24	633	418	215
Region F	304	72	232	230	200	30	1,489	1,120	369
Region G	231	61	170	182	122	60	1,291	743	548
Region H	90	12	78	45	36	9	269	143	126
Region I	142	41	101	124	99	25	776	450	326
Region J	301	43	258	204	137	67	1,004	612	392
Region K	161	30	131	135	90	45	720	451	269
Region L	107	22	85	73	47	26	481	275	206
Region M	84	12	72	60	43	17	325	165	160
Region N	251	77	174	283	208	75	1,159	886	273



Published April 25, 2020 1:15 pm

Most Impacted Counties						
Counties	Cases	*Change	Fatalities			
Fulton	2,509	+41	91			
Dekalb	1,734	+25	36			
Dougherty	1,467	(20)	108			
Gwinnett	1,421	+55	46			
Cobb	1,377	+34	73			
Hall	1,027	+43	9			
Clayton	632	+9	21			
Henry	424	+6	10			
Cherokee	371	+6	10			
Richmond	355	+11	14			
Sumter	349	+5	21			
Carroll	321	+4	11			
Lee	297	(1)	18			
Mitchell	288	(2)	25			
Douglas	276	+2	8			
Bartow	274	+9	28			
Muscogee	260	+2	4			
Bibb	244	+8	6			
Forsyth	244	+4	8			
Chatham	206	+6	6			
Houston	206	+3	13			
Upson	194	+1	14			
Early	188	+4	15			
Coweta	187	+5	4			
Unknown	441		0			

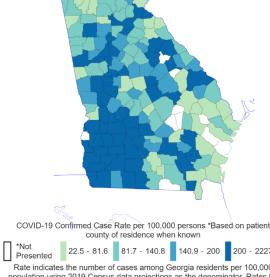
^{*} Change within the past 24 hours

Number in red indicates increase in cases

Changes in RED

<u>Cumulative Cases</u>							
Positives Fatalities							
Georgia	22,695	904					
U.S.	919,066	52,100					
World	2,858,489	199,874					

COVID-19 Confirmed Case Rate per 100,000 persons by County



Rate indicates the number of cases among Georgia residents per 100,000 population using 2019 Census data projections as the denominator. Rates for counties with fewer than 5 cases may not be accurate and are not presented in this report.

COVID-19 cases positive counties: 157

Hospitalized: 4,326

*Based on patient county of residence when known

Situation Report # 041

Hot Topic

Additional COVID-19 Testing Sites Online in Georgia

The Georgia Department of Public Health has released a list of all active specimen collection sites for COVID-19 testing in Georgia. The list contains 48 active testing sites across the state.

Visits to these sites are by **referral or appointment only**, and Georgians should contact their medical provider, local public health officials, or other contacts listed for information.

To see the specimen collection site list, visit: https://gov.georgia.gov/press-releases/2020-04-24/additional-covid-19-testing-sites-online-georgia.

Fatality Statistics

Median age: **75**

Age Range: **22-101 years**Sex: Male **489** Female **412**

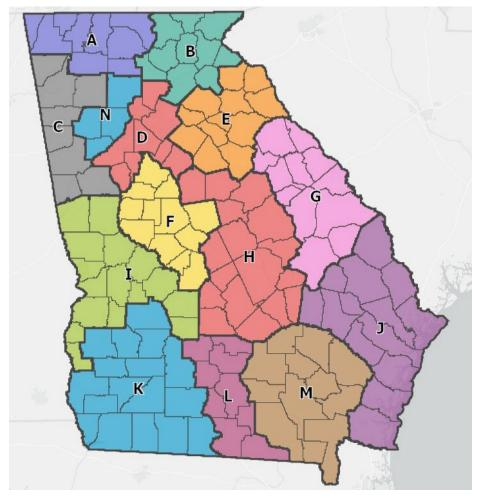
<u>Reference</u>

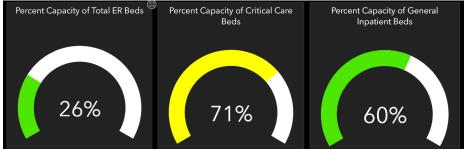
www.dph.georgia.gov www.gema.ga.gov www.cdc.gov www.coronavirus.gov www.gadoe.org

COVID-19 Hotline

(844) 442-2681

COVID2019 SITREP-V5





Medical Facility Essential Elements

	ER Beds		Critical Care Beds			General Inpatient Beds			
	Сар	Use	Avail	Сар	Use	Avail	Сар	Use	Avail
Region A	133	27	106	47	30	17	461	151	310
Region B	185	93	92	156	96	60	702	458	244
Region C	210	65	145	191	109	82	837	538	299
Region D	1,089	324	765	1,266	882	384	4,664	2,699	1,965
Region E	142	25	117	70	53	17	633	426	207
Region F	304	72	232	229	215	14	1,489	1,077	412
Region G	231	46	185	182	119	63	1,291	755	536
Region H	90	19	71	45	33	12	260	114	146
Region I	142	52	90	124	97	27	776	429	347
Region J	301	32	269	204	139	65	1,004	545	459
Region K	161	26	135	137	89	48	701	412	289
Region L	107	21	86	73	48	25	481	249	232
Region M	84	14	70	59	42	17	325	140	185
Region N	251	75	176	283	211	72	1,159	885	274



Published April 26, 2020 2:30 pm

Most Impacted Counties						
Counties	Cases	*Change	Fatalities			
Fulton	2,542	33	92			
Dekalb	1,798	64	36			
Gwinnett	1,495	74	46			
Dougherty	1,469	2	108			
Cobb	1,411	34	75			
Hall	1,033	6	11			
Clayton	641	9	21			
Henry	450	26	10			
Cherokee	374	3	10			
Richmond	356	1	14			
Sumter	355	6	21			
Carroll	325	4	11			
Lee	300	3	18			
Mitchell	290	2	26			
Bartow	285	11	28			
Douglas	276	0	8			
Muscogee	273	13	4			
Forsyth	252	8	8			
Bibb	248	4	6			
Houston	209	3	13			
Chatham	205	(1)	6			
Upson	197	3	14			
Early	196	8	15			
Spalding	189	20	8			
Unknown	620		0			

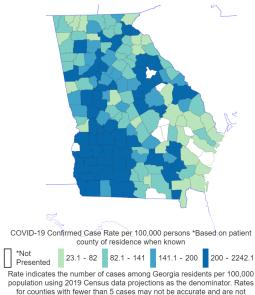
^{*} Change within the past 24 hours

Number in red indicates increase in cases

Changes in RED

<u>Cumulative Cases</u>							
Positives Fatalities							
Georgia	23,401	912					
U.S.	941,628	54,024					
World	2,920,660	203,670					

COVID-19 Confirmed Case Rate per 100,000 persons by County



presented in this report.

COVID-19 cases positive counties: 157

Hospitalized: 4,359

*Based on patient county of residence when known

Situation Report # 042

Hot Topic

Day of Prayer Service

Governor Brian P. Kemp, Lieutenant Governor Geoff Duncan, Speaker David Ralston and faith leaders from across Georgia will hold a Day of Prayer service in the rotunda of the Georgia State Capitol on April 27 at 10 a.m.

As the state continues to battle COVID-19, Kemp, Duncan, and Ralston are calling on all Georgians and members of the faith community around the state to participate by posting videos of their prayers on social media throughout the day.For more information, visit https://gov.georgia.gov/press-releases/2020-04-24/gov-kemp-lt-gov-duncan-speaker-ralston-faith-leaders-hold-day-prayer

Fatality Statistics

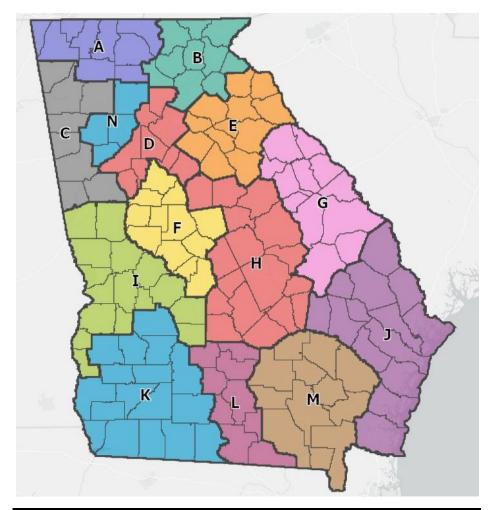
Median age: 75

Age Range: **22-101 years**Sex: Male **497** Female **415**

Reference

www.dph.georgia.gov www.gema.ga.gov www.cdc.gov www.coronavirus.gov www.gadoe.org

COVID-19 Hotline





Medical Facility Essential Elements

	ER Beds		Critical Care Beds		General Inpatient Beds				
	Сар	Use	Avail	Сар	Use	Avail	Сар	Use	Avail
Region A	133	20	113	47	38	9	461	128	333
Region B	185	33	152	156	81	75	702	451	251
Region C	210	54	156	191	109	82	837	529	308
Region D	1,089	352	737	1,266	843	423	4,808	2,845	1,963
Region E	142	36	106	70	44	26	633	422	211
Region F	304	76	228	228	205	23	1,489	1,026	463
Region G	231	70	161	182	103	79	1,291	742	549
Region H	90	17	73	45	32	13	260	142	118
Region I	142	54	88	124	99	25	776	389	387
Region J	301	56	254	204	141	63	1,004	539	465
Region K	161	31	130	139	90	49	701	436	265
Region L	107	12	95	73	52	21	481	254	227
Region M	84	16	68	60	42	18	325	153	172
Region N	251	79	172	283	204	79	1,159	873	286



Published April 27, 2020 2:00 pm

Most Impacted Counties										
Counties Cases *Change Fatalities										
Fulton	2,593	51	95							
DeKalb	1,821	23	36							
Gwinnett	1,520	25	50							
Dougherty	1,474	5	108							
Cobb	1,452	41	75							
Hall	1,039	6	11							
Clayton	643	2	21							
Henry	455	5	10							
Cherokee	376	2	10							
Richmond	369	13	14							
Sumter	361	6	23							
Carroll	329	4	12							
Lee	302	2	18							
Mitchell	293	3	26							
Bartow	288	3	28							
Douglas	281	5	10							
Muscogee	280	7	4							
Forsyth	260	8	8							
Bibb	252	4	7							
Houston	211	2	13							
Chatham	206	1	7							
Upson	200	3	15							
Early	199	3	15							
Spalding	192	3	8							
Unknown	633	13	1							

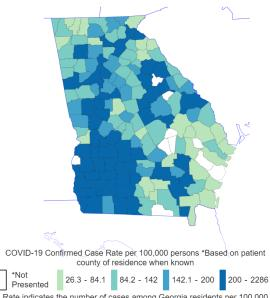
^{*} Change within the past 24 hours

Number in red indicates increase in cases

Changes in RED

<u>Cumulative Cases</u>							
Positives Fatalities							
Georgia	23,773	942					
U.S.	972,969	55,118					
World	3,002,303	208,131					

COVID-19 Confirmed Case Rate per 100,000 persons by County



Rate indicates the number of cases among Georgia residents per 100,000 population using 2019 Census data projections as the denominator. Rates for counties with fewer than 5 cases may not be accurate and are not presented in this report.

COVID-19 cases positive counties: 157

Hospitalized: 4,433

*Based on patient county of residence when known

Situation Report # 043

Hot Topic

Department of Public Health Antibody Testing

The Georgia Department of Public Health, Fulton County Board of Health and DeKalb County Board of Health are working with the CDC to learn more about the spread of COVID-19 in the community. From April 28 through May 4, teams will be visiting randomly selected homes in DeKalb and Fulton to ask residents questions about their health and collect blood samples for an antibody test. The antibody test can tell us whether a person might have had a past infection with the virus that causes COVID-19. The antibody test is not meant to diagnose whether a person has COVID-19 now. Participation is voluntary. For more information, visit https://dph.georgia.gov/covid-19-antibody-testing

Fatality Statistics

Median age: 75

Age Range: 22-101 years

Sex: Male 515 Female 426 (Unknown: 1)

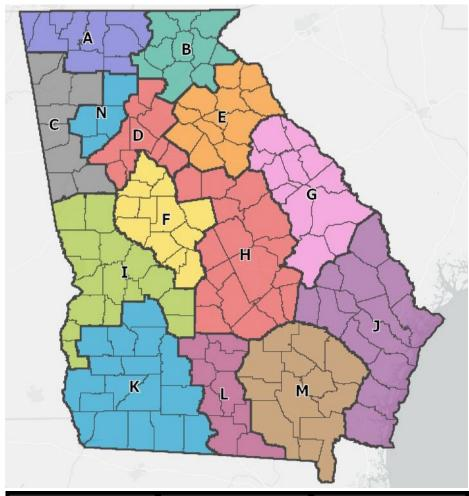
Reference

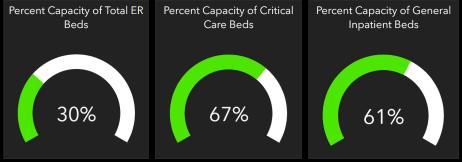
www.dph.georgia.gov www.gema.ga.gov www.cdc.gov www.coronavirus.gov www.gadoe.org

COVID-19 Hotline

(844) 442-2681

COVID2019 SITREP-V5





Medical Facility Essential Elements

	ER Beds		Critical Care Beds			General Inpatient Beds			
	Сар	Use	Avail	Сар	Use	Avail	Сар	Use	Avail
Region A	133	33	100	47	26	21	461	162	299
Region B	185	23	162	156	86	70	698	501	197
Region C	210	50	160	191	109	82	837	549	288
Region D	987	393	594	1,266	825	441	4,975	2,961	2,014
Region E	142	40	102	70	47	23	633	444	189
Region F	304	69	235	228	199	29	1,489	1,055	434
Region G	231	54	177	182	115	67	1,291	732	559
Region H	90	23	67	45	31	14	269	139	130
Region I	142	46	96	124	99	25	776	408	368
Region J	301	71	230	204	138	66	1,004	542	462
Region K	161	37	124	139	88	51	701	449	252
Region L	107	15	92	73	47	26	481	254	227
Region M	84	35	49	60	36	24	325	175	150
Region N	251	110	141	283	197	86	1,159	869	290



Published April 28, 2020 3:54 pm

Me	Most Impacted Counties						
Counties	Cases	*Change	Fatalities				
Fulton	2,718	+125	108				
Dekalb	1,880	+59	43				
Gwinnett	1,584	+64	54				
Cobb	1,516	+64	81				
Dougherty	1,492	+18	117				
Hall	1,160	+121	15				
Clayton	663	+20	24				
Henry	481	+26	11				
Cherokee	439	+54	10				
Richmond	381	+12	15				
Sumter	369	+8	26				
Carroll	333	+4	13				
Lee	311	+9	19				
Bartow	299	+11	30				
Douglas	292	+11	11				
Mitchell	290	(3)	29				
Muscogee	291	+11	6				
Forsyth	282	+22	8				
Bibb	269	+17	8				
Houston	217	+6	13				
Chatham	211	+5	7				
Upson	206	+6	17				
Early	202	+3	15				
Baldwin	202	+21	6				
Unknown	611		1				

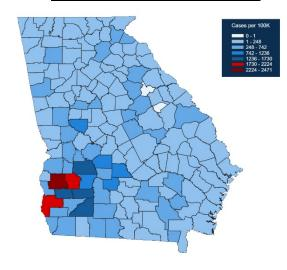
^{*} Change within the past 24 hours

Number in red indicates increase in cases

Changes in RED

Cumulative Cases							
Positives Fatalities							
Georgia	24,722	1,032					
U.S.	994,625	56,749					
World	3,074,948	213,273					

COVID-19 Confirmed Case Rate per 100,000 persons by County



COVID-19 cases positive counties: 157

Hospitalized: 4,857

Situation Report # 044

Hot Topic

Department of Public Health Antibody Testing

The Georgia Department of Public Health, Fulton County Board of Health and DeKalb County Board of Health are working with the CDC to learn more about the spread of COVID-19 in the community. From April 28 through May 4, teams will be visiting randomly selected homes in DeKalb and Fulton to ask residents questions about their health and collect blood samples for an antibody test. The antibody test can tell us whether a person might have had a past infection with the virus that causes COVID-19. The antibody test is not meant to diagnose whether a person has COVID-19 now. Participation is voluntary. For more information, visit https://dph.georgia.gov/covid-19-antibody-testing

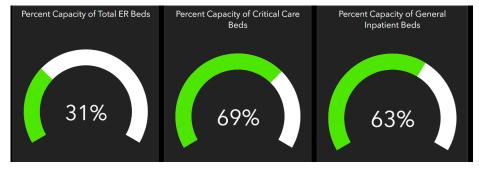
Reference

www.dph.georgia.gov www.gema.ga.gov www.cdc.gov www.coronavirus.gov www.gadoe.org

COVID-19 Hotline

^{*}Based on patient county of residence when known

G



Medical Facility Essential Elements

	ER Beds		Crit	Critical Care Beds		General Inpatient Beds			
	Сар	Use	Avail	Сар	Use	Avail	Сар	Use	Avail
Region A	133	31	102	47	33	14	461	163	298
Region B	185	73	112	156	100	56	701	426	275
Region C	210	40	170	191	114	77	837	566	271
Region D	991	382	609	1,266	824	442	4,817	3,094	1,723
Region E	142	30	112	70	60	10	633	401	232
Region F	304	81	223	228	198	30	1,489	1,077	412
Region G	231	64	167	182	117	65	1,291	764	527
Region H	90	21	69	45	32	13	260	146	114
Region I	142	50	92	123	92	31	776	424	352
Region J	301	63	238	204	153	51	1,004	565	439
Region K	161	35	126	154	98	56	724	469	255
Region L	107	14	93	73	49	24	481	266	215
Region M	84	28	56	60	40	20	325	171	154
Region N	251	112	139	283	202	81	1,159	885	274



Published April 29, 2020 3:50 pm

Most Impacted Counties							
Counties	Cases	*Change	Fatalities				
Fulton	2770	+52	110				
DeKalb	1925	+45	44				
Gwinnett	1690	+106	55				
Cobb	1563	+47	83				
Dougherty	1496	+4	119				
Hall	1233	+73	20				
Clayton	686	+23	25				
Henry	490	+9	12				
Cherokee	444	+5	11				
Richmond	388	+7	14				
Sumter	372	+3	28				
Carroll	345	+12	13				
Lee	313	+2	20				
Douglas	311	+19	11				
Bartow	307	+8	30				
Mitchell	304	+14	30				
Bibb	297	+28	8				
Muscogee	292	+1	7				
Forsyth	286	+4	9				
Chatham	221	+10	9				
Habersham	219	+22	7				
Houston	218	+1	13				
Early	210	+8	21				
Upson	210	+4	17				
Unknown	554		0				

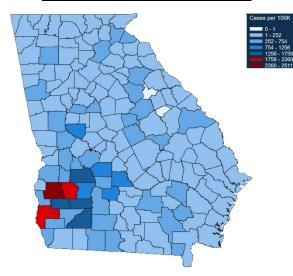
^{*} Change within the past 24 hours

Number in red indicates increase in cases

Changes in RED

Cumulative Cases						
Positives Fatalities						
Georgia	25,520	1,076				
U.S.	1,023,304	58,965				
World	3,157,459	219,611				

COVID-19 Confirmed Case Rate per 100,000 persons by County



COVID-19 cases positive counties: 157

Hospitalized: 5,025

Situation Report # 045

Hot Topic

Department of Public Health Antibody Testing

The Georgia Department of Public Health, Fulton County Board of Health and DeKalb County Board of Health are working with the CDC to learn more about the spread of COVID-19 in the community.

From April 28 through May 4, teams will be visiting randomly selected homes in DeKalb and Fulton to ask residents questions about their health and collect blood samples for an antibody test. The antibody test can tell us whether a person might have had a past infection with the virus that causes COVID-19. The antibody test is not meant to diagnose whether a person has COVID-19 now. Participation is voluntary.

For more information, visit https://dph.georgia.gov/covid-19-antibody-testing.

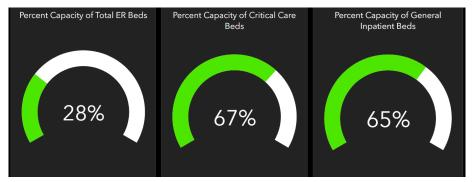
Reference

www.dph.georgia.gov www.gema.ga.gov www.cdc.gov www.coronavirus.gov www.gadoe.org

COVID-19 Hotline

^{*}Based on patient county of residence when known

G



Medical Facility Essential Elements

	ER Beds		Critical Care Beds			General Inpatient Beds			
	Сар	Use	Avail	Сар	Use	Avail	Сар	Use	Avail
Region A	133	25	108	47	35	12	461	163	298
Region B	185	98	87	156	80	76	706	461	245
Region C	210	56	154	191	76	115	837	585	252
Region D	991	379	612	1,266	830	436	4,830	3,213	1,617
Region E	142	31	111	70	58	12	633	403	230
Region F	304	87	217	228	184	44	1,489	1,119	370
Region G	231	37	194	182	131	51	1,291	835	456
Region H	90	16	74	40	31	9	260	153	107
Region I	142	40	102	124	94	30	776	439	337
Region J	301	46	255	204	157	47	1,004	575	429
Region K	161	25	136	152	98	54	704	441	263
Region L	107	19	88	73	51	22	481	286	195
Region M	84	10	74	60	41	19	325	176	149
Region N	251	76	175	290	212	78	1,159	910	249



Published April 30, 2020 1:25 pm

Most Impacted Counties							
Counties	Cases	*Change	Fatalities				
Fulton	2803	33	118				
DeKalb	1998	73	47				
Gwinnett	1768	78	55				
Cobb	1589	26	91				
Dougherty	1500	4	119				
Hall	1300	67	20				
Clayton	699	13	27				
Henry	501	11	12				
Cherokee	458	14	11				
Richmond	398	10	14				
Sumter	379	7	28				
Carroll	350	5	14				
Lee	315	2	20				
Douglas	311	0	11				
Bartow	310	3	30				
Mitchell	306	2	30				
Bibb	305	8	10				
Muscogee	302	10	7				
Forsyth	293	7	9				
Habersham	252	33	7				
Chatham	223	2	9				
Houston	220	2	13				
Upson	215	5	17				
Early	213	3	20				
Unknown	466		0				

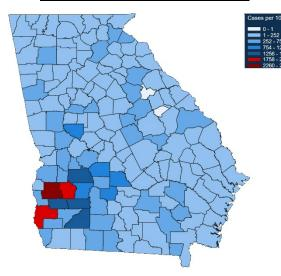
^{*} Change within the past 24 hours

Number in red indicates increase in cases

Changes in RED

<u>Cumulative Cases</u>							
Positives Fatalities							
Georgia	26,094	1,111					
U.S.	1,043,595	61,187					
World	3,224,079	228,908					

COVID-19 Confirmed Case Rate per 100,000 persons by County



COVID-19 cases positive counties: 157

Hospitalized: 5,129

Situation Report # 046

Hot Topic

Department of Public Health Antibody Testing

The Georgia Department of Public Health, Fulton County Board of Health and DeKalb County Board of Health are working with the CDC to learn more about the spread of COVID-19 in the community.

From April 28 through May 4, teams will be visiting randomly selected homes in DeKalb and Fulton to ask residents questions about their health and collect blood samples for an antibody test. The antibody test can tell us whether a person might have had a past infection with the virus that causes COVID-19. The antibody test is not meant to diagnose whether a person has COVID-19 now.

Participation is voluntary. For more information, visit https://dph.georgia.gov/covid-19-antibodytesting.

Fatality Statistics

Median age: 73

Age Range: 22-106 years

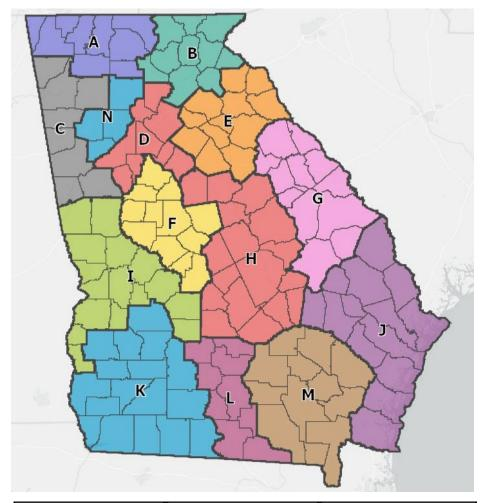
Sex: Male **592** Female **517** (2 unknown)

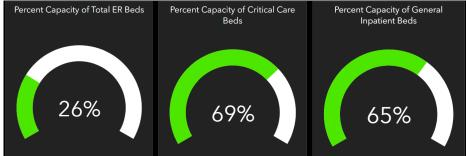
Reference

www.dph.georgia.gov www.gema.ga.gov www.cdc.gov www.coronavirus.gov www.gadoe.org

COVID-19 Hotline

^{*}Based on patient county of residence when known





Medical Facility Essential Elements

	ER Beds		Critical Care Beds			General Inpatient Beds			
	Сар	Use	Avail	Сар	Use	Avail	Сар	Use	Avail
Region A	133	32	101	47	30	17	461	168	293
Region B	185	29	156	156	88	68	702	480	222
Region C	210	50	160	191	94	97	837	569	268
Region D	991	384	607	1,265	836	429	4,801	3,104	1,697
Region E	142	27	115	70	58	12	633	449	184
Region F	304	70	234	228	198	30	1,495	1,135	366
Region G	231	38	193	182	132	50	1,291	864	427
Region H	90	13	77	40	37	3	252	144	108
Region I	142	29	113	120	90	30	776	454	322
Region J	301	50	251	204	157	47	1,004	613	391
Region K	161	25	136	163	107	56	765	445	320
Region L	107	16	91	73	54	19	481	288	193
Region M	84	10	74	60	39	21	325	169	156
Region N	251	87	164	267	205	62	1,156	873	283



Published May 1, 2020 1:09 pm

Most Impacted Counties							
Counties	Cases	*Change	Fatalities				
Fulton	2,850	+47	118				
Dekalb	2,051	+53	47				
Gwinnett	1,829	+61	57				
Cobb	1,664	+75	94				
Dougherty	1,523	+23	123				
Hall	1,379	+79	21				
Clayton	720	+21	33				
Henry	492	(9)	12				
Cherokee	477	+19	12				
Richmond	408	+10	15				
Sumter	381	+2	28				
Carroll	371	+21	14				
Douglas	324	+13	11				
Habersham	320	+68	8				
Lee	320	+5	20				
Bartow	318	+8	30				
Mitchell	314	+8	31				
Bibb	312	+7	11				
Muscogee	310	+8	7				
Forsyth	304	+11	9				
Chatham	229	+6	9				
Houston	225	+5	14				
Baldwin	223	+11	8				
Upson	217	+2	18				
Unknown	651		1				

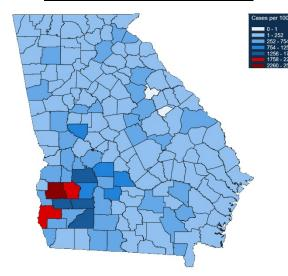
^{*} Change within the past 24 hours

Number in red indicates increase in cases

Changes in RED

Cumulative Cases						
Positives Fatalities						
Georgia	27,134	1,147				
U.S.	1,070,032	63,019				
World	3,276,373	233,998				

COVID-19 Confirmed Case Rate per 100,000 persons by County



COVID-19 cases positive counties: 157

COVID Hospitalization: 1,500

Situation Report # 047

Hot Topic

Department of Public Health Seeking Contact Tracers

The Georgia Department of Public Health (DPH) is seeking Contact Tracers to support the Department of Public Health and Local Boards of Health to perform COVID-19 contact tracing.

DPH will hire, train and supervise a team of community contact tracing staff across Georgia. The aim will be to call each person diagnosed with COVID-19, gather their contacts, and proceed to call every contact in Georgia. This will fortify efforts to control the pandemic in Georgia.

For more information and to apply, visit: https://www.governmentjobs.com/careers/georg iadph/jobs/2772139/georgia-contact-tracer-coronavirus-response?sort=PostingDate%7CDes cending&pagetype=jobOpportunitiesJobs.

Fatality Statistics

Median age: 75

Age Range: **22-106 years**Sex: Male **608** Female **539**

Reference

www. DoINeeda COVID 19 Test. com

www.dph.georgia.gov www.gema.ga.gov

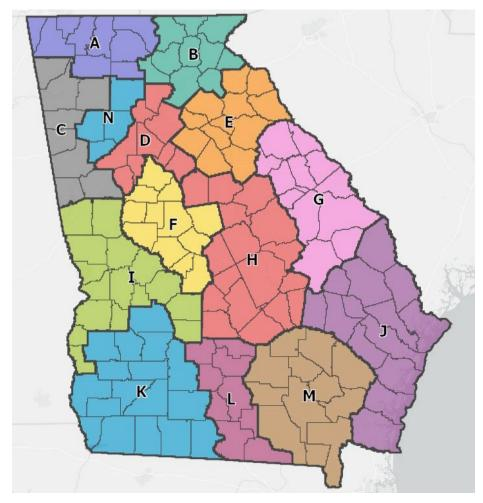
www.cdc.gov

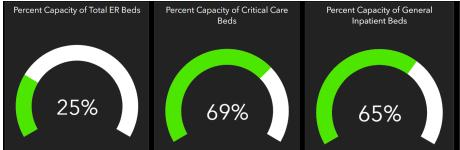
www.coronavirus.gov

www.gadoe.org

COVID-19 Hotline

^{*}Based on patient county of residence when known





Medical Facility Essential Elements

	ER Beds		Critical Care Beds			General Inpatient Beds			
	Сар	Use	Avail	Сар	Use	Avail	Сар	Use	Avail
Region A	133	27	106	47	26	21	461	171	290
Region B	185	25	160	156	92	64	706	473	233
Region C	210	47	163	191	102	89	837	573	264
Region D	991	377	614	1,256	852	404	4,642	2,913	1,729
Region E	142	22	120	70	51	19	633	460	173
Region F	304	64	240	230	188	42	1,495	1,126	369
Region G	231	53	178	182	123	59	1,291	871	420
Region H	90	18	72	40	31	9	264	153	111
Region I	142	47	95	120	96	24	764	437	327
Region J	301	60	241	204	145	59	1,004	665	339
Region K	161	28	133	161	97	64	778	427	351
Region L	107	13	94	74	60	14	481	306	175
Region M	84	6	78	60	33	27	325	185	140
Region N	251	59	192	274	227	47	1,163	887	276



Published May 2, 2020 1:05 pm

Most Impacted Counties							
Counties	Cases	*Change	Fatalities				
Fulton	2,924	+74	122				
Dekalb	2,133	+82	51				
Gwinnett	1,920	+91	58				
Cobb	1,749	+85	96				
Hall	1,637	+258	22				
Dougherty	1,534	+11	124				
Clayton	777	+57	33				
Henry	510	+18	13				
Cherokee	481	+4	13				
Richmond	413	+5	16				
Carroll	383	+12	14				
Sumter	383	+2	28				
Habersham	343	+23	8				
Douglas	336	+12	11				
Forsyth	329	+25	10				
Lee	327	+7	20				
Bartow	324	+6	31				
Muscogee	320	+10	7				
Mitchell	318	+4	31				
Bibb	317	+5	10				
Houston	237	+12	14				
Chatham	230	+1	9				
Baldwin	229	+6	8				
Upson	225	+8	18				
Unknown	651		0				

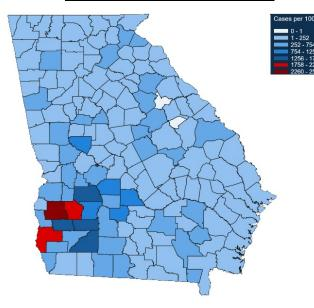
Based on patient county of residence when known

Number in red indicates increase in cases

Changes in RED

Cumulative Cases							
Positives Fatalities							
Georgia	28,215	1,172					
U.S.	1,115,848	65,244					
World	3,386,519	240,654					

COVID-19 Confirmed Case Rate per 100,000 persons by County



COVID-19 cases positive counties: 157

Situation Report # 048

Hot Topic

Georgia DPH Seeking Contact Tracers

The Georgia Department of Public Health (DPH) is seeking Contact Tracers to support the Department of Public Health and Local Boards of Health to perform COVID-19 contact tracing.

DPH will hire, train and supervise a team of community contact tracing staff across Georgia. The aim will be to call each person diagnosed with COVID-19, gather their contacts, and proceed to call every contact in Georgia. This will fortify efforts to control the pandemic in Georgia.

For more information and to apply, visit: https://www.governmentjobs.com/careers/georg iadph/jobs/2772139/georgia-contact-tracer-coronavirus-response?sort=PostingDate%7CDes cending&pagetype=jobOpportunitiesJobs.

Fatality Statistics

Median age: **75**

Age Range: **11 – 106 years**

Sex: Male 620 Female 551 (1 unknown)

<u>Reference</u>

www.DolNeedaCOVID19Test.com

www.dph.georgia.gov

www.gema.ga.gov

www.cdc.gov

www.coronavirus.gov

www.gadoe.org

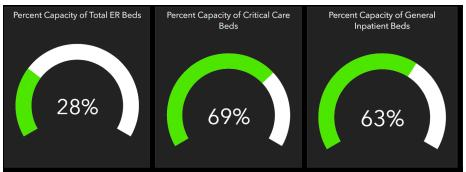
COVID-19 Hotline

^{*} Change within the past 24 hours

^{**}Current Confirmed COVID Hospitalization: 1,440

^{**}Does not include persons under investigation for COVID

G



Medical Facility Essential Elements

		ER Beds		Crit	ical Ca Beds	are	Gen	eral Inpa Beds	tient
	Сар	Use	Avail	Сар	Use	Avail	Сар	Use	Avail
Region A	133	23	110	47	24	23	461	167	294
Region B	185	28	157	156	98	58	706	435	271
Region C	210	48	162	191	110	81	837	564	273
Region D	991	398	593	1,249	848	401	4,643	2,824	1,819
Region E	142	33	109	70	58	12	633	449	184
Region F	304	92	212	228	192	36	1,491	1,146	351
Region G	231	40	191	182	107	75	1,291	824	467
Region H	90	15	75	37	33	4	254	138	116
Region I	142	50	92	112	85	27	764	447	317
Region J	301	48	253	204	140	64	1,004	638	366
Region K	161	39	122	163	98	65	778	505	273
Region L	107	28	79	74	63	11	481	265	216
Region M	84	13	71	60	37	23	325	166	159
Region N	251	76	175	265	216	49	1,151	839	312



Published May 3, 2020 2:45 pm

Most Impacted Counties						
Counties	Cases	*Change	Fatalities			
Fulton	2,973	49	122			
DeKalb	2,180	47	52			
Gwinnett	1,970	50	58			
Cobb	1,762	13	96			
Hall	1,695	58	22			
Dougherty	1,534	0	124			
Clayton	786	9	33			
Henry	517	7	13			
Cherokee	488	7	13			
Richmond	416	3	16			
Sumter	388	5	28			
Carroll	384	1	14			
Habersham	343	0	8			
Douglas	340	4	11			
Forsyth	332	3	10			
Lee	328	1	20			
Bartow	324	0	31			
Muscogee	323	3	7			
Bibb	321	4	11			
Mitchell	319	1	31			
Houston	237	0	14			
Chatham	233	3	9			
Baldwin	231	2	8			
Upson	228	3	19			
Unknown	681		0			

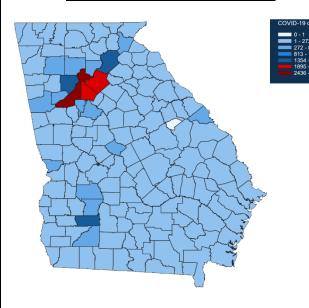
Based on patient county of residence when known

Number in red indicates increase in cases

Changes in RED

<u>Cumulative Cases</u>							
Positives Fatalities							
Georgia	28,602	1,177					
U.S.	1,138,690	66,570					
World	3,462,682	244,320					

COVID-19 Confirmed Case Rate per 100,000 persons by County



COVID-19 cases positive counties: 158

Situation Report # 049

Hot Topic

Department of Public Health Antibody Testing

The Georgia Department of Public Health, Fulton County Board of Health and DeKalb County Board of Health are working with the CDC to learn more about the spread of COVID-19 in the community. Tomorrow, May 4, will be the last day teams are visiting randomly selected homes in DeKalb and Fulton to ask residents questions about their health and collect blood samples for an antibody test. The antibody test is not meant to diagnose whether a person has COVID-19 now. Participation is voluntary.

For more information, visit https://dph.georgia.gov/covid-19-antibody-testing.

Fatality Statistics

Median age: **75**

Age Range: 22 – 106 years Sex: Male 624 Female 553

<u>Reference</u>

www. DoINeeda COVID 19 Test. com

www.dph.georgia.gov www.gema.ga.gov

www.cdc.gov

www.coronavirus.gov

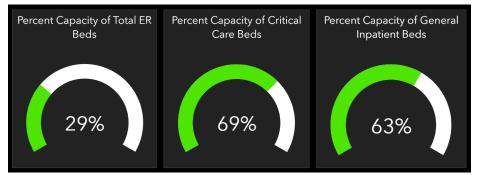
www.gadoe.org

COVID-19 Hotline

^{*} Change within the past 24 hours

^{**}Current Confirmed COVID Hospitalization: 1,410

^{**}Does not include persons under investigation for COVID



Medical Facility Essential Elements

	ER Beds		Critical Care Beds		General Inpatient Beds				
	Сар	Use	Avail	Сар	Use	Avail	Сар	Use	Avail
Region A	133	27	106	47	25	22	467	173	294
Region B	185	33	152	156	88	68	706	471	235
Region C	210	46	164	191	106	85	837	527	310
Region D	991	405	586	1,243	840	403	4,638	2,780	1,858
Region E	142	40	102	70	57	13	633	439	194
Region F	304	105	199	228	189	39	1,491	1,166	325
Region G	231	40	191	182	110	72	1,291	800	491
Region H	90	19	71	40	36	4	260	150	110
Region I	142	48	94	112	87	25	764	425	339
Region J	301	62	239	204	145	59	1,004	613	391
Region K	161	30	131	163	94	69	700	424	276
Region L	107	28	79	76	57	19	481	268	213
Region M	84	8	76	60	42	18	325	158	167
Region N	251	86	165	269	209	60	1,158	847	311



Published May 4, 2020 1:15 pm

Most Impacted Counties							
Counties	Cases	*Change	Fatalities				
Fulton	3,051	78	127				
DeKalb	2,245	65	57				
Gwinnett	2,039	69	60				
Cobb	1,818	56	98				
Hall	1,718	23	23				
Dougherty	1,545	11	125				
Clayton	802	16	33				
Henry	529	12	13				
Cherokee	500	12	13				
Richmond	422	6	16				
Carroll	389	5	15				
Sumter	389	1	28				
Habersham	349	6	9				
Douglas	342	2	11				
Forsyth	336	4	10				
Muscogee	336	13	7				
Bibb	334	13	12				
Bartow	328	4	31				
Lee	328	0	20				
Mitchell	319	0	31				
Houston	247	10	14				
Upson	242	14	19				
Chatham	241	8	9				
Baldwin	238	7	8				
Unknown	700		1				

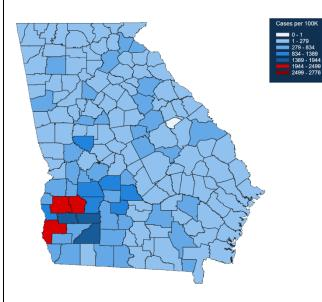
Based on patient county of residence when known

Number in red indicates increase in cases

Changes in RED

<u>Cumulative Cases</u>						
Positives Fatalities						
Georgia	29,177	1,211				
U.S.	1,161,805	67,798				
World	3,534,544	248,164				

COVID-19 Confirmed Case Rate per 100,000 persons by County



COVID-19 cases positive counties: 158

**Current Confirmed COVID Hospitalization: 1,377

*** Pulled from DPH's 12:25 p.m. Status Report

Situation Report # 050

Hot Topic

SBA to Make Economic Injury Disaster Loans Available to U.S. Agricultural Businesses Impacted by COVID-19 Pandemic

Agricultural businesses are now eligible for Small Business Administration's Economic Injury Disaster Loan and EIDL Advance programs. SBA's EIDL portal will reopen today as a result of funding authorized by Congress through the Paycheck Protection Program and Healthcare Enhancement Act. The legislation provides additional funding for farmers and ranchers and certain other agricultural businesses affected by the Coronavirus (COVID-19) pandemic.

For more information, visit

https://www.sba.gov/about-sba/sbanewsroom/press-releases-media-advisories/sbamake-economic-injury-disaster-loans-available-usagricultural-businesses-impacted-covid-19

Fatality Statistics

Median age: 75

Age Range: 22 – 106 years

Sex: Male 643 Female 567 (Unknown: 1)

<u>Reference</u>

www. DoINeeda COVID 19 Test. com

www.dph.georgia.gov

www.gema.ga.gov

www.cdc.gov

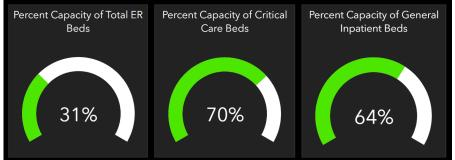
www.coronavirus.gov

www.gadoe.org

COVID-19 Hotline

^{*} Change within the past 24 hours

^{**}Does not include persons under investigation for COVID



Medical Facility Essential Elements

	ER Beds		Crit	Critical Care Beds		General Inpatient Beds			
	Сар	Use	Avail	Сар	Use	Avail	Сар	Use	Avail
Region A	133	33	100	47	27	20	467	195	272
Region B	185	47	138	156	92	64	704	417	287
Region C	210	60	150	191	109	82	837	528	309
Region D	979	406	573	1,236	838	298	4,786	2,941	1,845
Region E	142	29	113	70	58	12	633	447	186
Region F	304	102	202	230	193	37	1,491	1,128	363
Region G	231	60	171	182	108	74	1,291	817	474
Region H	90	13	77	39	36	3	270	160	110
Region I	142	57	85	105	87	18	764	434	330
Region J	301	73	228	204	169	35	1,004	664	340
Region K	161	33	128	163	97	66	702	438	264
Region L	107	17	90	74	57	17	481	290	191
Region M	84	25	59	60	36	24	325	179	146
Region N	251	79	172	271	210	61	1,170	848	322



Published May 5, 2020 2:15 pm

Most Impacted Counties						
Counties	Cases	*Change	Fatalities			
Fulton	3,084	+33	129			
DeKalb	2,260	+15	58			
Gwinnett	2,078	+39	76			
Cobb	1,866	+48	101			
Hall	1,818	+100	23			
Dougherty	1,547	+2	126			
Clayton	806	+4	32			
Henry	527	(2)	14			
Cherokee	513	+13	14			
Richmond	425	+3	15			
Sumter	391	+2	29			
Carroll	386	(3)	15			
Habersham	357	+8	9			
Douglas	352	+10	11			
Bibb	349	+15	12			
Bartow	348	+20	31			
Forsyth	346	+10	10			
Muscogee	334	(2)	8			
Lee	330	+2	21			
Mitchell	330	+11	33			
Houston	264	+17	14			
Chatham	257	+16	10			
Baldwin	243	+5	9			
Coweta	242	+29	4			
Unknown	704		3			

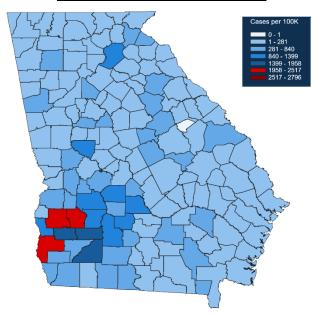
Based on patient county of residence when known

Number in red indicates increase in cases

Changes in RED

Cumulative Cases						
Positives Fatalities						
Georgia	29,642	1,272				
U.S.	1,192,119	70,115				
World	3,628,824	254,430				

COVID-19 Confirmed Case Rate per 100,000 persons by County



COVID-19 cases positive counties: 158

**Current Confirmed COVID Hospitalization: 1,343

**Does not include persons under investigation for COVID

*** Pulled from DPH's 12:25 p.m. Status Report

Situation Report # 051

Hot Topic

Temporary Medical Facility at Phoebe **Putney Memorial Hospital**

This morning, Governor Brian Kemp toured a temporary medical facility in Albany, Dougherty County, Georgia. The facility is expected to be operational on Wednesday, May 6.

Dougherty County is one of the areas hit hardest by COVID-19. The 24-bed facility will treat patients in Dougherty County and overflow patients from the surrounding area.

Governor Kemp stated that this facility will not only be used for COVID-19 response, but will also serve as a valuable resource for future incidents in the State of Georgia.

Fatality Statistics

Median age: 75

Age Range: **22 – 106 years**

Sex: Male 673 Female 598 (Unknown: 1)

Reference

www.DoINeedaCOVID19Test.com

www.dph.georgia.gov

www.gema.ga.gov

www.cdc.gov

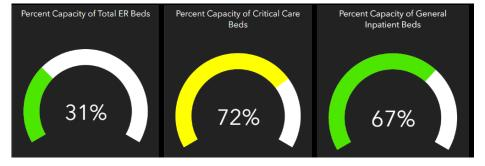
www.coronavirus.gov

www.gadoe.org

COVID-19 Hotline

^{*} Change within the past 24 hours

G M



Medical Facility Essential Elements

	ER Beds			ical Ca Beds	are	General Inpatient Beds			
	Сар	Use	Avail	Сар	Use	Avail	Сар	Use	Avail
Region A	133	32	101	47	30	17	467	173	294
Region B	185	27	158	156	100	56	687	514	173
Region C	210	54	156	191	122	69	837	628	209
Region D	979	413	566	1,237	872	365	4,798	3,136	1,662
Region E	142	27	115	70	57	13	633	458	175
Region F	304	103	201	230	187	43	1,490	1,174	316
Region G	231	54	177	182	125	57	1,291	842	449
Region H	90	20	70	40	34	6	270	154	116
Region I	142	41	101	105	91	14	764	460	304
Region J	301	103	198	204	155	49	1,004	696	308
Region K	161	45	116	163	93	70	702	465	237
Region L	107	14	93	74	61	13	481	286	195
Region M	84	16	68	60	38	22	325	187	138
Region N	251	87	164	242	204	38	1,186	903	283



Published May 6, 2020 1:05 pm

Most Impacted Counties							
Counties	Cases	*Change	Fatalities				
Fulton	3,242	+158	130				
Dekalb	2,354	+94	59				
Gwinnett	2,207	+129	79				
Cobb	1,988	+122	101				
Hall	1,885	+67	27				
Dougherty	1,556	+9	126				
Clayton	844	+38	33				
Cherokee	546	+33	16				
Henry	542	+15	14				
Richmond	428	+3	15				
Carroll	390	+4	15				
Sumter	385	(6)	29				
Habersham	372	+15	13				
Bibb	366	+17	14				
Bartow	356	+8	31				
Douglas	354	+2	11				
Forsyth	354	+8	10				
Muscogee	345	+11	9				
Lee	333	+3	22				
Mitchell	333	+3	33				
Chatham	282	+25	12				
Houston	272	+8	14				
Baldwin	263	+20	10				
Coweta	245	+3	4				
Unknown	535		0				

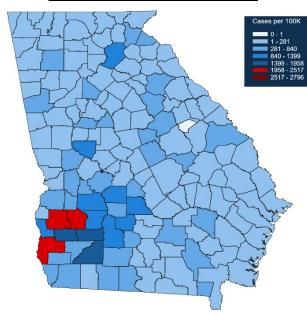
Based on patient county of residence when known

Number in red indicates increase in cases

Changes in RED

<u>Cumulative Cases</u>						
Positives Fatalities						
Georgia	30,602	1,306				
U.S.	1,210,822	71,463				
World	3,709,800	259,695				

COVID-19 Confirmed Case Rate per 100,000 persons by County



COVID-19 cases positive counties: 158

**Current Confirmed COVID Hospitalization: 1,339

**Does not include persons under investigation for COVID

*** Pulled from DPH's 12:25 p.m. Status Report

Situation Report # 052

Hot Topic

GEMA/HS & DPH Distribute Largest PPE Shipment to Date

Governor Brian P. Kemp announced that the Georgia Emergency Management and Homeland Security Agency (GEMA/HS) and the Georgia Department of Public Health (DPH) distributed the largest shipment of personal protective equipment (PPE) to date.

More than 600 orders, equaling 150 pallets of PPE and supplies, left the DPH warehouse bound for hospitals, healthcare facilities, and test sites throughout the State. Additionally, the team delivered four urgent PPE resupplies to the Georgia Department of Agriculture, the CVS Test Site at Georgia Tech, and the Georgia Department of Corrections. The shipment yesterday totaled 38,420 face shields, 423,000 gloves, 432,150 surgical masks, and 81,120 coveralls to frontline healthcare workers.

Fatality Statistics

Median age: **75**

Age Range: **22 – 106 years**Sex: Male **688** Female **618**

References

www. DoINeeda COVID 19 Test. com

www.dph.georgia.gov

www.gema.ga.gov

www.cdc.gov

www.coronavirus.gov

www.gadoe.org

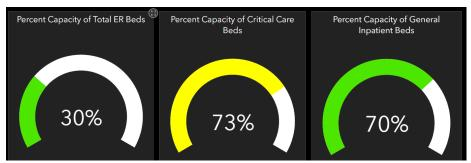
COVID-19 Hotline

(844) 442-2681

COVID2019 SITREP-V7

^{*} Change within the past 24 hours

G



Medical Facility Essential Elements

	ER Beds		Critical Care Beds			General Inpatient Beds			
	Сар	Use	Avail	Сар	Use	Avail	Сар	Use	Avail
Region A	133	17	116	47	34	13	467	173	294
Region B	185	17	168	156	98	58	687	521	166
Region C	210	43	167	191	121	70	837	639	198
Region D	1,007	430	577	1,239	886	353	4,804	3,271	1,533
Region E	142	25	117	70	49	21	633	472	161
Region F	304	80	224	230	203	27	1,490	1,204	286
Region G	231	56	175	182	139	43	1,291	866	425
Region H	90	16	74	40	31	9	264	164	100
Region I	142	45	97	105	93	12	764	494	270
Region J	301	85	216	204	153	51	1,004	702	302
Region K	161	48	113	163	99	64	748	476	272
Region L	107	32	75	74	62	12	481	293	188
Region M	84	15	69	60	36	24	325	194	131
Region N	251	79	172	232	195	37	1,195	954	241



Published May 7, 2020 12:59 pm

Most Impacted Counties							
Counties	Cases	*Change	Fatalities				
Fulton	3,250	+8	137				
Dekalb	2,391	+37	61				
Gwinnett	2,236	+29	82				
Cobb	2,011	+23	107				
Hall	1,933	+48	27				
Dougherty	1,555	(1)	126				
Clayton	876	+32	33				
Cherokee	554	+8	16				
Henry	551	+9	14				
Richmond	430	+2	15				
Carroll	389	(1)	15				
Sumter	387	+2	29				
Habersham	379	+7	12				
Bibb	368	+2	14				
Douglas	365	+11	11				
Bartow	359	+3	32				
Forsyth	359	+5	10				
Muscogee	350	+5	12				
Lee	338	+5	22				
Mitchell	338	+5	31				
Chatham	283	+1	12				
Houston	281	+9	14				
Baldwin	265	+2	10				
Coweta	248	+3	4				
Unknown	833		0				

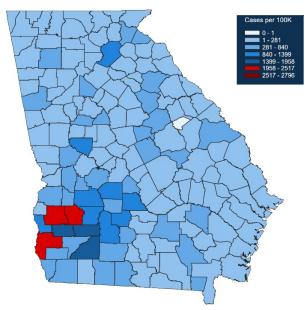
Based on patient county of residence when known

Number in red indicates increase in cases

Changes in RED

<u>Cumulative Cases</u>						
Positives Fatalities						
Georgia	31,309	1,336				
U.S.	1,231,992	73,573				
World	3,784,085	264,679				

COVID-19 Confirmed Case Rate per 100,000 persons by County



Counties with COVID-19 Cases: 158

*Current Confirmed COVID-19 Hospitalizations: 1,309

**Does not include persons under investigation for COVID-19

*** Pulled from DPH's 12:25 p.m. Status Report

Situation Report # 053

Hot Topic

Gov. Kemp, DPH, GEMA/HS, Georgia Guard, and Augusta University President to Update Georgians on COVID-19

Governor Brian P. Kemp, Georgia Department of Public Health Commissioner Dr. Kathleen Toomey, Georgia Emergency Management and Homeland Security Agency Director Homer Bryson, Georgia National Guard Adjutant General Tom Carden, and Augusta University President Dr. Brooks Keel will give a briefing on COVID-19 on Thursday, May 7 at 3:30 p.m. Watch online on Governor Kemp's Facebook page or at the link below.

https://www.gpb.org/coronavirus

Fatality Statistics

Median Age: 75

Age Range: 22 – 106 years Sex: Male 705 Female 631

References

www.DoINeedaCOVID19Test.com

www.dph.georgia.gov

www.gema.ga.gov

www.cdc.gov

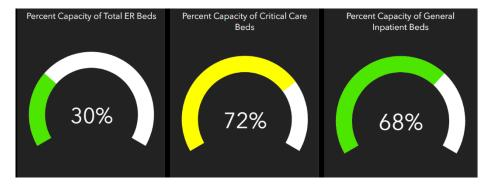
www.coronavirus.gov

www.gadoe.org

COVID-19 Hotline

^{*} Change within the past 24 hours

G



Medical Facility Essential Elements

	ER Beds		Critical Care Beds			General Inpatient Beds			
	Сар	Use	Avail	Сар	Use	Avail	Сар	Use	Avail
Region A	133	28	105	47	32	15	467	177	290
Region B	185	22	163	156	99	57	889	531	358
Region C	210	53	157	191	114	77	837	608	229
Region D	1,007	375	632	1,239	846	393	4,799	3,267	1,532
Region E	142	25	117	70	54	16	633	463	170
Region F	304	93	211	230	202	28	1,493	1,181	300
Region G	231	65	166	182	141	41	1,291	877	414
Region H	90	14	76	40	35	5	273	166	107
Region I	142	35	107	105	89	16	777	495	282
Region J	301	92	209	204	160	44	1,004	708	296
Region K	161	54	107	151	104	47	722	486	236
Region L	107	30	77	74	56	18	481	260	221
Region M	84	19	65	60	32	28	325	180	145
Region N	251	87	164	232	193	39	1,254	939	315



Published May 8, 2020 1:05 pm

Most Impacted Counties							
Counties	Cases	*Change	Fatalities				
Fulton	3,302	+52	137				
Dekalb	2,435	+44	62				
Gwinnett	2,318	+82	85				
Cobb	2,062	+51	109				
Hall	1,993	+60	27				
Dougherty	1,572	+17	126				
Clayton	883	+7	34				
Cherokee	578	+24	17				
Henry	564	+13	14				
Richmond	438	+8	15				
Sumter	391	+4	29				
Carroll	389	0	16				
Habersham	385	+6	16				
Bibb	381	+13	14				
Douglas	380	+15	11				
Forsyth	364	+5	10				
Bartow	360	+1	31				
Muscogee	356	+6	12				
Mitchell	340	+2	31				
Lee	339	+1	22				
Chatham	291	+8	12				
Houston	281	0	15				
Baldwin	270	+5	10				
Coweta	259	+11	4				
Unknown	852		0				

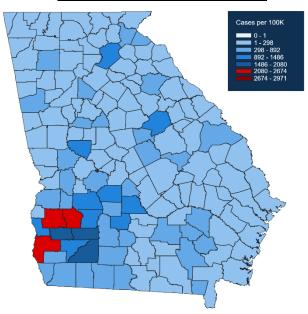
Based on patient county of residence when known

Number in red indicates increase in cases

Changes in RED

Cumulative Cases						
Positives Fatalities						
Georgia	32,016	1,357				
U.S.	1,263,052	75,852				
World	270,537					

COVID-19 Confirmed Case Rate per 100,000 persons by County



Counties with COVID-19 Cases: 159

*Current Confirmed COVID-19 Hospitalizations: 1,227

**Does not include persons under investigation for COVID-19

*** Pulled from DPH's 12:25 p.m. Status Report

Situation Report # 054

Hot Topic

COVID-19 Testing Available For All Georgians!

Effective **immediately**, testing is available to all Georgians who request it, whether they have symptoms or not. There are more than 65 specimen point of collection sites (SPOC) throughout the state, with an additional 30 mobile SPOCs. Locations and hours vary daily.

Individuals wanting to be tested can contact any Georgia public health department to schedule an appointment at a SPOC location convenient to them. Contact information for local health departments can be found on the DPH homepage at https://dph.georgia.gov/.

Fatality Statistics

Median Age: 75

Age Range: **22 – 106 years** Sex: Male **717** Female **640**

References

www.DoINeedaCOVID19Test.com

www.dph.georgia.gov

www.gema.ga.gov

www.cdc.gov

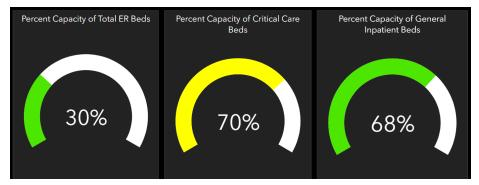
www.coronavirus.gov

www.gadoe.org

COVID-19 Hotline

^{*} Change within the past 24 hours

G



Medical Facility Essential Elements

	ER Beds			Critical Care Beds			General Inpatient Beds		
	Сар	Use	Avail	Сар	Use	Avail	Сар	Use	Avail
Region A	133	26	107	47	23	24	467	173	294
Region B	185	87	98	156	97	59	750	477	273
Region C	210	51	159	191	101	90	837	624	213
Region D	1,007	393	614	1,234	847	387	4,796	3,254	1,542
Region E	142	28	114	70	51	19	633	455	178
Region F	304	91	213	230	197	33	1,493	1,165	328
Region G	231	66	165	182	137	45	1,291	856	435
Region H	90	19	71	40	30	10	282	180	102
Region I	142	38	104	105	81	24	777	467	310
Region J	301	82	219	204	145	59	1,014	718	296
Region K	161	31	130	151	95	56	741	505	236
Region L	107	13	94	74	57	17	481	283	198
Region M	84	13	71	60	40	20	325	176	149
Region N	251	72	179	232	188	44	1,250	926	324



Published May 9, 2020 12:57 pm

Most Impacted Counties								
Counties	Cases	*Change	Fatalities					
Fulton	3,381	+79	144					
Dekalb	2,485	+50	69					
Gwinnett	2,398	+80	87					
Cobb	2,109	+47	114					
Hall	2,002	+9	28					
Dougherty	1,586	+14	126					
Clayton	901	+18	34					
Cherokee	593	+15	17					
Henry	590	+26	14					
Richmond	444	+6	16					
Douglas	399	+19	11					
Sumter	398	+7	32					
Carroll	393	+4	17					
Habersham	386	+1	16					
Bibb	367	(14)	15					
Forsyth	366	+2	10					
Muscogee	364	+8	12					
Bartow	361	+1	31					
Mitchell	344	+4	31					
Lee	339	0	22					
Chatham	297	+6	12					
Houston	285	+4	15					
Baldwin	270	0	12					
Coweta	261	+2	4					
Unknown	767		0					

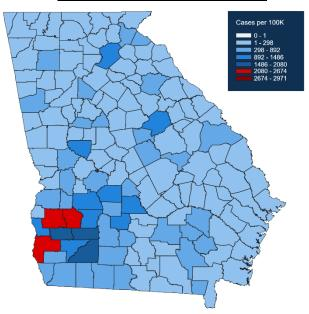
Based on patient county of residence when known

Number in red indicates increase in cases

Changes in RED

Cumulative Cases							
Positives Fatalities							
Georgia	32,504	1,400					
U.S.	1,288,569	77,344					
World 3,974,036 276,007							

COVID-19 Confirmed Case Rate per 100,000 persons by County



Counties with COVID-19 Cases: 159

*Current Confirmed COVID-19 Hospitalizations: 1,179

**Does not include persons under investigation for COVID-19

*** Pulled from DPH's 12:25 p.m. Status Report

Situation Report # 055

Hot Topic

COVID-19 Testing Available For All Georgians!

Effective **immediately**, testing is available to all Georgians who request it, whether they have symptoms or not. There are more than 65 specimen point of collection sites (SPOC) throughout the state, with an additional 30 mobile SPOCs. Locations and hours vary daily.

Individuals wanting to be tested can contact any Georgia public health department to schedule an appointment at a SPOC location convenient to them. Contact information for local health departments can be found on the DPH homepage at https://dph.georgia.gov/.

Fatality Statistics

Median Age: 75

Age Range: 22 – 106 years Sex: Male 742 Female 658

References

www.DoINeedaCOVID19Test.com

www.dph.georgia.gov

www.gema.ga.gov

www.cdc.gov

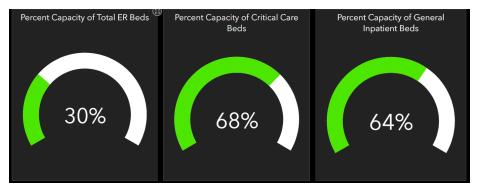
www.coronavirus.gov

www.gadoe.org

COVID-19 Hotline

^{*} Change within the past 24 hours

RCH Regions



Medical Facility Essential Elements

		ER Beds		Crit	Critical Care Beds			General Inpatient Beds		
	Сар	Use	Avail	Сар	Use	Avail	Сар	Use	Avail	
Region A	133	23	110	47	28	19	467	128	339	
Region B	185	86	99	156	105	51	746	460	286	
Region C	210	52	158	191	100	91	837	602	235	
Region D	1,007	401	606	1,235	838	397	4,787	3,138	1,649	
Region E	142	28	114	70	52	18	633	434	199	
Region F	304	75	229	230	197	33	1,496	1,111	385	
Region G	231	66	165	182	116	66	1,291	801	490	
Region H	90	24	66	40	30	10	272	139	133	
Region I	142	60	82	105	81	24	777	438	339	
Region J	301	68	233	204	148	56	1,014	673	341	
Region K	161	33	128	163	96	67	741	450	291	
Region L	107	24	83	74	55	19	481	264	217	
Region M	84	8	76	60	27	33	325	168	157	
Region N	251	42	209	232	173	59	1,260	910	350	

Cap – Capacity Use – In Use Avail – Availability



Published May 10, 2020 1:05 pm

Most Impacted Counties								
Counties	Cases	*Change	Fatalities					
Fulton	3,466	85	144					
DeKalb	2,513	28	69					
Gwinnett	2,440	42	87					
Cobb	2,151	42	117					
Hall	2,009	7	28					
Dougherty	1,589	3	126					
Clayton	923	22	34					
Henry	603	13	14					
Cherokee	597	4	17					
Richmond	445	1	16					
Douglas	402	3	11					
Sumter	400	2	32					
Carroll	393	0	17					
Forsyth	386	20	10					
Habersham	386	0	16					
Bibb	367	0	15					
Muscogee	366	2	12					
Bartow	364	3	31					
Mitchell	350	6	31					
Lee	339	0	22					
Chatham	301	4	12					
Houston	285	0	15					
Coweta	274	13	4					
Baldwin	272	2	12					
Unknown	751		1					

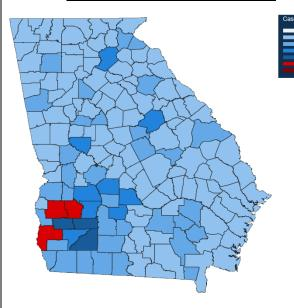
Based on patient county of residence when known

Number in red indicates increase in cases

Changes in RED

<u>Cumulative Cases</u>							
Positives Fatalities							
Georgia	32,976	1,404					
U.S.	1,311,923	78,855					
World	4,053,701	279,892					

COVID-19 Confirmed Case Rate per 100,000 persons by County



Counties with COVID-19 Cases: 159

*Current Confirmed COVID-19 Hospitalizations: 1,144

**Does not include persons under investigation for COVID-19

*** Pulled from DPH's 12:25 p.m. Status Report

Situation Report # 056

Hot Topic

COVID-19 Testing Available For All Georgians

Testing is available to all Georgians who request it, regardless of whether or not they have symptoms. There are more than 65 Specimen Point of Collection Sites (SPOC) throughout the state, with an additional 30 mobile SPOCs. Locations and hours vary daily.

Individuals wanting to be tested can contact any Georgia Public Health Department to schedule an appointment at a SPOC location convenient to them. For more information on testing locations, visit: https://dph.georgia.gov/locations/covid-19-testing-site

Fatality Statistics

Median Age: 75

Age Range: 22 - 106 years

Sex: Male 743 Female 659 (Unknown: 2)

References

www.DoINeedaCOVID19Test.com

www.dph.georgia.gov

www.gema.ga.gov

www.cdc.gov

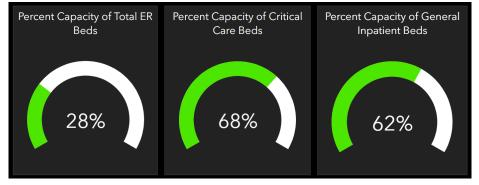
www.coronavirus.gov

www.gadoe.org

COVID-19 Hotline

^{*} Change within the past 24 hours

RCH Regions



Medical Facility Essential Elements

		ER Beds		Crit	Critical Care Beds			General Inpatient Beds		
	Сар	Use	Avail	Сар	Use	Avail	Сар	Use	Avail	
Region A	133	26	107	47	23	24	467	133	334	
Region B	185	58	127	156	106	50	746	439	307	
Region C	210	46	164	191	89	102	837	556	281	
Region D	1,007	379	628	1,229	834	395	4,784	3,022	1,762	
Region E	142	40	102	70	53	17	633	423	210	
Region F	304	74	230	230	193	37	1,496	1,070	426	
Region G	231	63	168	182	114	68	1,291	818	473	
Region H	90	20	70	40	30	10	273	129	144	
Region I	142	62	80	105	76	29	777	405	372	
Region J	301	62	239	202	150	52	986	640	346	
Region K	161	30	131	163	86	77	741	464	277	
Region L	107	18	89	74	52	22	481	248	233	
Region M	84	16	68	60	26	34	325	164	161	
Region N	251	50	201	232	176	56	1,278	844	434	

Cap – Capacity Use – In Use Avail – Availability



Published May 11, 2020 2:48 pm

Changes are in RED

Situation Report #057

Most Impacted Counties

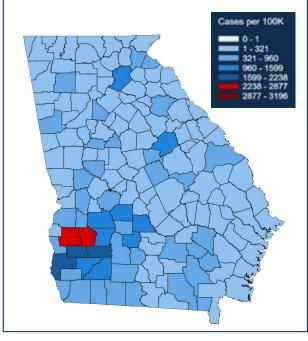
Counties	Cases	*Change	Fatalities
Fulton	3516	50	145
DeKalb	2544	31	71
Gwinnett	2457	17	92
Cobb	2176	25	118
Hall	2026	17	29
Dougherty	1597	8	128
Clayton	933	10	34
Cherokee	609	12	18
Henry	605	2	14
Richmond	446	1	16
Douglas	417	15	11
Sumter	400	0	33
Carroll	395	2	18
Forsyth	391	5	10
Habersham	386	0	16
Muscogee	374	8	14
Bibb	367	0	15
Bartow	363	(1)	33
Mitchell	352	2	32
Lee	340	1	22
Chatham	304	3	12
Houston	285	0	15
Coweta	278	4	4
Baldwin	272	0	13
Unknown	978		2

Based on patient county of residence when known

Cumulative Cases

	Positives	Fatalities
Georgia	33,927	1,441
U.S.	1,337,541	79,825
World	4,148,034	284,124

COVID-19 Confirmed Case Rate per 100,000 persons by County



^{*}Current Confirmed COVID-19 Hospitalizations: 1,133

Hot Topic

Gov. Kemp, DPH, GEMA/HS and Georgia Guard to Update Georgians on COVID-19

Governor Brian P. Kemp, Georgia Department of Public Health Commissioner Dr. Kathleen Toomey, Georgia Emergency Management and Homeland Security Agency Director Homer Bryson and Georgia National Guard Adjutant General Tom Carden will give a briefing on COVID-19 on Tuesday, May 12, at 11:00 a.m. Watch online on Governor Kemp's Facebook page or at the link below.

https://www.gpb.org/coronavirus

Fatality Statistics					
Median Age 75 years old					
Age Range	22 to 106 years old				
Male	758				
Female	681				
Unknown	2				

References

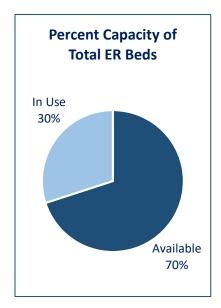
www.DolNeedaCOVID19Test.com
www.dph.georgia.gov
www.gema.ga.gov
www.cdc.gov
www.coronavirus.gov

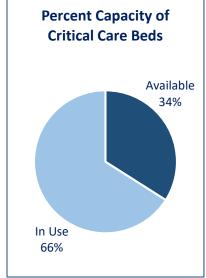
COVID-19 Hotline (844) 442-2681

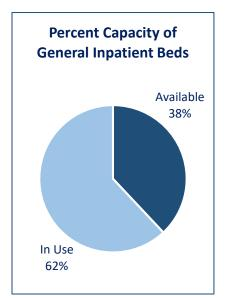
^{*} Change within the past 24 hours Number in red indicates increase in cases

^{***}Does not include persons under investigation for COVID-19

*** Pulled from DPH's 1:00 p.m. Status Report







Adult Ventilator Statistics						
Capacity	2,840					
In Use	871 (31%)					
Availability	1,969 (69%)					

	ER Beds			Critic	al Care I	Beds	General Inpatient Beds		
	Сар	Use	Avail	Сар	Use	Avail	Сар	Use	Avail
Region A	133	30	103	47	26	21	467	175	292
Region B	185	27	158	156	101	55	744	468	276
Region C	210	52	158	191	93	98	797	561	236
Region D	1,007	404	603	1,229	795	434	4,789	2,956	1,833
Region E	142	34	108	70	51	19	633	437	196
Region F	304	73	231	230	204	26	1,496	1,072	424
Region G	231	68	163	182	111	71	1,291	811	480
Region H	90	20	70	40	32	8	272	130	142
Region I	142	38	104	105	76	29	777	382	395
Region J	301	74	227	202	157	45	986	658	328
Region K	161	51	110	163	86	77	741	477	264
Region L	107	26	81	74	52	22	481	263	218
Region M	84	29	55	60	27	33	325	169	156
Region N	251	79	172	232	169	63	1,286	844	442
TOTALS	3,348	1,005	2,343	2,981	1,980	1,001	15,085	9,403	5,682





Published May 12, 2020 1:50 pm

Changes are in RED

Situation Report #057

Most Impacted Counties

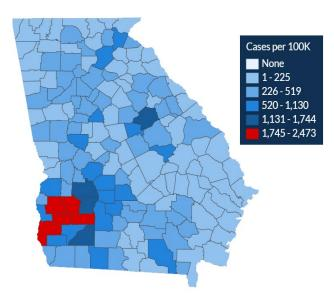
Counties	Cases	*Change	Fatalities
Fulton	3,530	+14	147
DeKalb	2,569	+25	72
Gwinnett	2,492	+35	96
Cobb	2,233	+57	122
Hall	2,051	+25	29
Dougherty	1,610	+13	128
Clayton	947	+14	35
Cherokee	626	+17	18
Henry	614	+9	15
Richmond	456	+10	16
Douglas	417	0	12
Sumter	402	+2	33
Forsyth	398	+7	10
Carroll	397	+2	19
Habersham	387	+1	16
Muscogee	385	+11	15
Bibb	375	+8	15
Bartow	366	+3	33
Mitchell	353	+1	32
Lee	341	+1	22
Chatham	319	+15	13
Houston	287	+2	15
Coweta	280	+2	4
Baldwin	275	+3	12
‡Unknown	1,221		2

[‡]Based on patient county of residence when known

Cumulative Cases

	Positives	Fatalities
Georgia	34,635	1,461
U.S.	1,354,504	81,076
World	4,222,968	288,368

COVID-19 Confirmed Case Rate per 100,000 persons by County



^{*}Current Confirmed COVID-19 Hospitalizations: 1,125

Hot Topic

Gov. Kemp, DPH, GEMA/HS and Georgia Guard to Update Georgians on COVID-19

Governor Brian P. Kemp, Georgia Department of Public Health Commissioner Dr. Kathleen Toomey, Georgia Emergency Management and Homeland Security Agency Director Homer Bryson and Georgia National Guard Adjutant General Tom Carden will give a briefing on COVID-19 today, May 12, at 4:00 p.m. Watch online on Governor Kemp's Facebook page or at the link below.

https://www.gpb.org/coronavirus

Fatality Statistics				
Average Age	73.6 years old			
Age Range	22 to 90+ years old			
Male	771			
Female	690			
Unknown 0				

References

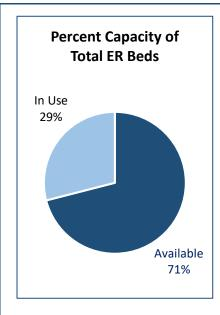
www.DoINeedaCOVID19Test.com
www.dph.georgia.gov
www.gema.ga.gov
www.cdc.gov
www.coronavirus.gov

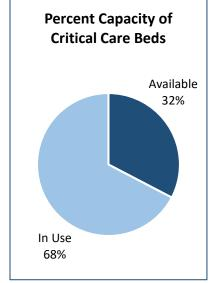
COVID-19 Hotline

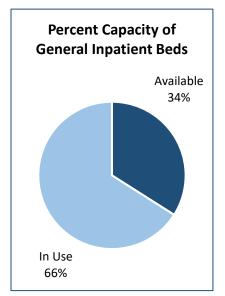
^{*} Change in cases within the past 24 hours Number in red indicates increase in cases

^{***}Does not include persons under investigation for COVID-19

*** Pulled from DPH's 1:00 p.m. Status Report







Adult Ventilator Statistics				
Capacity	2,840			
In Use	884 (31%)			
Availability	1,950 (69%)			

	ı	ER Beds		Critic	al Care E	Beds	Genera	l Inpatien	t Beds
	Сар	Use	Avail	Сар	Use	Avail	Сар	Use	Avail
Region A	133	24	109	47	27	20	467	191	276
Region B	185	24	161	156	98	58	744	499	245
Region C	210	57	153	191	107	84	797	605	192
Region D	1,007	456	551	1,227	817	410	4,791	3,171	1,620
Region E	142	21	121	70	52	18	633	443	190
Region F	304	79	225	230	192	38	1,498	1,137	361
Region G	231	48	183	182	115	67	1,291	857	434
Region H	90	20	70	40	30	10	284	153	131
Region I	142	44	98	102	73	29	777	416	361
Region J	301	50	251	204	162	42	1,014	697	317
Region K	161	40	121	163	86	77	758	486	272
Region L	107	19	88	74	49	25	481	293	188
Region M	84	19	65	60	35	25	325	195	130
Region N	251	86	165	220	170	50	1,273	873	400
TOTALS	3,348	987	2,361	2,966	2,013	953	15,133	10,016	5,117





Published May 13, 2020 3:07 pm

Changes are in RED

Situation Report #058

Most Impacted Counties

	· impac		
Counties	Cases	*Change	Fatalities
Fulton	3606	+76	151
DeKalb	2619	+50	73
Gwinnett	2505	+13	101
Cobb	2266	+33	125
Hall	2068	+17	37
Dougherty	1643	+33	129
Clayton	954	+7	35
Cherokee	651	+25	21
Henry	615	+1	15
Richmond	470	+14	17
Douglas	419	+2	14
Sumter	407	+5	35
Carroll	397	0	19
Habersham	395	+8	15
Muscogee	394	+9	15
Forsyth	391	-7	11
Mitchell	379	+26	32
Bibb	377	+2	14
Bartow	374	+8	34
Lee	343	+2	22
Chatham	333	+14	14
Houston	290	+3	15
Coweta	279	-1	4
Baldwin	278	+3	12
Unknown	1369		0

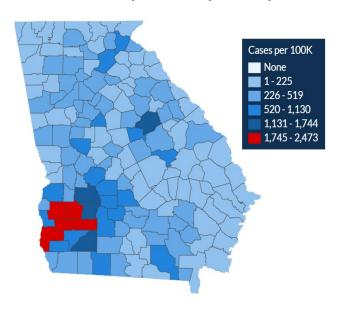
[‡]Based on patient county of residence when known

Number in red indicates increase in cases

Cumulative Cases

	Positives	Fatalities
Georgia	35,332	1,505
U.S.	1,375,949	82,806
World	4,308,055	294,155

COVID-19 Confirmed Case Rate per 100,000 persons by County



^{*}Current Confirmed COVID-19 Hospitalizations: 1,091

Hot Topic

Governor Kemp Announces COVID-19 Policies for Daycare Centers, Summer Camps and More

On May 12, Gov. Brian P. Kemp announced additional steps to be taken in the reopening of Georgia. While social distancing measures and many of the mitigation strategies previously implemented by businesses remain in effect, additional guidance was issued regarding daycare centers, public pools, summer camps and other activities. A full explanation is available in the Governor's Executive Order here:

https://gov.georgia.gov/document/2020-executiveorder/05122001/download

Fatality Statistics				
Average Age 73.3 years old				
Age Range	22 to 90+ years old			
Male	793			
Female	712			

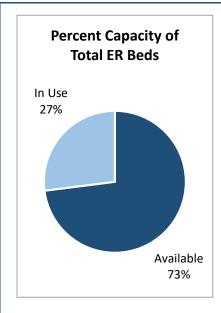
References

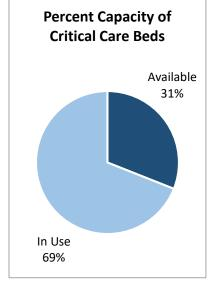
www.DoINeedaCOVID19Test.com www.dph.georgia.gov www.gema.ga.gov www.cdc.gov www.coronavirus.gov

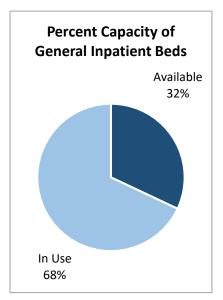
COVID-19 Hotline

^{*}Change in cases within the past 24 hours

^{**}Does not include persons under investigation for COVID-19 *** Pulled from DPH's 1:25 p.m. Status Report







Adult Ventilator Statistics				
Capacity	2,834			
In Use	875 (31%)			
Availability	1,959 (69%)			

	1	ER Beds		Critic	al Care E	Beds	Genera	l Inpatien	t Beds
	Сар	Use	Avail	Сар	Use	Avail	Сар	Use	Avail
Region A	133	22	111	47	24	23	464	199	265
Region B	185	23	162	156	108	48	744	516	228
Region C	210	57	153	191	115	76	797	661	136
Region D	1,007	397	610	1,227	831	396	4,793	3,247	1,546
Region E	142	31	111	70	57	13	633	456	177
Region F	304	66	238	230	198	32	1,500	1,164	336
Region G	231	42	189	182	108	74	1,291	927	364
Region H	90	14	76	40	29	11	282	166	116
Region I	142	35	107	105	78	27	777	444	333
Region J	301	62	239	204	163	41	1,014	722	292
Region K	161	44	117	163	86	77	756	503	253
Region L	107	26	81	74	54	20	481	305	176
Region M	84	13	71	60	29	31	325	206	119
Region N	251	67	184	220	173	47	1,272	823	449
TOTALS	3,348	899	2,449	2,969	2,053	916	15,129	10,339	4,790





Published May 14, 2020 2:00 pm

Changes are in RED

Situation Report #059

Most Impacted Counties

ge Fatalities
158
74
101
128
37
131
34
21
16
17
14
35
15
15
19
11
32
35
14
14
22
16
4
12
0

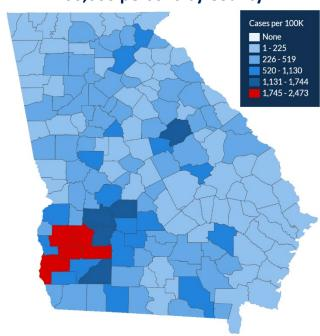
Based on patient county of residence when known *Change in cases within the past 24 hours

Number in red indicates increase in cases

Cumulative Cases

	Positives	Fatalities
Georgia	35,858	1,527
U.S.	1,398,393	84,575
World	4,399,550	299,333

COVID-19 Confirmed Case Rate per 100,000 persons by County



^{*}Current Confirmed COVID-19 Hospitalizations: 1,060

Hot Topic

Exxon Mobil Donates More Than 12,000
Gallons of Hand Sanitizer

GEMA/HS received a donation of 7,260 gallons of hand sanitizer from Exxon Mobil, with another 5,940 expected soon.

The first shipment will be distributed to counties across the state, and the second will assist with the re-opening of state agencies. Thank you to Exxon Mobil and other organizations who have donated resources to help us respond to COVID-19.

Fatality Statistics				
Average Age 73.3 years old				
Age Range	22 to 90+ years old			
Male	807			
Female	720			

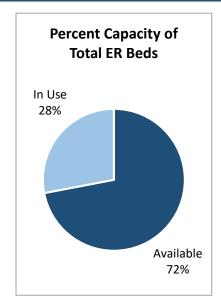
References

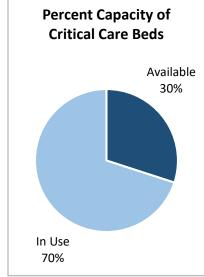
www.DoINeedaCOVID19Test.com
www.dph.georgia.gov
www.gema.ga.gov
www.cdc.gov
www.coronavirus.gov

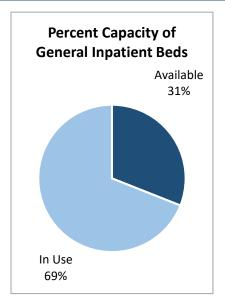
COVID-19 Hotline

^{**}Does not include persons under investigation for COVID-19

*** Pulled from DPH's 1:15 p.m. Status Report

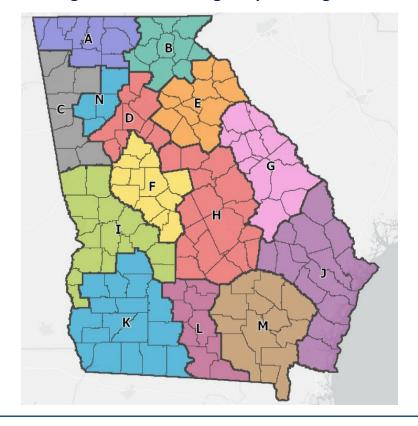






Adult Ventilator Statistics						
Capacity	2,834					
In Use	873 (31%)					
Availability	1,964 (69%)					

	ER Beds			Critic	Critical Care Beds		General Inpatient Beds		
	Сар	Use	Avail	Сар	Use	Avail	Сар	Use	Avail
Region A	133	21	112	47	24	23	464	198	266
Region B	185	54	131	156	106	50	744	575	169
Region C	210	50	160	191	126	65	797	641	156
Region D	1,007	399	608	1,225	844	381	4,795	3,295	1,500
Region E	142	30	112	70	60	10	633	441	192
Region F	304	86	218	230	202	28	1,503	1,185	318
Region G	231	38	193	182	111	71	1,291	905	386
Region H	90	22	68	40	28	12	282	152	130
Region I	142	45	97	105	83	22	777	495	282
Region J	301	62	239	204	166	38	1,014	660	354
Region K	160	39	121	163	83	80	756	513	243
Region L	107	16	91	74	50	24	481	298	183
Region M	84	12	72	60	34	26	325	211	114
Region N	251	72	179	225	165	60	1,267	913	354
TOTALS	3,347	946	2,401	2,972	2,082	819	15,129	10,482	4,647





Published May 15, 2020 2:10 pm

Changes are in RED

Situation Report #060

Most Impacted Counties

Counties	Cases	*Change	Fatalities
Fulton	3,641	+20	159
DeKalb	2,717	+73	75
Gwinnett	2,572	+40	101
Cobb	2,371	+37	131
Hall	2,134	+15	40
Dougherty	1,645	+1	132
Clayton	996	+23	36
Cherokee	693	+26	22
Henry	625	+7	18
Richmond	481	+5	17
Douglas	430	+5	15
Muscogee	418	+13	15
Sumter	412	+1	38
Habersham	408	+8	16
Carroll	403	+4	20
Forsyth	396	+1	11
Mitchell	387	+3	32
Bibb	384	+5	16
Bartow	383	+4	35
Chatham	351	+7	14
Lee	344	+2	23
Houston	311	+18	16
Baldwin	282	+4	12
Coweta	281	+1	4
Unknown	1,806		0

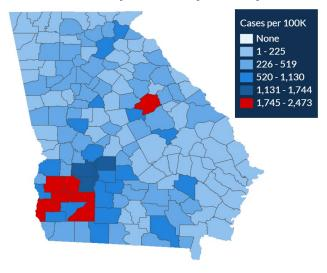
Based on patient county of residence when known *Change in cases within the past 24 hours

Number in red indicates increase in cases

Cumulative Cases

	Positives	Fatalities
Georgia	36,681	1,557
U.S.	1,427,867	86,228
World	4,500,476	304,835

COVID-19 Confirmed Case Rate per 100,000 persons by County



^{*}Current Confirmed COVID-19 Hospitalizations: 1,029

Hot Topic

DPH Implements Contact Tracing to Stop the Spread of COVID-19

Contact tracing is a tool used by Public Health to quickly identify people who have been exposed to an infectious disease (COVID-19, measles, Ebola, TB, STDs) and alert their contacts of their exposure.

The goal of contact tracing is to help prevent the further spread of infection, to identify hotspots of infection, and to protect friends, families and communities from potential infection.

For more information about contact tracing, contact: **dph.georgia.gov** or call **1-866-782-4584**.

Fatality Statistics						
Average Age 73.3 years old						
Age Range	22 to 90+ years old					
Male	826					
Female	731					

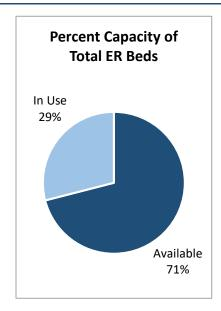
References

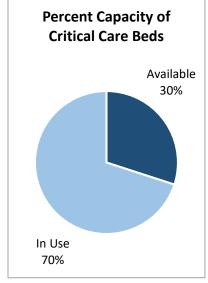
www.DolNeedaCOVID19Test.com
www.dph.georgia.gov
www.gema.ga.gov
www.cdc.gov
www.coronavirus.gov


COVID-19 Hotline

^{**}Does not include persons under investigation for COVID-19

*** Pulled from DPH's 1:15 p.m. Status Report







Adult Ventilator Statistics						
Capacity	2,836					
In Use	872 (31%)					
Availability	1,970 (69%)					

	ER Beds			Critical Care Beds		Beds	General Inpatient Beds		
	Сар	Use	Avail	Сар	Use	Avail	Сар	Use	Avail
Region A	133	27	106	47	25	22	464	193	271
Region B	185	47	138	156	99	57	744	546	198
Region C	210	53	157	191	118	73	797	616	181
Region D	1,007	400	607	1,225	845	380	4,795	3,331	1,464
Region E	142	27	115	70	54	16	633	434	199
Region F	304	85	219	230	196	34	1,501	1,193	308
Region G	231	56	175	182	119	63	1,291	886	405
Region H	90	21	69	38	32	6	267	147	120
Region I	142	36	106	105	86	19	777	472	305
Region J	301	64	237	204	181	23	1,014	716	298
Region K	161	25	136	152	77	75	770	519	251
Region L	107	17	90	76	54	22	481	277	204
Region M	84	27	57	60	34	26	325	208	117
Region N	251	81	170	227	162	65	1,287	954	333
TOTALS	3,348	966	2,382	2,963	2,082	881	15,146	10,492	4,654





Published May 16, 2020 2:10 pm

Changes are in RED

Situation Report #061

Most Impacted Counties

•		
Cases	*Change	Fatalities
3,723	+82	164
2,775	+58	80
2,592	+20	101
2,397	+26	132
2,147	+13	40
1,662	+17	134
1,002	+6	38
699	+6	24
629	+4	18
490	+9	17
436	+6	15
424	+6	15
415	+7	16
415	+3	38
409	+6	20
398	+2	11
392	+8	15
388	+1	32
384	+1	35
356	+5	14
344	0	23
314	+3	16
285	+3	12
284	+3	4
1,826		0
	3,723 2,775 2,592 2,397 2,147 1,662 1,002 699 629 490 436 424 415 415 409 398 392 388 392 388 344 356 344 314 285 284	3,723 +82 2,775 +58 2,592 +20 2,397 +26 2,147 +13 1,662 +17 1,002 +6 699 +6 629 +4 490 +9 436 +6 424 +6 415 +7 415 +3 409 +6 398 +2 392 +8 388 +1 384 +1 356 +5 344 0 314 +3 285 +3 284 +3

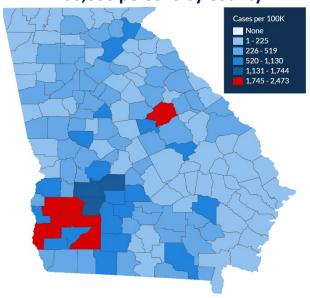
Based on patient county of residence when known *Change in cases within the past 24 hours

Number in red indicates increase in cases

Cumulative Cases

	Positives	Fatalities
Georgia	37,147	1,592
U.S.	1,450,269	87,841
World	4,586,915	309,685

COVID-19 Confirmed Case Rate per 100,000 persons by County



^{*}Current Confirmed COVID-19 Hospitalizations: 1,005

Hot Topic

Over 300,000 COVID-19 Tests Reported to Georgia Department of Public Health

Governor Brian P. Kemp announced that 301,874 COVID-19 tests have been completed and reported to the Georgia Department of Public Health (DPH), as of 5/15/2020. As the state continues to ramp up testing, the number of positive cases will continue to rise; however, with more than 300,000 tests reported to the state, the percent of positive cases in Georgia continues to decrease.

Georgia has tested 2.85 percent of its total population. The state will continue to increase testing to remain on track in the months ahead.

Fatality Statistics						
Average Age	73.3 years old					
Age Range	22 to 90+ years old					
Male	841					
Female	751					

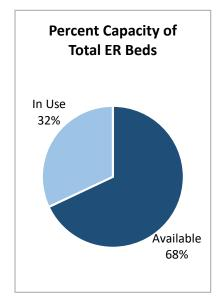
References

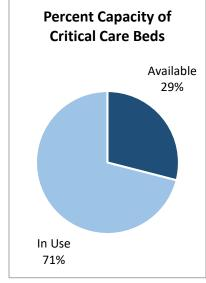
www.DoINeedaCOVID19Test.com www.dph.georgia.gov www.gema.ga.gov www.cdc.gov www.coronavirus.gov

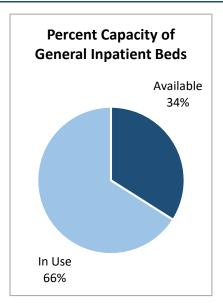
COVID-19 Hotline

^{***}Does not include persons under investigation for COVID-19

*** Pulled from DPH's 1:00 p.m. Status Report







Adult Ventilator Statistics						
Capacity	2,840					
In Use	852 (30%)					
Availability	1,988 (70%)					

	ER Beds			Critic	Critical Care Beds		General Inpatient Beds		
	Сар	Use	Avail	Сар	Use	Avail	Сар	Use	Avail
Region A	133	40	93	47	27	20	464	186	278
Region B	185	69	116	156	100	56	740	477	263
Region C	210	60	150	191	114	77	798	573	225
Region D	1,007	422	585	1,227	873	354	4,789	3,241	1,548
Region E	142	35	107	70	51	19	633	434	199
Region F	304	83	221	230	187	43	1,503	1,085	418
Region G	231	61	170	182	132	50	1,291	863	428
Region H	90	18	72	38	35	3	278	157	121
Region I	142	33	109	105	83	22	777	426	351
Region J	301	74	227	204	166	38	1,014	664	350
Region K	161	40	121	152	78	74	736	493	243
Region L	107	16	91	76	50	26	481	271	210
Region M	84	13	71	60	33	27	325	201	124
Region N	251	93	158	222	174	48	1,266	929	337
TOTALS	3,348	1,057	2,291	2,960	2,103	857	15,095	10,000	5,095





Published May 17, 2020 1:35 pm

Changes are in RED

Situation Report #062

Most Impacted Counties

	•		
Counties	Cases	*Change	Fatalities
Fulton	3761	+38	165
DeKalb	2799	+24	82
Gwinnett	2594	+2	102
Cobb	2406	+9	132
Hall	2152	+5	40
Dougherty	1661	-1	134
Clayton	1008	+6	38
Cherokee	710	+11	24
Henry	630	+1	18
Richmond	490	0	17
Douglas	437	+1	15
Muscogee	424	0	15
Habersham	415	0	16
Sumter	415	0	39
Carroll	408	-1	20
Forsyth	398	0	11
Bibb	396	+4	15
Mitchell	388	0	32
Bartow	385	+1	35
Chatham	355	-1	14
Lee	342	-2	23
Houston	314	0	16
Baldwin	285	0	14
Coweta	284	0	4
Unknown	2,130		0

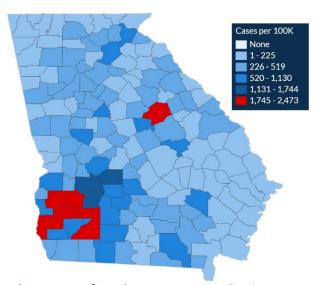
Based on patient county of residence when known *Change in cases within the past 24 hours

Number in red indicates increase in cases

Cumulative Cases

	Positives	Fatalities
Georgia	37,642	1,606
U.S.	1,474,127	88,898
World	4,673,809	312,646

COVID-19 Confirmed Case Rate per 100,000 persons by County



^{*}Current Confirmed COVID-19 Hospitalizations: 1,010

Hot Topic

Over 300,000 COVID-19 Tests Reported to Georgia Department of Public Health

Governor Brian P. Kemp announced that 301,874 COVID-19 tests have been completed and reported to the Georgia Department of Public Health (DPH), as of 5/15/2020. As the state continues to ramp up testing, the number of positive cases will continue to rise; however, with more than 300,000 tests reported to the state, the percent of positive cases in Georgia continues to decrease.

Georgia has tested 2.85 percent of its total population. The state will continue to increase testing to remain on track in the months ahead.

Fatality Statistics						
Average Age	73.2 years old					
Age Range	22 to 90+ years old					
Male	849					
Female	757					

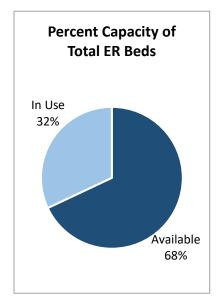
References

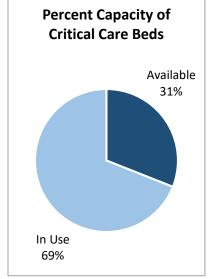
www.DolNeedaCOVID19Test.com
www.dph.georgia.gov
www.gema.ga.gov
www.cdc.gov
www.coronavirus.gov

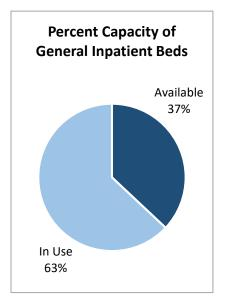
COVID-19 Hotline

^{***}Does not include persons under investigation for COVID-19

*** Pulled from DPH's 1:00 p.m. Status Report







Adult Ventilator Statistics						
Capacity	2,840					
In Use	864 (30%)					
Availability	1,976 (70%)					

	ا	ER Beds		Critic	al Care E	Beds	Genera	l Inpatien	t Beds
	Сар	Use	Avail	Сар	Use	Avail	Сар	Use	Avail
Region A	133	18	115	47	25	22	464	173	291
Region B	185	79	106	156	88	68	740	425	315
Region C	210	64	146	174	102	72	815	571	244
Region D	1,007	445	562	1,223	851	372	4,808	3,074	1,734
Region E	142	38	104	70	55	15	633	433	200
Region F	304	88	216	230	186	44	1,503	1,047	456
Region G	231	64	167	182	120	62	1,291	842	449
Region H	90	28	62	40	22	18	275	164	111
Region I	142	35	107	105	84	21	777	420	357
Region J	301	60	241	204	164	40	1,014	653	361
Region K	161	20	141	152	75	77	770	499	271
Region L	107	21	86	76	45	31	481	254	227
Region M	84	21	63	60	29	31	325	194	131
Region N	251	99	152	222	177	45	1,297	869	428
TOTALS	3,348	1,080	2,268	2,941	2,023	918	15,193	9,618	5,575





Published May 18, 2020 8:27 pm

Changes are in RED

Situation Report #063

Most Impacted Counties

	•		
Counties	Cases	*Change	Fatalities
Fulton	3751	-10	171
DeKalb	2856	+57	85
Gwinnett	2680	+86	104
Cobb	2429	+23	133
Hall	2164	+7	42
Dougherty	1664	+3	135
Clayton	1009	+1	38
Cherokee	723	+12	26
Henry	627	-3	18
Richmond	491	+1	17
Habersham	455	+40	18
Muscogee	440	+16	16
Douglas	434	+3	16
Sumter	419	+4	39
Carroll	408	0	22
Forsyth	405	+7	11
Bibb	397	+1	17
Bartow	396	+11	32
Mitchell	389	+1	35
Chatham	363	+8	14
Lee	341	-1	23
Houston	318	+4	16
Baldwin	290	+5	14
Thomas	288	+5	30
Unknown	2,216		0

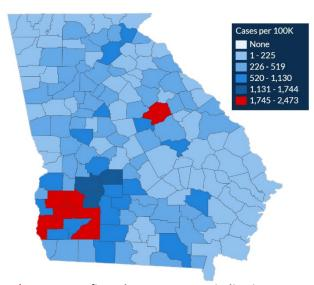
Based on patient county of residence when known *Change in cases within the past 24 hours

Number in red indicates increase in cases

Cumulative Cases

	Positives	Fatalities
Georgia	38,283	1649
U.S.	1,506.840	90,309
World	4,795,941	318,213

COVID-19 Confirmed Case Rate per 100,000 persons by County



^{*}Current Confirmed COVID-19 Hospitalizations: 1,025

Hot Topic

All Georgians Eligible for Free COVID-19 Testing

All Georgians are eligible for free COVID-19 testing, regardless of whether or not symptoms are present.

Individuals seeking to be tested must make an appointment by contacting their local Health Department or healthcare provider. A list of Direct Patient Lines for local Health Departments can be found on the Georgia Department of Public Health homepage, and a list of testing site locations can be found at the link below.

https://dph.georgia.gov/locations/covid-19-testingsite

Fatality Statistics						
Average Age	73.3 years old					
Age Range	22 to 90+ years old					
Male	871					
Female	778					

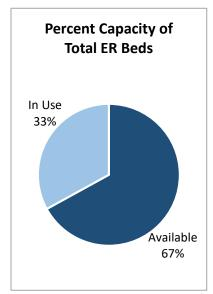
References

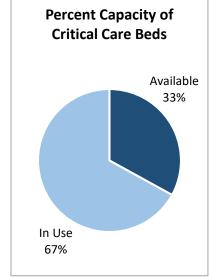
www.DoINeedaCOVID19Test.com
www.dph.georgia.gov
www.gema.ga.gov
www.cdc.gov
www.coronavirus.gov

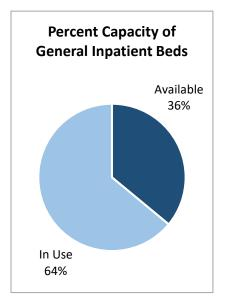
COVID-19 Hotline

^{**}Does not include persons under investigation for COVID-19

*** Pulled from DPH's 7:00 p.m. Status Report







Adult Ventilator Statistics					
Capacity	2,826				
In Use	848 (30%)				
Availability	1,978 (70%)				

	ا	ER Beds		Critic	al Care E	Beds	Genera	l Inpatien	t Beds
	Сар	Use	Avail	Сар	Use	Avail	Сар	Use	Avail
Region A	133	38	95	47	26	21	464	172	292
Region B	185	30	155	156	95	61	742	491	251
Region C	210	68	142	174	96	78	815	591	224
Region D	1,007	458	549	1,223	813	410	4,816	3,078	1,738
Region E	142	32	110	70	49	21	633	418	215
Region F	304	80	224	230	184	46	1,503	1,048	455
Region G	231	64	167	182	121	61	1,291	825	466
Region H	90	23	67	40	18	22	272	156	116
Region I	142	47	95	105	90	15	777	449	328
Region J	301	81	220	204	155	49	1,014	681	333
Region K	161	36	125	152	78	74	770	512	258
Region L	107	30	77	76	45	31	481	241	240
Region M	84	26	58	60	33	27	325	195	130
Region N	251	105	146	222	177	45	1,297	892	405
TOTALS	3,348	1,118	2,230	2,941	1,980	961	15,200	9,749	5,451





Published May 19, 2020 2:15 pm

Changes are in RED

Situation Report #064

Most Impacted Counties

Counties	Cases	*Change	Fatalities
Fulton	3,763	+12	172
DeKalb	2,880	+24	87
Gwinnett	2,758	+78	113
Cobb	2,467	+38	132
Hall	2,187	+23	42
Dougherty	1,667	+3	139
Clayton	1,010	+1	38
Cherokee	739	+16	26
Henry	629	+2	19
Richmond	494	+3	17
Habersham	457	+2	14
Muscogee	444	+4	16
Douglas	439	0	18
Sumter	420	+1	39
Carroll	417	+9	22
Bibb	408	+11	17
Bartow	405	+9	35
Forsyth	405	0	11
Mitchell	391	+2	32
Chatham	370	+7	14
Lee	343	+2	23
Houston	323	+5	16
Baldwin	291	+1	14
Thomas	288	0	30
Unknown	2,250		0

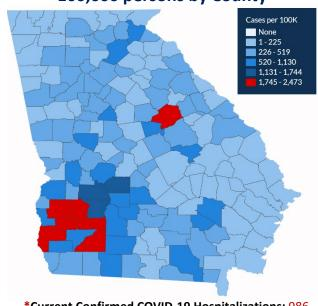
Based on patient county of residence when known

Number in red indicates increase in cases

Cumulative Cases

	Positives	Fatalities
Georgia	38,721	1,664
U.S.	1,518,842	90,994
World	4,629,503	297,380

COVID-19 Confirmed Case Rate per 100,000 persons by County



*Current Confirmed COVID-19 Hospitalizations: 986

Hot Topic

Georgia Sees Improvement in COVID-19 Testing

Governor Brian Kemp announced that Georgia ranks twenty-first out of fifty-four states and territories on the current percentage of total population tested, up from forty-sixth one month ago. Among states with more than five million residents, Georgia ranks eighth out of twenty-three states.

For more information on testing sites and scheduling an appointment, visit the Georgia Department of Public Health's website at:

https://dph.georgia.gov/locations/covid-19-testing-site.

Fatality Statistics			
Average Age 73.3 years old			
Age Range	22 to 90+ years old		
Male	878		
Female	786		

References

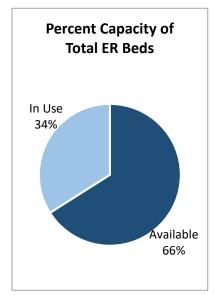
www.DoINeedaCOVID19Test.com
www.dph.georgia.gov
www.gema.ga.gov
www.cdc.gov
www.coronavirus.gov

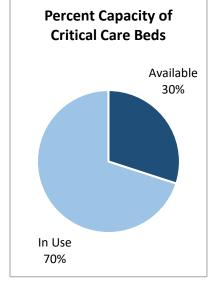
COVID-19 Hotline

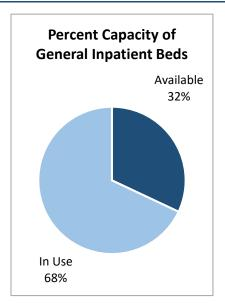
^{*}Change in cases from last report

^{***}Does not include persons under investigation for COVID-19

*** Pulled from DPH's 1:00 p.m. Status Report







Adult Ventilator Statistics			
Capacity	2,829		
In Use	862 (30%)		
Availability	1,967 (70%)		

	ER Beds		Critic	al Care E	Beds	Genera	ıl Inpatien	t Beds	
	Сар	Use	Avail	Сар	Use	Avail	Сар	Use	Avail
Region A	133	36	97	47	27	20	464	178	286
Region B	185	35	150	156	91	65	784	517	267
Region C	210	70	140	174	88	86	815	654	161
Region D	1,007	459	548	1,222	845	377	4,816	3,285	1,531
Region E	142	42	100	70	59	11	633	452	181
Region F	304	84	220	230	200	30	1,503	1,054	449
Region G	231	89	142	182	123	59	1,291	889	402
Region H	90	16	74	40	35	5	282	178	104
Region I	142	48	94	105	88	17	777	475	302
Region J	301	104	197	204	164	40	1,014	774	240
Region K	161	34	127	152	90	62	770	482	288
Region L	107	22	85	76	50	26	481	288	193
Region M	84	25	59	60	28	32	325	211	114
Region N	251	88	163	224	175	49	1,249	949	300
TOTALS	3,348	1,152	2,196	2,942	2,063	879	15,204	10,386	4,818





Published May 20, 2020 2:00 pm

Changes are in RED

Situation Report #065

Most Impacted Counties

Counties	Cases	*Change	Fatalities
Fulton	3,801	+38	174
DeKalb	2,940	+60	87
Gwinnett	2,787	+29	115
Cobb	2,565	+98	135
Hall	2,216	+29	40
Dougherty	1,670	+3	139
Clayton	1,032	+22	38
Cherokee	753	+14	26
Henry	613	(16)	19
Richmond	497	+3	17
Habersham	464	+7	14
Muscogee	455	+11	16
Douglas	447	+8	19
Forsyth	430	+25	11
Sumter	421	+1	39
Carroll	420	+3	21
Bartow	417	+12	35
Bibb	404	(4)	18
Mitchell	393	+2	32
Chatham	386	+16	16
Lee	344	+1	23
Houston	324	+1	16
Baldwin	297	+6	14
Thomas	292	+4	30
Unknown	2,550		0

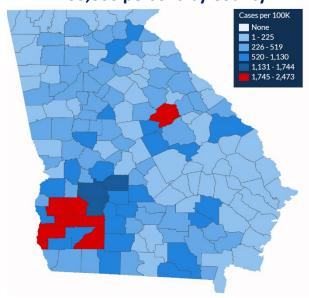
Based on patient county of residence when known

Number in red indicates increase in cases

Cumulative Cases

	Positives	Fatalities
Georgia	39,647	1,687
U.S.	1,532,974	92,149
World	4,947,929	324,776

COVID-19 Confirmed Case Rate per 100,000 persons by County



*Current Confirmed COVID-19 Hospitalizations: 959

Hot Topic

Live COVID-19 Update on 5/21 at 4:30 p.m.

Governor Brian P. Kemp, Georgia Department of Public Health Commissioner Dr. Kathleen Toomey, GEMA/HS Director Homer Bryson, Adj. Gen. of the Georgia National Guard Tom Carden, Georgia Department of Public Safety Commissioner Col. Gary Vowell, Georgia Department of Natural Resources Commissioner Mark Williams, and Georgia Department of Agriculture Commissioner Gary Black will give a briefing on COVID-19 on Thursday, May 21, at 4:30 p.m. Watch online on Governor Kemp's Facebook page or at the link below.

https://www.gpb.org/coronavirus

Fatality Statistics				
Average Age	73.3 years old			
Age Range	22 to 90+ years old			
Male	891			
Female	796			

References

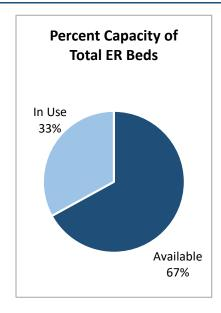
www.DoINeedaCOVID19Test.com www.dph.georgia.gov www.gema.ga.gov www.cdc.gov www.coronavirus.gov

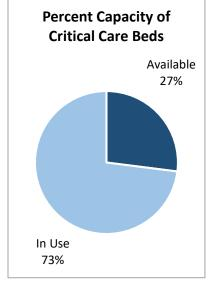
COVID-19 Hotline

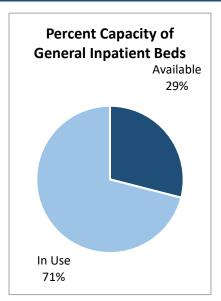
^{*}Change in cases from last report

^{***}Does not include persons under investigation for COVID-19

*** Pulled from DPH's 1:00 p.m. Status Report







Adult Ventilator Statistics			
Capacity	2,828		
In Use	874 (31%)		
Availability	1,959 (69%)		

	ER Beds		Critic	al Care E	Beds	Genera	ıl Inpatien	t Beds	
	Сар	Use	Avail	Сар	Use	Avail	Сар	Use	Avail
Region A	133	29	104	47	21	26	464	190	274
Region B	185	28	157	156	98	58	784	496	288
Region C	210	61	149	174	91	83	815	671	144
Region D	1,007	453	554	1,221	862	359	4,816	3,433	1,383
Region E	142	31	111	70	58	12	633	482	151
Region F	304	105	199	230	205	25	1,501	1,093	408
Region G	231	85	146	182	135	47	1,291	928	363
Region H	90	14	76	40	34	6	282	155	127
Region I	142	57	85	105	83	22	777	485	292
Region J	301	103	198	204	174	30	1,014	769	245
Region K	161	41	120	150	96	54	774	555	219
Region L	107	18	89	76	58	18	497	311	186
Region M	84	17	67	60	35	25	325	182	143
Region N	251	74	177	214	186	28	1,238	976	262
TOTALS	3,348	1,116	2,232	2,929	2,136	793	15,211	10,726	4,485





Published May 21, 2020 2:00 pm

Changes are in RED

Situation Report #066

Most Impacted Counties

Counties	Cases	*Change	Fatalities
Fulton	3,810	+9	182
DeKalb	3,008	+68	92
Gwinnett	2,869	+82	121
Cobb	2,601	+36	135
Hall	2,232	+16	40
Dougherty	1,719	+49	141
Clayton	1,038	+6	42
Cherokee	767	+14	28
Henry	621	+8	20
Richmond	503	+6	17
Habersham	472	+8	16
Muscogee	465	+10	17
Douglas	455	+8	20
Forsyth	440	+10	12
Carroll	432	+12	24
Sumter	427	+6	40
Bartow	419	+2	36
Bibb	413	+9	19
Chatham	401	+15	18
Mitchell	400	+7	32
Lee	344	0	23
Houston	327	+3	16
Thomas	302	+10	30
Baldwin	298	+1	14
Unknown	2,598		0

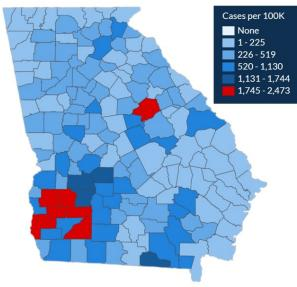
Based on patient county of residence when known *Change in cases from last report

Number in red indicates increase in cases

Cumulative Cases

	Positives	Fatalities
Georgia	40,405	1,754
U.S.	1,562,714	93,863
World	5,047,377	329,816

COVID-19 Confirmed Case Rate per 100,000 persons by County



*Current Confirmed COVID-19 Hospitalizations: 919

Hot Topic

CVS Health Opens 23 New Drive-Thru
Test Sites in Georgia as Part of Nationwide
COVID-19 Response

Governor Kemp joined CVS Health to announce the launch of new COVID-19 testing sites in Georgia. On Friday, May 22 CVS Health will open 23 new COVID-19 test sites at select CVS Pharmacy drive-thru locations across the state. The opening of additional test sites across the state and country will be announced by the end of the month. Testing will **not** take place inside any retail locations. Appointments for testing can be made by contacting your local Health Department. Read the full press release here:

https://bit.ly/2ZpynXC

Fatality Statistics			
Average Age 73.3 years old			
Age Range	22 to 90+ years old		
Male	919		
Female	835		

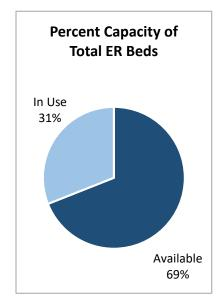
References

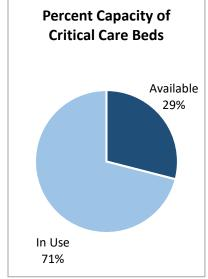
www.DoINeedaCOVID19Test.com www.dph.georgia.gov www.gema.ga.gov www.cdc.gov www.coronavirus.gov

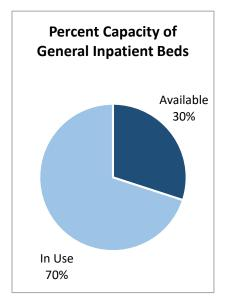
COVID-19 Hotline

^{**}Does not include persons under investigation for COVID-19

*** Pulled from DPH's 1:00 p.m. Status Report







Adult Ventilator Statistics			
Capacity	2,822		
In Use	835 (30%)		
Availability	1,981 (70%)		

		ER Beds			Critical Care Beds			tical Care Beds General Inpatient Beds			t Beds
	Сар	Use	Avail	Сар	Use	Avail	Сар	Use	Avail		
Region A	133	25	108	47	27	20	464	190	274		
Region B	185	15	170	156	106	50	747	446	301		
Region C	210	57	153	174	94	80	815	646	169		
Region D	1,007	430	577	1,211	871	340	4,826	3,393	1,433		
Region E	142	31	111	70	54	16	633	484	149		
Region F	304	107	197	230	185	45	1,501	1,070	431		
Region G	231	62	169	182	123	59	1,291	956	335		
Region H	90	15	75	40	31	9	275	134	141		
Region I	142	57	85	105	90	15	777	485	292		
Region J	301	86	215	204	152	52	1,014	763	251		
Region K	161	28	133	150	89	61	774	543	231		
Region L	107	21	86	76	53	23	497	293	204		
Region M	84	20	64	60	32	28	325	208	117		
Region N	251	77	174	214	173	41	1,238	958	280		
TOTALS	3,348	1,031	2,317	2,919	2,080	839	15,177	10,569	4,608		





Published May 22, 2020 2:40 pm

Changes are in RED

Situation Report #067

Most Impacted Counties

	•		
Counties	Cases	*Change	Fatalities
Fulton	3,899	+89	194
DeKalb	3,064	+56	98
Gwinnett	2,920	+51	120
Cobb	2,626	+25	139
Hall	2,265	+33	41
Dougherty	1,717	(2)	138
Clayton	1,052	+14	42
Cherokee	775	+8	29
Henry	625	+4	20
Richmond	524	+21	17
Muscogee	499	+34	17
Habersham	479	+7	18
Douglas	466	+11	22
Forsyth	443	+3	12
Carroll	439	+7	24
Sumter	434	+7	40
Bartow	425	+6	36
Bibb	420	+7	20
Chatham	409	+8	19
Mitchell	397	(3)	32
Lee	339	(5)	22
Houston	337	+10	16
Baldwin	312	+14	19
Thomas	307	+5	30
Unknown	2,649		2

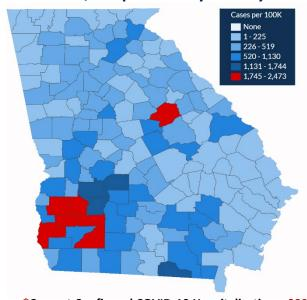
Based on patient county of residence when known *Change in cases from last report

Number in red indicates increase in cases

Cumulative Cases

	Positives	Fatalities
Georgia	41,218	1,785
U.S.	1,588,322	95,276
World	5,159,674	335,418

COVID-19 Confirmed Case Rate per 100,000 persons by County



*Current Confirmed COVID-19 Hospitalizations: 889

Hot Topic

Georgia Announces Record Low
COVID-19 Hospitalizations, Ramps Up
Nursing Home Testing

Governor Brian P. Kemp today announced Georgia has tested 59.7% of all nursing home residents, in addition to reporting a new low in COVID-19 positive patients currently hospitalized.

There are 889 Georgians currently hospitalized with COVID-19. Georgia has seen a 40% drop in this statistic since May 1, 2020.

Fatality Statistics						
Median Age 76 years old						
Age Range	17 to 90+ years old					
Male	935					
Female	850					

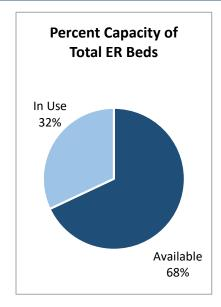
References

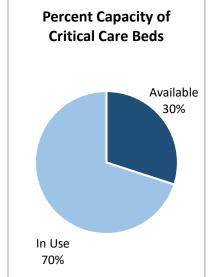
www.DolNeedaCOVID19Test.com www.dph.georgia.gov www.gema.ga.gov www.cdc.gov www.coronavirus.gov

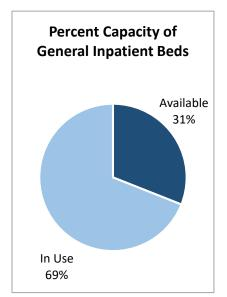
COVID-19 Hotline

^{***}Does not include persons under investigation for COVID-19

*** Pulled from DPH's 1:00 p.m. Status Report







Adult Ventilator Statistics						
Capacity	2,832					
In Use	847 (30%)					
Availability	1,985 (70%)					

		ER Beds		Critical Care Beds		General Inpatient Be		t Beds	
	Сар	Use	Avail	Сар	Use	Avail	Сар	Use	Avail
Region A	133	35	98	47	25	22	464	198	266
Region B	185	49	136	156	95	61	745	452	293
Region C	210	59	151	174	97	77	815	638	177
Region D	1,007	411	596	1,216	864	352	4,806	3,318	1,488
Region E	142	47	95	70	51	19	632	460	172
Region F	304	85	219	230	189	41	1,501	1,118	383
Region G	231	57	174	182	128	54	1,291	920	371
Region H	90	18	72	40	34	6	259	135	124
Region I	142	52	90	105	84	21	777	467	310
Region J	301	81	220	204	158	46	1,014	737	277
Region K	161	38	123	150	87	63	772	514	258
Region L	107	27	80	76	50	26	497	319	178
Region M	84	23	61	60	28	32	325	209	116
Region N	251	92	159	209	166	43	1,225	935	290
TOTALS	3,348	1,074	2,274	2,919	2,056	863	15,123	10,420	4,703





Published May 23, 2020 2:00 pm

Changes are in RED

Situation Report #068

Most Impacted Counties

	<u> </u>		
Counties	Cases	*Change	Fatalities
Fulton	3,972	+73	196
DeKalb	3,106	+42	102
Gwinnett	2,975	+55	121
Cobb	2,652	+26	141
Hall	2,296	+31	41
Dougherty	1,725	+8	139
Clayton	1,083	+31	43
Cherokee	798	+23	29
Henry	626	+1	19
Richmond	525	+1	18
Muscogee	521	+22	17
Habersham	486	+7	19
Douglas	480	+14	22
Forsyth	445	+2	12
Carroll	439	0	24
Sumter	439	+5	40
Bartow	435	+10	36
Chatham	433	+24	21
Bibb	432	+12	21
Mitchell	397	0	32
Lee	342	+3	22
Houston	341	+4	16
Baldwin	329	+17	19
Coweta	314	+9	7
Unknown	2,798		0

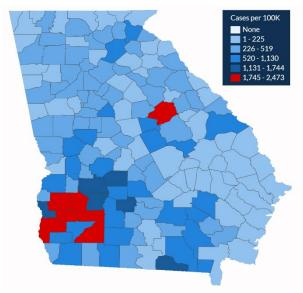
Based on patient county of residence when known *Change in cases from last report

Number in red indicates increase in cases

Cumulative Cases

	Positives	Fatalities
Georgia	42,132	1,811
U.S.	1,608,298	96,479
World	5,267,452	339,949

COVID-19 Confirmed Case Rate per 100,000 persons by County



*Current Confirmed COVID-19 Hospitalizations: 848

Hot Topic

Georgia Film, TV COVID-19 Best Practices
Available to Industry as Production
Planning Continues

Governor Kemp announced a filming "best practices" guide for Georgia that offers guidance for Georgia's thriving film and television industries to help reduce the spread of COVID-19 when productions resume in Georgia. The recommendations were developed in close cooperation with officials from studio and production companies who maintain a presence in Georgia, and they can be found online at the Georgia Film Office's website.

To view the guide, visit:

https://www.georgia.org/covid19filmguide.

Fatality Statistics						
Median Age	76 years old					
Age Range	22 to 90+ years old					
Male	943					
Female	865					
Unknown	3					

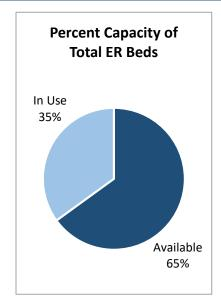
References

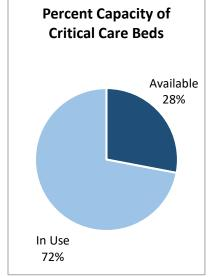
www.DoINeedaCOVID19Test.com www.dph.georgia.gov www.gema.ga.gov www.cdc.gov www.coronavirus.gov

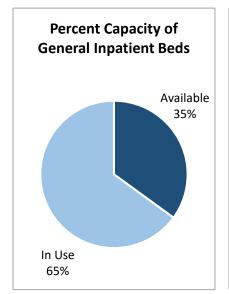
COVID-19 Hotline

^{***}Does not include persons under investigation for COVID-19

*** Pulled from DPH's 1:00 p.m. Status Report







Adult Ventilator Statistics						
Capacity	2,836					
In Use	829 (29%)					
Availability	2,007 (71%)					

		ER Beds Critical Care Beds General Inpatient Beds			Critical Care Beds			t Beds	
	Сар	Use	Avail	Сар	Use	Avail	Сар	Use	Avail
Region A	133	26	107	47	29	18	464	172	292
Region B	185	112	73	147	90	57	734	413	321
Region C	210	69	141	174	102	72	815	585	230
Region D	1,007	466	541	1,207	865	342	4,815	3,179	1,636
Region E	142	38	104	70	46	24	632	415	217
Region F	304	86	218	230	204	26	1,500	1,066	434
Region G	231	50	181	182	141	41	1,291	889	402
Region H	90	16	74	40	35	5	259	142	117
Region I	142	51	91	105	84	21	777	462	315
Region J	301	71	230	204	162	42	1,014	686	328
Region K	161	34	127	150	90	60	772	469	303
Region L	107	20	87	76	48	28	497	304	193
Region M	84	21	63	60	27	33	325	174	151
Region N	251	99	152	213	178	35	1,201	902	299
TOTALS	3,348	1,159	2,189	2,905	2,101	804	15,096	9,858	5,238





Published May 24, 2020 1:51 pm

Changes are in RED

Situation Report #069

Most Impacted Counties

Counties	Cases	*Change	Fatalities
Fulton	4,004	+32	196
DeKalb	3,165	+59	102
Gwinnett	3,039	+64	122
Cobb	2,696	+44	142
Hall	2,322	+26	41
Dougherty	1,727	+2	139
Clayton	1,119	+36	43
Cherokee	808	+10	29
Henry	632	+6	19
Muscogee	549	+28	17
Richmond	526	+1	18
Douglas	490	+10	22
Habersham	489	+3	19
Forsyth	447	+2	12
Bartow	445	+10	36
Chatham	445	+12	21
Carroll	444	+5	24
Sumter	444	+5	40
Bibb	433	+1	24
Mitchell	399	+2	32
Lee	343	+1	22
Houston	342	+1	16
Baldwin	331	+2	24
Coweta	325	+11	8
Unknown	2,844		0

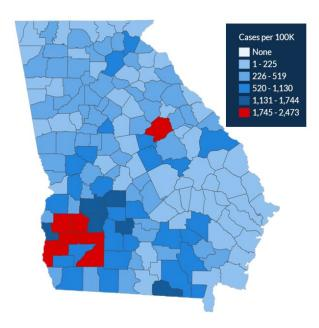
Based on patient county of residence when known *Change in cases from last report

Number in red indicates increase in cases

Cumulative Cases

	Positives	Fatalities
Georgia	42,838	1,824
U.S.	1,626,270	97,150
World	5,354,539	342,695

COVID-19 Confirmed Case Rate per 100,000 persons by County



^{*}Current Confirmed COVID-19 Hospitalizations: 848

Hot Topic

Georgia Film, TV COVID-19 Best Practices Available to Industry as Production Planning Continues

Governor Kemp announced a filming "best practices" guide for Georgia that offers guidance for Georgia's thriving film and television industries to help reduce the spread of COVID-19 when productions resume in Georgia. The recommendations were developed in close cooperation with officials from studio and production companies who maintain a presence in Georgia, and they can be found online at the Georgia Film Office's website.

To view the guide, visit:

https://www.georgia.org/covid19filmguide.

Fatality Statistics				
Average Age	73.6 years old			
Age Range	17 to 90+ years old			
Male	956			
Female	865			
Unknown	3			

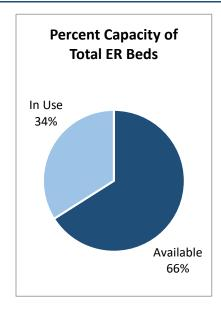
References

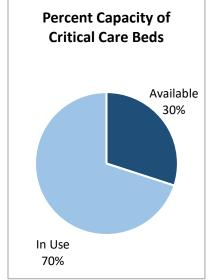
www.DolNeedaCOVID19Test.com www.dph.georgia.gov www.gema.ga.gov www.cdc.gov www.coronavirus.gov

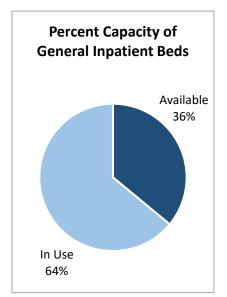
COVID-19 Hotline

^{**}Does not include persons under investigation for COVID-19

*** Pulled from DPH's 1:00 p.m. Status Report







Adult Ventilator Statistics				
Capacity	2,829			
In Use	867 (31%)			
Availability	1,962 (69%)			

	ER Beds		Critic	al Care E	Beds	Genera	l Inpatien	t Beds	
	Сар	Use	Avail	Сар	Use	Avail	Сар	Use	Avail
Region A	133	29	104	47	29	18	464	183	281
Region B	185	114	71	147	92	55	734	415	319
Region C	210	54	156	174	86	88	815	590	225
Region D	1,007	392	615	1,207	839	368	4,814	3,058	1,756
Region E	142	58	84	70	49	21	632	415	217
Region F	304	82	222	230	201	29	1,500	1,050	450
Region G	231	83	148	182	108	74	1,291	924	367
Region H	90	19	71	40	32	8	264	129	135
Region I	142	56	86	105	81	24	777	457	320
Region J	301	89	212	204	166	38	1,014	689	325
Region K	161	31	130	150	88	62	772	467	305
Region L	107	18	89	76	47	29	497	288	209
Region M	84	15	69	60	32	28	325	179	146
Region N	251	93	158	213	171	42	1,238	841	397
TOTALS	3,348	1,133	2,215	2,905	2,021	884	15,137	9,685	5,452





Published May 25, 2020 1:47 pm

Changes are in RED

Situation Report #070

Most Impacted Counties

Counties	Cases	*Change	Fatalities
Fulton	4,065	+61	196
DeKalb	3,275	+110	102
Gwinnett	3,116	+77	121
Cobb	2,739	+43	142
Hall	2,319	-3	41
Dougherty	1,727	0	139
Clayton	1,131	+12	43
Cherokee	827	+19	29
Henry	640	+8	19
Muscogee	561	+12	17
Richmond	529	+3	18
Douglas	502	+12	22
Habersham	500	+11	19
Forsyth	476	+29	12
Carroll	455	+11	24
Sumter	449	+5	40
Chatham	448	+3	21
Bartow	443	-2	36
Bibb	435	+2	24
Mitchell	399	0	32
Lee	352	+9	22
Houston	351	+9	16
Coweta	348	+23	8
Baldwin	330	-1	25
Unknown	2,607		0

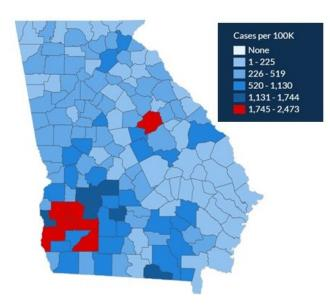
Based on patient county of residence when known *Change in cases from last report

Number in red indicates increase in cases

Cumulative Cases

	Positives	Fatalities
Georgia	43,344	1,830
U.S.	1,647,741	97,811
World	5,449,135	345,721

COVID-19 Confirmed Case Rate per 100,000 persons by County



*Current Confirmed COVID-19 Hospitalizations: 892

***Does not include persons under investigation for COVID-19

*** Pulled from DPH's 1:00 p.m. Status Report

Hot Topic

Georgia Film, TV COVID-19 Best Practices
Available to Industry as Production
Planning Continues

Governor Kemp announced a filming "best practices" guide for Georgia that offers guidance for Georgia's thriving film and television industries to help reduce the spread of COVID-19 when productions resume in Georgia. The recommendations were developed in close cooperation with officials from studio and production companies who maintain a presence in Georgia, and they can be found online at the Georgia Film Office's website.

To view the guide, visit:

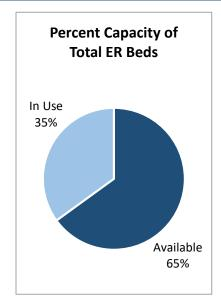
https://www.georgia.org/covid19filmguide.

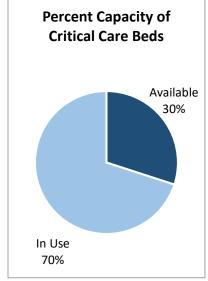
Fatality Statistics				
Average Age	73.6 years old			
Age Range	17 to 90+ years old			
Male	958			
Female	867			
Unknown 5				

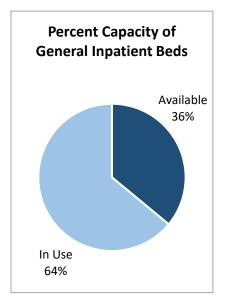
References

www.DoINeedaCOVID19Test.com www.dph.georgia.gov www.gema.ga.gov www.cdc.gov www.coronavirus.gov

COVID-19 Hotline







Adult Ventilator Statistics				
Capacity	2,827			
In Use	870 (31%)			
Availability	1,957 (69%)			

	ER Beds		Critic	al Care E	Beds	Genera	l Inpatien	t Beds	
	Сар	Use	Avail	Сар	Use	Avail	Сар	Use	Avail
Region A	133	34	99	47	26	21	464	169	295
Region B	185	25	160	155	97	58	744	446	298
Region C	210	65	145	174	83	91	815	589	226
Region D	1,007	451	556	1,206	828	378	4,817	3,014	1,803
Region E	142	57	85	70	58	12	632	433	199
Region F	304	84	220	230	203	27	1,500	1,083	417
Region G	231	87	144	182	124	58	1,291	917	374
Region H	90	24	66	40	30	10	272	139	133
Region I	142	55	87	105	82	23	777	445	332
Region J	301	89	212	204	165	39	1,014	692	322
Region K	161	33	128	150	94	56	772	479	293
Region L	107	16	91	76	52	24	497	299	198
Region M	84	21	63	60	33	27	325	193	132
Region N	251	122	129	213	167	46	1,238	868	368
TOTALS	3,348	1,163	2,185	2,912	2,042	870	15,156	9,766	5,390





Published May 26, 2020 2:00 pm

Changes are in RED

Situation Report #071

Most Impacted Counties

	•		
Counties	Cases	*Change	Fatalities
Fulton	4,116	+51	202
DeKalb	3,329	+54	106
Gwinnett	3,226	+110	124
Cobb	2,835	+96	148
Hall	2,344	+25	41
Dougherty	1,732	+5	142
Clayton	1,168	+37	43
Cherokee	837	+10	29
Henry	653	+13	20
Muscogee	568	+7	17
Richmond	543	+14	19
Douglas	507	+5	23
Habersham	504	+4	19
Carroll	480	+25	24
Forsyth	480	+4	12
Chatham	464	+16	22
Sumter	450	+1	41
Bartow	444	+1	38
Bibb	435	0	24
Mitchell	402	+3	32
Coweta	380	+32	8
Colquitt	362	+60	14
Lee	357	+5	22
Houston	354	+3	16
Unknown	2,190		1

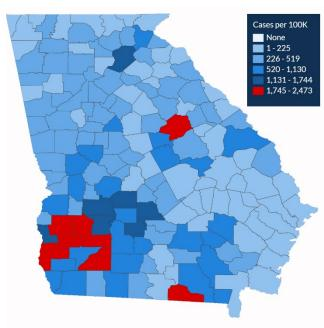
Based on patient county of residence when known *Change in cases from last report

Number in red indicates increase in cases

Cumulative Cases

	Positives	Fatalities
Georgia	43,730	1,871
U.S.	1,669,040	98,426
World	5,543,439	347,836

COVID-19 Confirmed Case Rate per 100,000 persons by County



*Current Confirmed COVID-19 Hospitalizations: 854

Hot Topic

Governor Kemp Joins Navicent Health for Remarks Prior to Virtual Tour

Governor Brian P. Kemp will give remarks at 9:45 a.m., Wednesday, May 27, 2020 at the Navicent Health Medical Center in Macon. A virtual tour of the Temporary Medical Unit at the facility will take place immediately afterward. You can watch live on Navicent Health's Facebook page at the link below.

https://www.facebook.com/navicenthealth/

Fatality Statistics				
Average Age	73.6 years old			
Age Range	17 to 90+ years old			
Male	979			
Female	890			
Unknown	2			

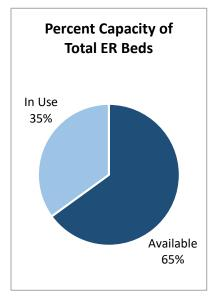
References

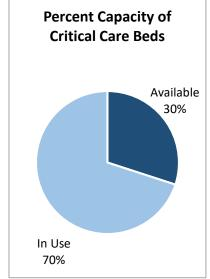
www.DoINeedaCOVID19Test.com www.dph.georgia.gov www.gema.ga.gov www.cdc.gov www.coronavirus.gov

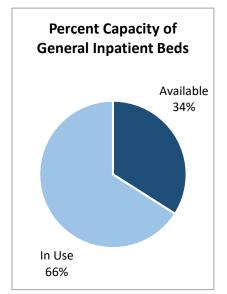
COVID-19 Hotline (844) 442-2681

^{***}Does not include persons under investigation for COVID-19

*** Pulled from DPH's 1:00 p.m. Status Report







Adult Ventilator Statistics						
Capacity	2,830					
In Use	837 (30%)					
Availability	1,993 (70%)					

	ER Beds			Critical Care Beds			General Inpatient Beds		
	Сар	Use	Avail	Сар	Use	Avail	Сар	Use	Avail
Region A	133	25	108	47	31	16	464	206	258
Region B	185	26	159	156	96	60	746	479	267
Region C	210	63	147	174	97	77	815	626	189
Region D	1,007	455	552	1,197	808	389	4,819	3,048	1,771
Region E	142	55	87	70	55	15	632	450	182
Region F	304	92	212	230	199	31	1,500	1,095	405
Region G	231	80	151	182	123	59	1,291	870	421
Region H	90	17	73	40	31	9	272	142	130
Region I	142	53	89	105	75	30	777	458	319
Region J	301	99	202	204	165	39	1,014	702	312
Region K	161	49	112	162	100	62	776	491	285
Region L	107	23	84	76	48	28	497	302	195
Region M	84	30	54	60	32	28	325	205	120
Region N	251	92	159	208	172	36	1,242	882	360
TOTALS	3,348	1,159	2,189	2,911	2,032	879	15,170	9,956	5,214





Published May 27, 2020 1:58 pm

Changes are in RED

Situation Report #072

Most Impacted Counties

	•		
Counties	Cases	*Change	Fatalities
Fulton	4,275	+159	210
DeKalb	3,512	+183	110
Gwinnett	3,416	+190	125
Cobb	2,875	+40	151
Hall	2,401	+57	42
Dougherty	1,778	+46	143
Clayton	1,185	+17	44
Cherokee	858	+21	31
Henry	659	+6	21
Muscogee	577	+9	17
Richmond	561	+18	19
Douglas	518	+11	24
Carroll	510	+30	24
Habersham	509	+5	19
Forsyth	495	+15	13
Chatham	473	+9	23
Sumter	459	+9	41
Bartow	455	+11	38
Bibb	439	+4	24
Colquitt	421	+59	14
Mitchell	406	+4	32
Coweta	391	+11	8
Lee	363	+6	23
Houston	358	+4	16
Unknown	1,591		0

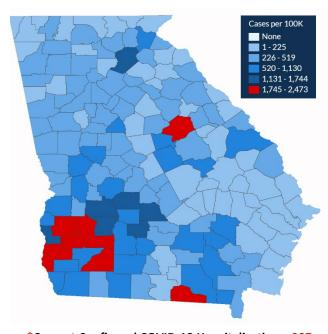
Based on patient county of residence when known *Change in cases from last report

Number in red indicates increase in cases

Cumulative Cases

	Positives	Fatalities
Georgia	44,421	1,907
U.S.	1,689,145	99,264
World	5,635,943	352,674

COVID-19 Confirmed Case Rate per 100,000 persons by County



*Current Confirmed COVID-19 Hospitalizations: 907

***Does not include persons under investigation for COVID-19

*** Pulled from DPH's 1:00 p.m. Status Report

Hot Topic

Fulton County Expands Covid-19 Testing Through "Test & Vote" At Three Early Voting Sites

As part of ongoing efforts to make COVID-19 testing more convenient for residents, Fulton County is launching "Test & Vote" with FREE walk-up COVID-19 testing.

The "Test & Vote" sites will be open daily through Friday, May 29, from 10 a.m. to 4 p.m. No appointment is needed. COVID-19 testing is now available to any resident, regardless of symptoms or risk factors

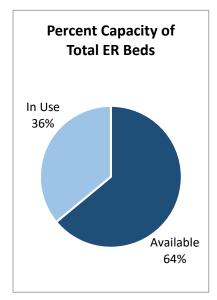
All free testing sites within Fulton County can be found at www.fultoncountyga.gov/covid19testing.

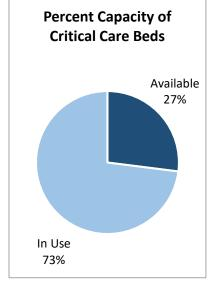
Fatality Statistics					
Average Age	73.6 years old				
Age Range	17 to 90+ years old				
Male	997				
Female	908				
Unknown	2				

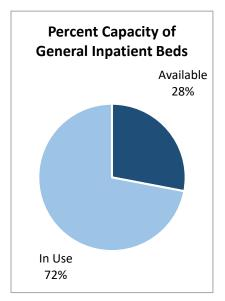
References

www.DolNeedaCOVID19Test.com www.dph.georgia.gov www.gema.ga.gov www.cdc.gov www.coronavirus.gov

COVID-19 Hotline







Adult Ventilator Statistics					
Capacity	2,832				
In Use	866 (31%)				
Availability	1,966 (69%)				

	1	ER Beds		Critic	al Care E	Beds	Genera	ıl Inpatien	t Beds
	Сар	Use	Avail	Сар	Use	Avail	Сар	Use	Avail
Region A	133	35	98	47	33	14	464	222	242
Region B	185	24	161	156	94	62	750	533	217
Region C	210	64	146	174	101	73	815	692	123
Region D	1,007	504	503	1,195	863	332	4,815	3,359	1,456
Region E	142	31	111	70	60	10	631	459	172
Region F	304	99	205	230	191	39	1,497	1,153	344
Region G	231	97	134	182	131	51	1,291	930	361
Region H	90	17	73	40	28	12	272	163	109
Region I	142	49	93	105	81	24	777	501	276
Region J	301	94	207	204	176	28	1,014	759	255
Region K	161	41	120	162	97	65	776	522	254
Region L	107	26	81	76	50	26	497	350	147
Region M	84	25	59	60	34	26	325	213	112
Region N	251	83	168	208	175	33	1,226	986	240
TOTALS	3,348	1,189	2,159	2,909	2,114	795	15,150	10,842	4,308





Published May 28, 2020 2:05 pm

Changes are in RED

Situation Report #073

Most Impacted Counties

Counties Cases *Change Fatalities Fulton 4,325 50 219 DeKalb 3,604 92 113 Gwinnett 3,549 133 126 Cobb 2,924 49 164 Hall 2,441 40 45 Dougherty 1,778 0 143 Clayton 1,199 14 46 Cherokee 860 2 32 Henry 668 9 22 Muscogee 588 11 17 Richmond 574 13 23 Douglas 522 4 24 Habersham 513 4 20 Carroll 511 1 24 Forsyth 502 7 13 Chatham 476 3 24 Sumter 460 1 41 Bartow 459 4 38 Colqui				
DeKalb 3,604 92 113 Gwinnett 3,549 133 126 Cobb 2,924 49 164 Hall 2,441 40 45 Dougherty 1,778 0 143 Clayton 1,199 14 46 Cherokee 860 2 32 Henry 668 9 22 Muscogee 588 11 17 Richmond 574 13 23 Douglas 522 4 24 Habersham 513 4 20 Carroll 511 1 24 Forsyth 502 7 13 Chatham 476 3 24 Sumter 460 1 41 Bartow 459 4 38 Colquitt 448 27 14 Bibb 444 5 25	Counties	Cases	*Change	Fatalities
Gwinnett 3,549 133 126 Cobb 2,924 49 164 Hall 2,441 40 45 Dougherty 1,778 0 143 Clayton 1,199 14 46 Cherokee 860 2 32 Henry 668 9 22 Muscogee 588 11 17 Richmond 574 13 23 Douglas 522 4 24 Habersham 513 4 20 Carroll 511 1 24 Forsyth 502 7 13 Chatham 476 3 24 Sumter 460 1 41 Bartow 459 4 38 Colquitt 448 27 14 Bibb 444 5 25	Fulton	4,325	50	219
Cobb 2,924 49 164 Hall 2,441 40 45 Dougherty 1,778 0 143 Clayton 1,199 14 46 Cherokee 860 2 32 Henry 668 9 22 Muscogee 588 11 17 Richmond 574 13 23 Douglas 522 4 24 Habersham 513 4 20 Carroll 511 1 24 Forsyth 502 7 13 Chatham 476 3 24 Sumter 460 1 41 Bartow 459 4 38 Colquitt 448 27 14 Bibb 444 5 25	DeKalb	3,604	92	113
Hall 2,441 40 45 Dougherty 1,778 0 143 Clayton 1,199 14 46 Cherokee 860 2 32 Henry 668 9 22 Muscogee 588 11 17 Richmond 574 13 23 Douglas 522 4 24 Habersham 513 4 20 Carroll 511 1 24 Forsyth 502 7 13 Chatham 476 3 24 Sumter 460 1 41 Bartow 459 4 38 Colquitt 448 27 14 Bibb 444 5 25	Gwinnett	3,549	133	126
Dougherty 1,778 0 143 Clayton 1,199 14 46 Cherokee 860 2 32 Henry 668 9 22 Muscogee 588 11 17 Richmond 574 13 23 Douglas 522 4 24 Habersham 513 4 20 Carroll 511 1 24 Forsyth 502 7 13 Chatham 476 3 24 Sumter 460 1 41 Bartow 459 4 38 Colquitt 448 27 14 Bibb 444 5 25	Cobb	2,924	49	164
Clayton 1,199 14 46 Cherokee 860 2 32 Henry 668 9 22 Muscogee 588 11 17 Richmond 574 13 23 Douglas 522 4 24 Habersham 513 4 20 Carroll 511 1 24 Forsyth 502 7 13 Chatham 476 3 24 Sumter 460 1 41 Bartow 459 4 38 Colquitt 448 27 14 Bibb 444 5 25	Hall	2,441	40	45
Cherokee 860 2 32 Henry 668 9 22 Muscogee 588 11 17 Richmond 574 13 23 Douglas 522 4 24 Habersham 513 4 20 Carroll 511 1 24 Forsyth 502 7 13 Chatham 476 3 24 Sumter 460 1 41 Bartow 459 4 38 Colquitt 448 27 14 Bibb 444 5 25	Dougherty	1,778	0	143
Henry 668 9 22 Muscogee 588 11 17 Richmond 574 13 23 Douglas 522 4 24 Habersham 513 4 20 Carroll 511 1 24 Forsyth 502 7 13 Chatham 476 3 24 Sumter 460 1 41 Bartow 459 4 38 Colquitt 448 27 14 Bibb 444 5 25	Clayton	1,199	14	46
Muscogee 588 11 17 Richmond 574 13 23 Douglas 522 4 24 Habersham 513 4 20 Carroll 511 1 24 Forsyth 502 7 13 Chatham 476 3 24 Sumter 460 1 41 Bartow 459 4 38 Colquitt 448 27 14 Bibb 444 5 25	Cherokee	860	2	32
Richmond 574 13 23 Douglas 522 4 24 Habersham 513 4 20 Carroll 511 1 24 Forsyth 502 7 13 Chatham 476 3 24 Sumter 460 1 41 Bartow 459 4 38 Colquitt 448 27 14 Bibb 444 5 25	Henry	668	9	22
Douglas 522 4 24 Habersham 513 4 20 Carroll 511 1 24 Forsyth 502 7 13 Chatham 476 3 24 Sumter 460 1 41 Bartow 459 4 38 Colquitt 448 27 14 Bibb 444 5 25	Muscogee	588	11	17
Habersham 513 4 20 Carroll 511 1 24 Forsyth 502 7 13 Chatham 476 3 24 Sumter 460 1 41 Bartow 459 4 38 Colquitt 448 27 14 Bibb 444 5 25	Richmond	574	13	23
Carroll 511 1 24 Forsyth 502 7 13 Chatham 476 3 24 Sumter 460 1 41 Bartow 459 4 38 Colquitt 448 27 14 Bibb 444 5 25	Douglas	522	4	24
Forsyth 502 7 13 Chatham 476 3 24 Sumter 460 1 41 Bartow 459 4 38 Colquitt 448 27 14 Bibb 444 5 25	Habersham	513	4	20
Chatham 476 3 24 Sumter 460 1 41 Bartow 459 4 38 Colquitt 448 27 14 Bibb 444 5 25	Carroll	511	1	24
Sumter 460 1 41 Bartow 459 4 38 Colquitt 448 27 14 Bibb 444 5 25	Forsyth	502	7	13
Bartow 459 4 38 Colquitt 448 27 14 Bibb 444 5 25	Chatham	476	3	24
Colquitt 448 27 14 Bibb 444 5 25	Sumter	460	1	41
Bibb 444 5 25	Bartow	459	4	38
	Colquitt	448	27	14
Mitchell 410 4 32	Bibb	444	5	25
	Mitchell	410	4	32
Coweta 398 7 8	Coweta	398	7	8
Lee 363 0 23	Lee	363	0	23
Houston 362 4 16	Houston	362	4	16
Unknown 1,497 0	Unknown	1,497		0

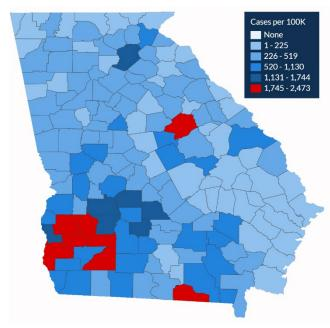
Based on patient county of residence when known *Change in cases from last report

Number in red indicates increase in cases

Cumulative Cases

	Positives	Fatalities
Georgia	45,070	1,962
U.S.	1,708,726	100,871
World	5,925,063	357,533

COVID-19 Confirmed Case Rate per 100,000 persons by County



*Current Confirmed COVID-19 Hospitalizations: 902

Hot Topic

Gov. Kemp, DPH, GEMA/HS, and Georgia Guard to Give Update on COVID-19

Governor Brian P. Kemp, Georgia Department of Public Health Commissioner Dr. Kathleen Toomey, Georgia Emergency Management and Homeland Security Agency Director Homer Bryson and Georgia National Guard Adjutant General Tom Carden will give a briefing on COVID-19 on Thursday, May 28, at 4 p.m. Watch online on Governor Kemp's Facebook page or at the link below.

https://www.gpb.org/coronavirus

Fatality Statistics					
Average Age	73.6 years old				
Age Range	17 to 90+ years old				
Male	1020				
Female	940				
Unknown	2				

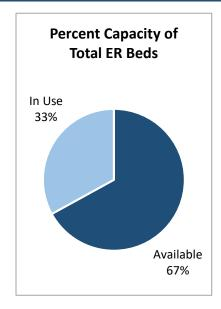
References

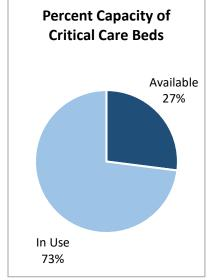
www.DoINeedaCOVID19Test.com www.dph.georgia.gov www.gema.ga.gov www.cdc.gov www.coronavirus.gov


COVID-19 Hotline

^{***}Does not include persons under investigation for COVID-19

*** Pulled from DPH's 1:00 p.m. Status Report







Adult Ventilator Statistics					
Capacity	2,833				
In Use	894 (32%)				
Availability	1,939 (68%)				

	ا	ER Beds		Critic	al Care E	Beds	Genera	ıl Inpatien	t Beds
	Сар	Use	Avail	Сар	Use	Avail	Сар	Use	Avail
Region A	133	30	103	47	30	17	464	220	244
Region B	185	34	151	156	89	67	721	574	147
Region C	210	54	156	174	104	70	815	698	117
Region D	1,007	458	549	1,196	873	323	4,833	3,404	1,429
Region E	142	40	102	70	58	12	614	441	173
Region F	304	87	217	230	186	44	1,496	1,164	332
Region G	231	92	139	182	144	38	1,291	973	318
Region H	90	12	78	40	28	12	270	147	123
Region I	142	51	91	105	83	22	777	504	273
Region J	301	103	198	204	178	26	1,014	758	256
Region K	161	26	135	162	91	71	158	496	262
Region L	107	26	81	76	56	20	497	329	168
Region M	84	26	58	60	30	30	325	239	86
Region N	251	71	180	214	168	46	1,236	1,002	234
TOTALS	3,348	1,110	2,238	2,916	2,118	798	15,111	10,949	4,162





Published May 29, 2020 2:07 pm

Changes are in RED

Situation Report #074

Most Impacted Counties

	•		
Counties	Cases	*Change	Fatalities
Fulton	4,425	100	224
Gwinnett	3,681	132	126
DeKalb	3,662	58	112
Cobb	2,971	47	168
Hall	2,459	18	46
Dougherty	1,762	-16	144
Clayton	1,208	9	45
Cherokee	880	20	32
Henry	681	13	22
Muscogee	594	6	17
Richmond	579	5	22
Douglas	537	15	24
Carroll	519	8	25
Habersham	518	5	20
Forsyth	510	8	12
Chatham	476	0	24
Bartow	470	11	38
Sumter	469	9	42
Colquitt	450	2	14
Bibb	449	5	25
Coweta	410	12	8
Mitchell	407	-3	32
Houston	364	2	16
Lee	361	-2	22
Unknown	1,274		0

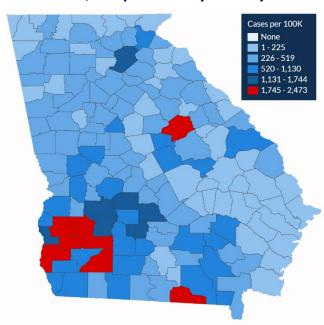
Based on patient county of residence when known *Change in cases from last report

Number in red indicates increase in cases

Cumulative Cases

	Positives	Fatalities
Georgia	45,670	1,974
U.S.	1,731,035	102,201
World	5,871,347	362,238

COVID-19 Confirmed Case Rate per 100,000 persons by County



*Current Confirmed COVID-19 Hospitalizations: 891

Hot Topic

Vaccines for Your Children

As communities reopen, it's essential for parents and doctors to work together to make sure children continue to be protected from deadly vaccine-preventable diseases.

On-time vaccination throughout childhood is vital because it helps provide immunity before children are exposed to potentially life-threatening diseases. Vaccines are tested to ensure that they are safe and effective for children to receive at the recommended ages.

Learn more at: https://bit.ly/2h9y4M7

Fatality Statistics			
Average Age	73.6 years old		
Age Range	17 to 90+ years old		
Male	1027		
Female	946		
Unknown 1			

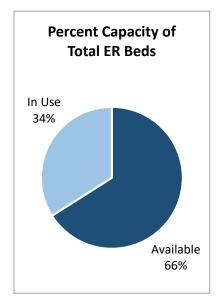
References

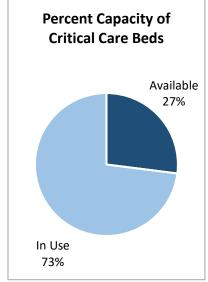
www.DoINeedaCOVID19Test.com www.dph.georgia.gov www.gema.ga.gov www.cdc.gov www.coronavirus.gov

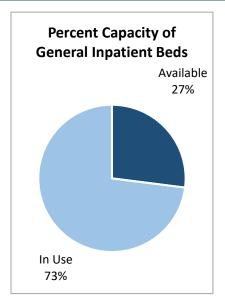
COVID-19 Hotline

^{***}Does not include persons under investigation for COVID-19

*** Pulled from DPH's 1:00 p.m. Status Report








Adult Ventilator Statistics			
Capacity	2,833		
In Use	886 (31%)		
Availability	1,947 (69%)		

	ER Beds		ER Beds Critical Care Beds		Beds	General Inpatient Beds			
	Сар	Use	Avail	Сар	Use	Avail	Сар	Use	Avail
Region A	133	22	111	47	27	20	464	209	255
Region B	185	55	130	156	94	62	729	535	194
Region C	210	66	144	174	107	67	815	690	125
Region D	1,007	468	539	1,196	858	338	4,841	3,490	1,351
Region E	142	39	103	70	59	11	633	465	168
Region F	304	102	202	230	190	40	1,495	1,190	305
Region G	231	76	155	182	138	44	1,291	961	330
Region H	90	17	73	40	33	7	269	148	121
Region I	142	49	93	105	85	20	777	504	273
Region J	301	94	207	204	180	24	1,014	750	264
Region K	161	36	125	162	90	72	776	499	277
Region L	107	31	76	76	54	22	497	363	134
Region M	84	24	60	60	32	28	325	232	93
Region N	251	70	181	211	174	37	1,218	1,000	218
TOTALS	3,348	1,149	2,199	2,913	2,121	792	15,144	11,036	4,108





Published May 30, 2020 2:00 pm

Changes are in RED

Situation Report #075

Most Impacted Counties

	•		
Counties	Cases	*Change	Fatalities
Fulton	4,505	+80	230
Gwinnett	3,768	+87	127
DeKalb	3,731	+69	112
Cobb	3,002	+31	171
Hall	2,467	+8	47
Dougherty	1,770	+8	145
Clayton	1,215	+7	45
Cherokee	887	+7	33
Henry	688	+7	22
Muscogee	603	+9	17
Richmond	595	+16	22
Douglas	538	+1	25
Habersham	520	+2	23
Carroll	518	-1	24
Forsyth	512	+2	12
Chatham	500	+24	24
Bartow	478	+8	38
Sumter	476	+7	43
Colquitt	465	+15	14
Bibb	450	+1	27
Coweta	415	+5	8
Mitchell	408	+1	32
Houston	366	+2	17
Lee	361	0	22
Unknown	1,208		0

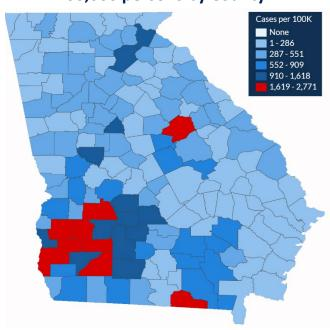
Based on patient county of residence when known *Change in cases from last report

Number in red indicates increase in cases

Cumulative Cases

	Positives	Fatalities
Georgia	46,286	2,003
U.S.	1,756,170	103,153
World	5,988,416	366,654

COVID-19 Confirmed Case Rate per 100,000 persons by County



*Current Confirmed COVID-19 Hospitalizations: 850

Hot Topic

Vaccines for Your Children

As communities reopen, it's essential for parents and doctors to work together to make sure children continue to be protected from deadly vaccine-preventable diseases.

On-time vaccination throughout childhood is vital because it helps provide immunity before children are exposed to potentially life-threatening diseases. Vaccines are tested to ensure that they are safe and effective for children to receive at the recommended ages.

Learn more at: https://bit.ly/2h9y4M7

Fatality Statistics			
Average Age	73.6 years old		
Age Range	17 to 90+ years old		
Male	1,042		
Female	960		
Unknown 1			


References

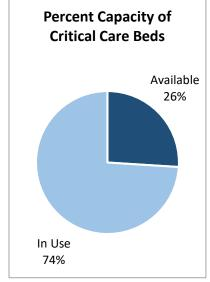
www.DolNeedaCOVID19Test.com www.dph.georgia.gov www.gema.ga.gov www.cdc.gov www.coronavirus.gov

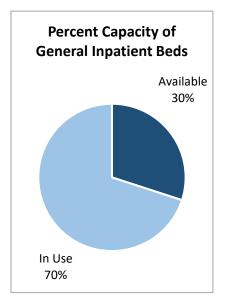
COVID-19 Hotline

^{***}Does not include persons under investigation for COVID-19

*** Pulled from DPH's 1:00 p.m. Status Report







Adult Ventilator Statistics			
Capacity	2,834		
In Use	874 (31%)		
Availability	1,960 (69%)		

	ER Beds		ER Beds Critical Care Beds		Beds	General Inpatient Beds			
	Сар	Use	Avail	Сар	Use	Avail	Сар	Use	Avail
Region A	133	37	96	47	30	17	464	191	273
Region B	185	111	74	147	93	54	741	511	230
Region C	210	55	155	174	105	69	815	607	208
Region D	1,007	427	580	1,195	916	279	4,836	3,479	1,357
Region E	142	44	98	70	59	11	633	438	195
Region F	304	92	212	230	198	32	1,495	1,122	373
Region G	231	63	168	182	123	59	1,291	927	364
Region H	90	18	72	40	34	6	269	146	123
Region I	142	49	96	105	83	22	777	496	281
Region J	301	116	185	204	171	33	1,014	742	272
Region K	161	54	107	162	84	78	785	467	318
Region L	107	25	82	76	56	20	497	286	211
Region M	84	25	59	60	30	30	325	210	115
Region N	251	91	160	212	179	33	1,249	977	272
TOTALS	3,348	1,204	2,144	2,904	2,161	743	15,191	10,599	4,592





Published May 31, 2020 1:46 pm

Changes are in RED

Situation Report #076

Most Impacted Counties

Counties	Cases	*Change	Fatalities
Fulton	4,519	+14	233
Gwinnett	3,775	+7	128
DeKalb	3,733	+2	119
Cobb	3,025	+23	174
Hall	2,467	0	47
Dougherty	1,770	0	148
Clayton	1,221	+6	48
Cherokee	908	+21	33
Henry	689	+1	22
Muscogee	606	+3	17
Richmond	595	0	22
Douglas	543	+5	25
Carroll	525	+7	24
Habersham	520	0	23
Forsyth	512	0	12
Chatham	501	+1	24
Bartow	478	0	39
Sumter	475	-1	44
Colquitt	467	+2	14
Bibb	453	+3	28
Coweta	416	+1	9
Mitchell	409	+1	32
Houston	366	0	17
Whitfield	366	+21	7
Unknown	1,694		1

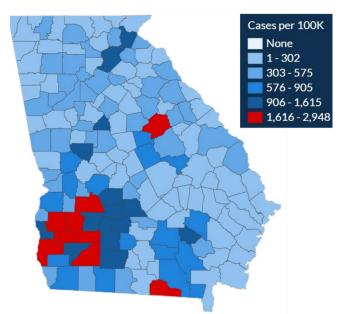
Based on patient county of residence when known *Change in cases from last report

Number in red indicates increase in cases

Cumulative Cases

	Positives	Fatalities
Georgia	46,986	2,042
U.S.	1,773,106	103,853
World	6,104,980	370,078

COVID-19 Confirmed Case Rate per 100,000 persons by County



*Current Confirmed COVID-19 Hospitalizations: 853

Hot Topic

Vaccines for Your Children

As communities reopen, it's essential for parents and doctors to work together to make sure children continue to be protected from deadly vaccine-preventable diseases.

On-time vaccination throughout childhood is vital because it helps provide immunity before children are exposed to potentially life-threatening diseases. Vaccines are tested to ensure that they are safe and effective for children to receive at the recommended ages.

Learn more at: https://bit.ly/2h9y4M7

Fatality Statistics				
Average Age	73.8 years old			
Age Range	17 to 90+ years old			
Male	1,066			
Female	975			
Unknown	1			

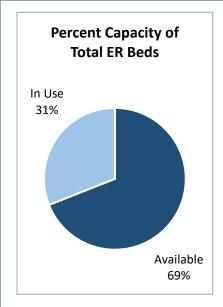
References

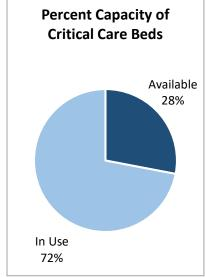
www.DolNeedaCOVID19Test.com www.dph.georgia.gov www.gema.ga.gov www.cdc.gov www.coronavirus.gov

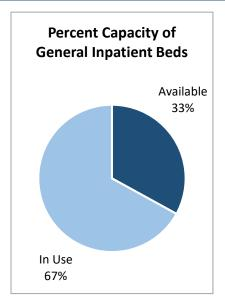
COVID-19 Hotline

^{***}Does not include persons under investigation for COVID-19

*** Pulled from DPH's 1:00 p.m. Status Report







Adult Ventilator Statistics			
Capacity	2,840		
In Use	862 (30%)		
Availability	1,978 (70%)		

	ER Beds		Critic	Critical Care Beds			General Inpatient Beds		
	Сар	Use	Avail	Сар	Use	Avail	Сар	Use	Avail
Region A	133	32	101	47	30	17	464	159	305
Region B	185	21	164	147	93	54	741	516	225
Region C	210	54	156	174	89	85	815	629	186
Region D	1,007	399	608	1,197	889	308	4,826	3,189	1,637
Region E	142	35	107	70	60	10	633	429	204
Region F	304	85	219	230	201	29	1,495	1,103	392
Region G	231	76	155	182	114	68	1,291	885	406
Region H	90	16	74	40	37	3	264	134	130
Region I	142	47	95	107	93	14	777	449	328
Region J	301	105	201	204	174	30	1,014	722	292
Region K	161	38	123	171	78	93	758	440	318
Region L	107	19	88	76	53	23	497	284	213
Region M	84	21	63	60	32	28	325	210	115
Region N	251	92	159	208	164	44	1,243	928	315
TOTALS	3,348	1,040	2,313	2,913	2,107	806	15,143	10,077	5,066





Published June 1, 2020 3:10 pm

Changes are in RED

Situation Report #077

Most Impacted Counties

	•		
Counties	Cases	*Change	Fatalities
Fulton	4,547	+28	235
Gwinnett	3,812	+37	130
DeKalb	3,755	+22	120
Cobb	3,035	+10	179
Hall	2,485	+18	49
Dougherty	1,772	+2	149
Clayton	1,233	+12	50
Cherokee	907	-1	33
Henry	693	+4	23
Muscogee	628	+22	17
Richmond	598	+3	25
Douglas	544	+1	25
Carroll	526	+1	24
Habersham	521	+1	23
Forsyth	517	+5	12
Chatham	506	+5	25
Bartow	478	0	39
Sumter	477	+2	44
Colquitt	471	+4	15
Bibb	461	+8	28
Coweta	418	+2	9
Mitchell	411	+2	32
Whitfield	382	+16	7
Houston	368	+2	17
Unknown	1,690		1

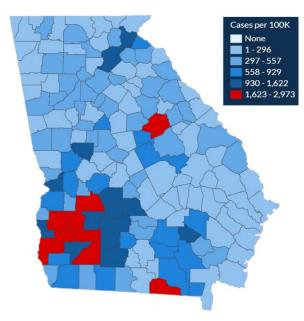
Based on patient county of residence when known *Change in cases from last report

Number in red indicates increase in cases

Cumulative Cases

	Positives	Fatalities
Georgia	47,618	2,074
U.S.	1,797,457	104,584
World	6,222,709	373,234

COVID-19 Confirmed Case Rate per 100,000 persons by County



*Current Confirmed COVID-19 Hospitalizations: 841

Hot Topic

All Georgians Eligible for Free COVID-19 Testing

All Georgians are eligible for free COVID-19 testing, regardless of whether or not symptoms are present.

Individuals seeking to be tested must make an appointment by contacting their local Health Department or healthcare provider. A list of Direct Patient Lines for local Health Departments can be found on the Georgia Department of Public Health homepage, and a list of testing site locations can be found at the link below.

https://dph.georgia.gov/locations/covid-19-testingsite

Fatality Statistics						
Average Age	73.9 years old					
Age Range 17 to 90+ years						
Male 1,086						
Female	988					
Unknown 0						

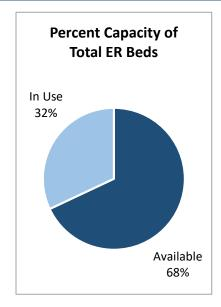
References

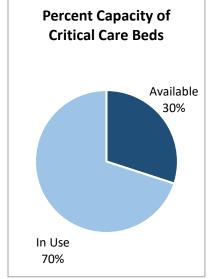
www.DoINeedaCOVID19Test.com www.dph.georgia.gov www.gema.ga.gov www.cdc.gov www.coronavirus.gov

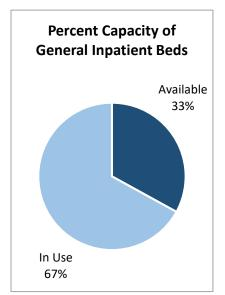
COVID-19 Hotline

^{**}Does not include persons under investigation for COVID-19

^{***} Pulled from DPH's 1:00 p.m. Status Report







Adult Ventilator Statistics							
Capacity	2,839						
In Use	839 (30%)						
Availability	2,000 (70%)						

	ER Beds		Critic	Critical Care Beds		General Inpatient Beds			
	Сар	Use	Avail	Сар	Use	Avail	Сар	Use	Avail
Region A	133	28	105	47	31	16	464	174	290
Region B	185	28	157	146	93	53	743	484	259
Region C	210	63	147	174	98	76	815	634	181
Region D	1,007	409	598	1,198	825	373	4,837	3,216	1,621
Region E	142	32	110	70	51	19	632	422	210
Region F	304	69	235	230	199	31	1,495	1,108	387
Region G	231	95	136	182	115	67	1,291	887	404
Region H	90	16	74	40	35	5	272	139	133
Region I	142	52	90	107	90	17	777	493	284
Region J	301	96	201	204	177	27	1,014	732	282
Region K	161	51	110	162	70	92	767	468	299
Region L	107	23	84	76	51	25	497	277	220
Region M	84	32	52	60	34	26	325	206	119
Region N	251	82	169	210	170	40	1,255	920	335
TOTALS	3,348	1,076	2,268	2,906	2,039	867	15,184	10,160	5,024





Published June 2, 2020 4:07 pm

Changes are in RED

Situation Report #078

Most Impacted Counties

	-		
Counties	Cases	*Change	Fatalities
Fulton	4,638	+91	242
Gwinnett	3,891	+79	133
DeKalb	3,803	+48	121
Cobb	3,056	+21	183
Hall	2,508	+23	50
Dougherty	1,784	+12	149
Clayton	1,238	+5	51
Cherokee	911	+4	33
Henry	695	+2	23
Muscogee	637	+9	18
Richmond	598	0	25
Douglas	549	+5	25
Forsyth	532	+15	12
Habersham	530	+9	23
Carroll	524	-2	24
Chatham	518	+12	26
Sumter	489	+12	44
Bartow	485	+7	38
Colquitt	484	+13	15
Bibb	472	+11	29
Coweta	422	+4	9
Mitchell	413	+2	32
Whitfield	391	+9	7
Houston	376	+8	17
Unknown	1,561		0

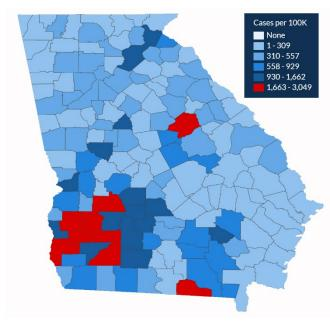
Based on patient county of residence when known *Change in cases from last report

Number in red indicates increase in cases

Cumulative Cases

	Positives	Fatalities
Georgia	48,207	2,102
U.S.	1,820,523	105,644
World	6,325,303	377,460

COVID-19 Confirmed Case Rate per 100,000 persons by County



^{*}Current Confirmed COVID-19 Hospitalizations: 828

Hot Topic

Preparing for Hurricane Season During the COVID-19 Pandemic

As you are taking precautions to keep yourself and your family safe from the coronavirus (COVID-19) pandemic, it is important to stay prepared for other disasters. Hurricane season began on June 1, and the time to prepare is now.

While many preparedness tools available to you are the same, certain actions may look different while COVID-19 remains a concern. FEMA has updated guidelines for preparing for hurricane season.

Check out the updated guidelines here: https://www.ready.gov/hurricanes.

Fatality Statistics						
Average Age 73.9 years old						
Age Range	17 to 90+ years old					
Male	1,096					
Female	1,006					

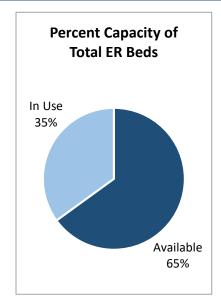
References

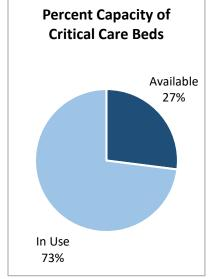
www.DolNeedaCOVID19Test.com www.dph.georgia.gov www.gema.ga.gov www.cdc.gov www.coronavirus.gov

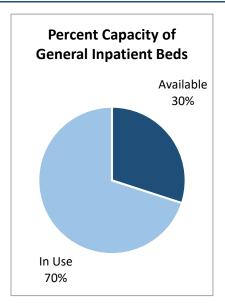
COVID-19 Hotline

^{***}Does not include persons under investigation for COVID-19

*** Pulled from DPH's 3:11 p.m. Status Report







Adult Ventilator Statistics							
Capacity	2,837						
In Use	839 (30%)						
Availability	1,998 (70%)						

	ER Beds		Critic	Critical Care Beds		General Inpatient Beds			
	Сар	Use	Avail	Сар	Use	Avail	Сар	Use	Avail
Region A	133	27	106	47	31	16	464	163	301
Region B	237	70	167	156	95	61	718	286	429
Region C	210	53	157	174	104	70	815	631	184
Region D	1,007	456	551	1,191	855	336	4,830	3,537	1,293
Region E	142	34	108	70	51	19	619	442	177
Region F	304	78	226	230	206	24	1,494	1,174	320
Region G	231	103	128	182	127	55	1,291	943	348
Region H	90	13	77	40	31	9	272	147	125
Region I	142	53	89	106	93	13	777	508	269
Region J	301	126	175	204	178	26	1,014	773	241
Region K	161	41	120	162	87	75	767	497	270
Region L	107	34	73	76	53	23	497	317	180
Region M	84	20	64	60	31	29	325	239	86
Region N	251	77	174	215	187	28	1,252	966	286
TOTALS	3,400	1,185	2,215	2,913	2,129	784	15,135	10,626	4,509





Published June 3, 2020 4:07 pm

Changes are in RED

Situation Report #079

Most Impacted Counties

Cases	*Change	Fatalities
4,688	+50	244
4,063	+172	135
3,874	+71	122
3,097	+41	186
2,539	+31	50
1,790	+6	149
1,260	+22	51
923	+12	33
716	+21	23
673	+36	18
606	+8	25
556	+7	25
538	+8	23
535	+11	26
534	+2	12
522	+4	26
496	+11	39
490	+1	44
488	+4	15
481	+9	29
432	+10	9
415	+2	32
408	+17	7
381	+5	18
1,338		0
	4,688 4,063 3,874 3,097 2,539 1,790 1,260 923 716 673 606 556 538 535 534 522 496 490 488 481 432 415 408 381	4,688 +50 4,063 +172 3,874 +71 3,097 +41 2,539 +31 1,790 +6 1,260 +22 923 +12 716 +21 673 +36 606 +8 556 +7 538 +8 535 +11 534 +2 522 +4 496 +11 490 +1 488 +4 481 +9 432 +10 415 +2 408 +17 381 +5

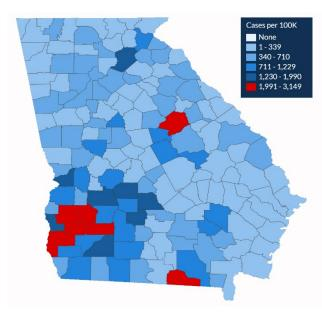
Based on patient county of residence when known *Change in cases from last report

Number in red indicates increase in cases

Cumulative Cases

	Positives	Fatalities
Georgia	48,894	2,123
U.S.	1,841,629	106,696
World	6,445,457	382,451

COVID-19 Confirmed Case Rate per 100,000 persons by County



^{*}Current Confirmed COVID-19 Hospitalizations: 815

Hot Topic

Preparing for Hurricane Season During the COVID-19 Pandemic

As you are taking precautions to keep yourself and your family safe from the coronavirus (COVID-19) pandemic, it is important to stay prepared for other disasters. Hurricane season began on June 1, and the time to prepare is now.

While many preparedness tools available to you are the same, certain actions may look different while COVID-19 remains a concern. FEMA has updated guidelines for preparing for hurricane season.

Check out the updated guidelines here:

https://www.ready.gov/hurricanes.

Fatality Statistics				
Average Age	73.9 years old			
Age Range	17 to 90+ years old			
Male	1,110			
Female	1,013			

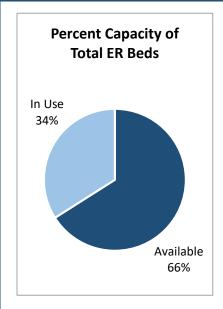
References

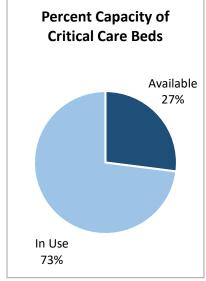
www.DolNeedaCOVID19Test.com www.dph.georgia.gov www.gema.ga.gov www.cdc.gov www.coronavirus.gov

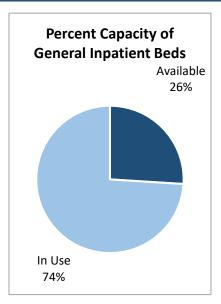
COVID-19 Hotline

^{***}Does not include persons under investigation for COVID-19

*** Pulled from DPH's 3:00 p.m. Status Report







Adult Ventilator Statistics				
Capacity	2,834			
In Use	864 (30%)			
Availability	1,970 (70%)			

	ER Beds		Critic	al Care E	Beds	Genera	ıl Inpatien	t Beds	
	Сар	Use	Avail	Сар	Use	Avail	Сар	Use	Avail
Region A	133	24	109	47	29	18	464	198	266
Region B	237	34	203	154	95	59	750	597	153
Region C	210	54	156	174	90	84	813	665	148
Region D	1,007	524	483	1,194	890	304	4,844	3,564	1,280
Region E	142	30	112	70	57	13	611	454	457
Region F	304	68	236	230	193	37	1,495	1,212	283
Region G	231	79	152	182	130	52	1,291	964	327
Region H	90	21	69	40	34	6	272	157	115
Region I	142	53	89	105	92	13	777	529	248
Region J	301	114	187	204	178	26	1,014	776	238
Region K	161	36	125	162	92	70	767	497	270
Region L	107	19	88	76	60	16	497	330	167
Region M	84	19	65	74	38	36	325	226	99
Region N	251	67	184	218	174	44	1,257	997	260
TOTALS	3,400	1,142	2,258	2,930	2,152	778	15,177	11,166	4,011





Published June 4, 2020 4:00 pm

Changes are in RED

Situation Report #080

Most Impacted Counties

	•		
Counties	Cases	*Change	Fatalities
Fulton	4,724	+36	250
Gwinnett	4,267	+204	135
DeKalb	3,939	+65	122
Cobb	3,165	+68	190
Hall	2,566	+27	50
Dougherty	1,794	+4	149
Clayton	1,282	+22	51
Cherokee	934	+11	33
Henry	742	+26	23
Muscogee	697	+24	21
Richmond	609	+3	25
Douglas	571	+15	25
Carroll	568	+33	28
Habersham	545	+7	24
Forsyth	535	+1	12
Chatham	525	+3	27
Colquitt	523	+35	15
Bartow	504	+8	39
Bibb	494	+13	29
Sumter	490	0	44
Coweta	440	+8	9
Whitfield	427	+19	7
Mitchell	416	+1	32
Houston	390	+9	19
Unknown	1,196		0

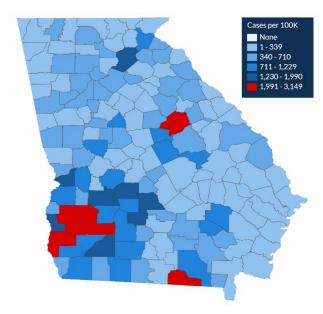
Based on patient county of residence when known *Change in cases from last report

Number in red indicates increase in cases

Cumulative Cases

	Positives	Fatalities
Georgia	49,847	2,147
U.S.	1,861,966	107,915
World	6,573,286	387,898

COVID-19 Confirmed Case Rate per 100,000 persons by County



^{*}Current Confirmed COVID-19 Hospitalizations: 807

Hot Topic

Preparing for Hurricane Season During the COVID-19 Pandemic

As you are taking precautions to keep yourself and your family safe from the coronavirus (COVID-19) pandemic, it is important to stay prepared for other disasters. Hurricane season began on June 1, and the time to prepare is now.

While many preparedness tools available to you are the same, certain actions may look different while COVID-19 remains a concern. FEMA has updated guidelines for preparing for hurricane season.

Check out the updated guidelines here: https://www.ready.gov/hurricanes.

Fatality Statistics				
Median Age	74 years old			
Age Range	17 to 90+ years old			
Male	1,121			
Female	1,025			
Unknown	1			

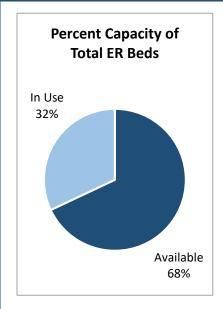
References

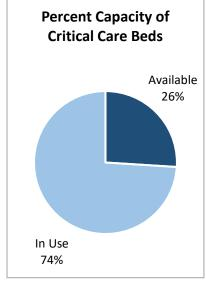
www.DoINeedaCOVID19Test.com www.dph.georgia.gov www.gema.ga.gov www.cdc.gov www.coronavirus.gov

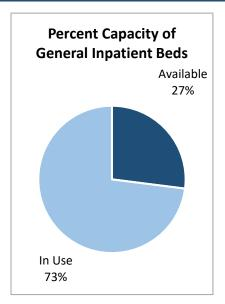
COVID-19 Hotline

^{***}Does not include persons under investigation for COVID-19

*** Pulled from DPH's 3:00 p.m. Status Report







Adult Ventilator Statistics				
Capacity	2,830			
In Use	832 (29%)			
Availability	1,998 (70%)			

	ı	ER Beds		Critic	al Care E	Beds	Genera	l Inpatien	t Beds
	Сар	Use	Avail	Сар	Use	Avail	Сар	Use	Avail
Region A	133	25	108	47	29	18	464	199	265
Region B	185	23	162	156	103	53	765	567	198
Region C	210	51	159	174	96	78	813	644	169
Region D	1,007	445	562	1,187	904	283	4,833	3,571	1,262
Region E	142	40	102	70	56	14	633	459	174
Region F	304	90	214	230	195	35	1,490	1,213	277
Region G	231	73	158	182	127	55	1,291	930	361
Region H	90	16	74	40	34	6	266	142	124
Region I	142	56	86	105	95	10	777	551	226
Region J	301	86	215	204	174	30	1,014	802	212
Region K	161	43	118	162	88	74	770	512	258
Region L	107	25	82	76	49	27	497	337	160
Region M	84	34	50	60	37	23	325	226	99
Region N	251	80	171	219	177	42	1,254	988	266
TOTALS	3,348	1,087	2,261	2,912	2,164	748	15,192	11,141	4,051





Published June 5, 2020 4:00 pm

Changes are in RED

Situation Report #081

Most Impacted Counties

	•		
Counties	Cases	*Change	Fatalities
Fulton	4,790	66	250
Gwinnett	4,372	105	136
DeKalb	3,986	47	124
Cobb	3,223	58	194
Hall	2,596	30	50
Dougherty	1,796	2	149
Clayton	1,310	28	52
Cherokee	944	10	34
Henry	751	9	22
Muscogee	750	53	21
Richmond	619	10	27
Douglas	583	12	25
Carroll	578	10	28
Habersham	549	4	25
Colquitt	545	22	15
Chatham	542	17	28
Forsyth	541	6	12
Bartow	514	10	39
Bibb	502	8	30
Sumter	493	3	45
Coweta	458	18	9
Whitfield	438	11	7
Mitchell	416	0	34
Troup	395	32	11
Unknown	1,043		2

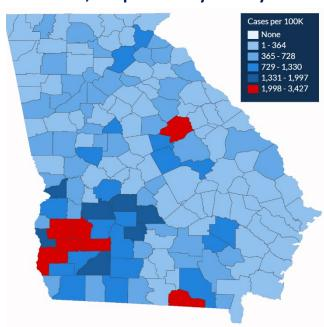
Based on patient county of residence when known *Change in cases from last report

Number in red indicates increase in cases

Cumulative Cases

	Positives	Fatalities
Georgia	50,621	2,174
U.S.	1,886,555	108,768
World	6,752,248	393,555

COVID-19 Confirmed Case Rate per 100,000 persons by County



*Current Confirmed COVID-19 Hospitalizations: 790

***Does not include persons under investigation for COVID-19

*** Pulled from DPH's 3:00 p.m. Status Report

Hot Topic

Preparing for Hurricane Season During the COVID-19 Pandemic

As you are taking precautions to keep yourself and your family safe from the coronavirus (COVID-19) pandemic, it is important to stay prepared for other disasters. Hurricane season began on June 1, and the time to prepare is now.

While many preparedness tools available to you are the same, certain actions may look different while COVID-19 remains a concern. FEMA has updated guidelines for preparing for hurricane season.

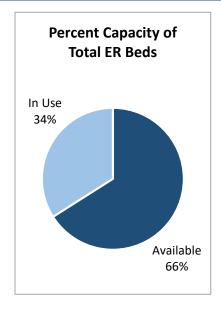
Check out the updated guidelines here: https://www.ready.gov/hurricanes.


Fatality Statistics				
Median Age	76 years old			
Age Range	17 to 90+ years old			
Male	1,139			
Female	1,035			
Unknown	1			

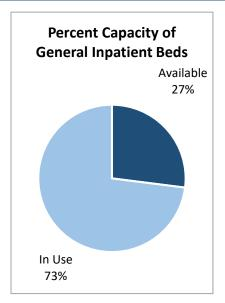
References

www.DolNeedaCOVID19Test.com www.dph.georgia.gov www.gema.ga.gov www.cdc.gov www.coronavirus.gov

COVID-19 Hotline







Adult Ventilator Statistics						
Capacity	2,789					
In Use	825 (30%)					
Availability	1,964 (70%)					

	ER Beds			Critical Care Beds			General Inpatient Beds		
	Сар	Use	Avail	Сар	Use	Avail	Сар	Use	Avail
Region A	133	33	100	47	35	12	464	206	258
Region B	185	32	153	156	106	50	760	579	181
Region C	210	76	134	174	108	66	813	630	183
Region D	1,007	430	577	1,191	882	309	4,836	3,584	1,252
Region E	142	34	108	70	53	17	632	462	170
Region F	304	113	191	230	205	25	1,491	1,241	250
Region G	231	71	160	182	131	51	1,291	919	372
Region H	90	13	77	40	30	10	272	142	130
Region I	142	61	81	105	86	19	777	526	251
Region J	301	123	178	204	168	36	1,014	812	202
Region K	161	43	118	162	84	78	771	514	257
Region L	107	22	85	76	55	21	497	326	171
Region M	84	25	59	74	31	43	325	226	99
Region N	251	70	181	219	188	31	1,251	965	286
TOTALS	3,348	1,146	2,202	2,930	2,162	768	15,194	11,132	4,062





Published June 6, 2020 8:39 pm

Changes are in RED

Situation Report #082

Most Impacted Counties

Counties	Cases	*Change	Fatalities
Fulton	4,822	+32	252
Gwinnett	4,433	+61	137
DeKalb	4,008	+22	125
Cobb	3,242	+19	193
Hall	2,615	+19	50
Dougherty	1,803	+7	149
Clayton	1,323	+13	51
Cherokee	958	+14	34
Muscogee	776	+26	21
Henry	756	+5	22
Richmond	627	+8	30
Douglas	593	+9	25
Carroll	580	+2	28
Colquitt	568	+23	15
Habersham	556	+7	25
Forsyth	546	+5	12
Chatham	545	+3	27
Bartow	521	+7	39
Bibb	504	+2	30
Sumter	493	0	45
Coweta	463	+5	9
Whitfield	462	+24	7
Lowndes	434	+49	4
Mitchell	417	+1	34
Unknown	1,127		2

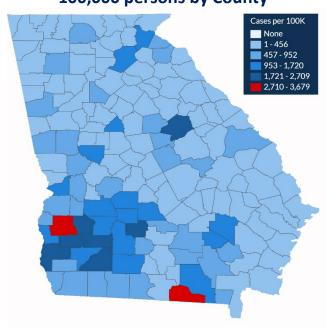
Based on patient county of residence when known *Change in cases from last report

Number in red indicates increase in cases

Cumulative Cases

	Positives	Fatalities
Georgia	51,359	2,178
U.S.	1,919,430	109,791
World	6,855,858	398,321

COVID-19 Confirmed Case Rate per 100,000 persons by County



^{*}Current Confirmed COVID-19 Hospitalizations: 788

Hot Topic

Preparing for Hurricane Season During the COVID-19 Pandemic

As you are taking precautions to keep yourself and your family safe from the coronavirus (COVID-19) pandemic, it is important to stay prepared for other disasters. Hurricane season began on June 1, and the time to prepare is now.

While many preparedness tools available to you are the same, certain actions may look different while COVID-19 remains a concern. FEMA has updated guidelines for preparing for hurricane season.

Check out the updated guidelines here: https://www.ready.gov/hurricanes.

Fatality Statistics						
Median Age	76 years old					
Age Range	17 to 90+ years old					
Male	1,143					
Female	1,034					
Unknown	1					

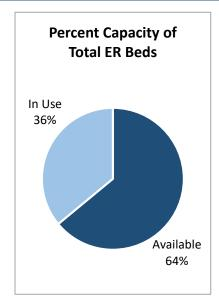
References

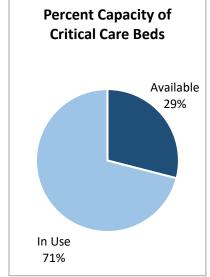
www.DolNeedaCOVID19Test.com www.dph.georgia.gov www.gema.ga.gov www.cdc.gov www.coronavirus.gov

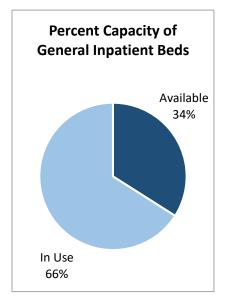
COVID-19 Hotline

^{***}Does not include persons under investigation for COVID-19

*** Pulled from DPH's 6:14 p.m. Status Report







Adult Ventilator Statistics						
Capacity	2,781					
In Use	854 (31%)					
Availability	1,927 (69%)					

	ER Beds			ER Beds Critical Care Beds		Beds	General Inpatient Beds		
	Сар	Use	Avail	Сар	Use	Avail	Сар	Use	Avail
Region A	133	32	101	47	30	17	470	184	286
Region B	185	27	158	156	98	58	745	574	171
Region C	210	66	144	174	92	82	813	581	232
Region D	1,007	481	526	1,192	881	311	4,839	3,430	1,409
Region E	142	31	111	70	50	20	632	447	185
Region F	304	106	198	230	208	22	1,491	1,162	329
Region G	231	89	142	182	128	54	1,291	940	351
Region H	90	14	76	40	28	12	271	132	139
Region I	142	53	89	105	71	34	777	536	241
Region J	301	119	182	204	164	40	1,014	748	266
Region K	161	49	112	171	80	91	758	490	268
Region L	107	21	86	76	51	25	497	315	182
Region M	84	30	54	74	32	42	325	218	107
Region N	251	95	156	223	182	41	1,252	949	303
TOTALS	3,348	1,213	2,135	2,944	2,095	849	15,175	10,076	4,469





Published June 7, 2020 4:26 pm

Changes are in RED

Situation Report #083

Most Impacted Counties

Counties Cases *Change Fatalities Fulton 4,823 +1 252 Gwinnett 4,440 +7 137 DeKalb 4,012 +4 125 Cobb 3,249 +7 193 Hall 2,616 +1 50 Dougherty 1,803 0 149 Clayton 1,328 +5 51 Cherokee 959 +1 34 Muscogee 776 0 21 Henry 756 0 22 Richmond 627 0 30 Douglas 592 -1 25 Carroll 580 0 28
Gwinnett 4,440 +7 137 DeKalb 4,012 +4 125 Cobb 3,249 +7 193 Hall 2,616 +1 50 Dougherty 1,803 0 149 Clayton 1,328 +5 51 Cherokee 959 +1 34 Muscogee 776 0 21 Henry 756 0 22 Richmond 627 0 30 Douglas 592 -1 25
DeKalb 4,012 +4 125 Cobb 3,249 +7 193 Hall 2,616 +1 50 Dougherty 1,803 0 149 Clayton 1,328 +5 51 Cherokee 959 +1 34 Muscogee 776 0 21 Henry 756 0 22 Richmond 627 0 30 Douglas 592 -1 25
Cobb 3,249 +7 193 Hall 2,616 +1 50 Dougherty 1,803 0 149 Clayton 1,328 +5 51 Cherokee 959 +1 34 Muscogee 776 0 21 Henry 756 0 22 Richmond 627 0 30 Douglas 592 -1 25
Hall 2,616 +1 50 Dougherty 1,803 0 149 Clayton 1,328 +5 51 Cherokee 959 +1 34 Muscogee 776 0 21 Henry 756 0 22 Richmond 627 0 30 Douglas 592 -1 25
Dougherty 1,803 0 149 Clayton 1,328 +5 51 Cherokee 959 +1 34 Muscogee 776 0 21 Henry 756 0 22 Richmond 627 0 30 Douglas 592 -1 25
Clayton 1,328 +5 51 Cherokee 959 +1 34 Muscogee 776 0 21 Henry 756 0 22 Richmond 627 0 30 Douglas 592 -1 25
Cherokee 959 +1 34 Muscogee 776 0 21 Henry 756 0 22 Richmond 627 0 30 Douglas 592 -1 25
Muscogee 776 0 21 Henry 756 0 22 Richmond 627 0 30 Douglas 592 -1 25
Henry 756 0 22 Richmond 627 0 30 Douglas 592 -1 25
Richmond 627 0 30 Douglas 592 -1 25
Douglas 592 -1 25
Carroll 580 0 28
Colquitt 568 0 15
Habersham 557 +1 25
Forsyth 546 0 12
Chatham 545 0 27
Bartow 522 +1 39
Bibb 503 -1 30
Sumter 494 +1 45
Whitfield 494 +32 7
Coweta 463 0 9
Lowndes 441 +7 4
Troup 426 +10 11
Unknown 1,403 2

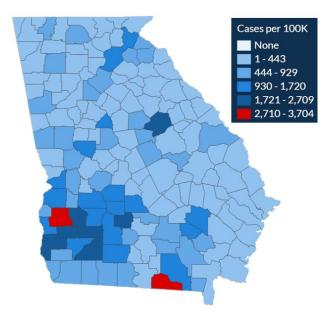
Based on patient county of residence when known *Change in cases from last report

Number in red indicates increase in cases

Cumulative Cases

	Positives	Fatalities
Georgia	51,898	2,180
U.S.	1,927,428	110,037
World	6,953,808	401,106

COVID-19 Confirmed Case Rate per 100,000 persons by County



*Current Confirmed COVID-19 Hospitalizations: 783

***Does not include persons under investigation for COVID-19

*** Pulled from DPH's 3 p.m. Status Report

Hot Topic

Preparing for Hurricane Season During the COVID-19 Pandemic

As you are taking precautions to keep yourself and your family safe from the coronavirus (COVID-19) pandemic, it is important to stay prepared for other disasters. Hurricane season began on June 1, and the time to prepare is now.

While many preparedness tools available to you are the same, certain actions may look different while COVID-19 remains a concern. FEMA has updated guidelines for preparing for hurricane season.

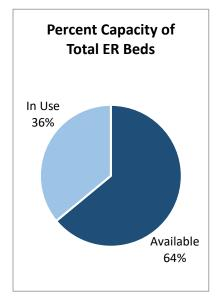
Check out the updated guidelines here: https://www.readv.gov/hurricanes.

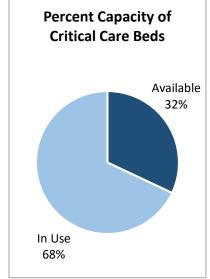
Fatality Statistics							
Average Age	73.8 years old						
Age Range	17 to 90+ years old						
Male	1,145						
Female	1,034						
Unknown	1						

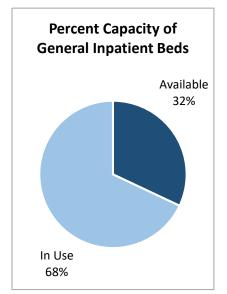
References

www.DolNeedaCOVID19Test.com www.dph.georgia.gov www.gema.ga.gov www.cdc.gov www.coronavirus.gov

COVID-19 Hotline







Adult Ventilator Statistics						
Capacity	2,781					
In Use	841 (30%)					
Availability	1,940 (70%)					

	ER Beds			Critical Care Beds			General Inpatient Beds		
	Сар	Use	Avail	Сар	Use	Avail	Сар	Use	Avail
Region A	133	34	99	47	28	19	469	196	273
Region B	185	71	114	156	96	60	745	554	191
Region C	210	63	147	174	91	83	813	578	235
Region D	1,007	469	538	1,194	831	363	4,828	3,247	1,581
Region E	142	37	105	70	44	26	632	400	232
Region F	304	85	219	230	205	25	1,491	1,139	352
Region G	231	113	118	190	124	66	1,291	941	350
Region H	90	16	74	40	27	13	263	114	149
Region I	142	51	91	105	77	28	777	524	253
Region J	301	92	209	204	154	50	1,014	714	300
Region K	161	41	120	171	76	95	776	477	299
Region L	107	28	79	76	45	31	497	336	161
Region M	84	27	57	74	32	42	325	214	111
Region N	251	83	168	222	177	45	1,229	904	325
TOTALS	3,348	1,210	2,138	2,953	2,007	946	15,150	10,338	4,812





Published June 8, 2020 3:42 pm

Changes are in RED

Situation Report #084

Most Impacted Counties

Counties Cases *Change Fatalities Fulton 4,887 +64 256 Gwinnett 4,598 +158 139 DeKalb 4,054 +42 125 Cobb 3,298 +49 196 Hall 2,642 +26 50 Dougherty 1,806 +3 149 Clayton 1,343 +15 52 Cherokee 975 +16 35 Muscogee 808 +32 22 Henry 767 +11 22 Richmond 645 +18 32 Douglas 601 +9 25 Carroll 585 +5 28 Colquitt 569 +1 15
Gwinnett 4,598 +158 139 DeKalb 4,054 +42 125 Cobb 3,298 +49 196 Hall 2,642 +26 50 Dougherty 1,806 +3 149 Clayton 1,343 +15 52 Cherokee 975 +16 35 Muscogee 808 +32 22 Henry 767 +11 22 Richmond 645 +18 32 Douglas 601 +9 25 Carroll 585 +5 28
DeKalb 4,054 +42 125 Cobb 3,298 +49 196 Hall 2,642 +26 50 Dougherty 1,806 +3 149 Clayton 1,343 +15 52 Cherokee 975 +16 35 Muscogee 808 +32 22 Henry 767 +11 22 Richmond 645 +18 32 Douglas 601 +9 25 Carroll 585 +5 28
Cobb 3,298 +49 196 Hall 2,642 +26 50 Dougherty 1,806 +3 149 Clayton 1,343 +15 52 Cherokee 975 +16 35 Muscogee 808 +32 22 Henry 767 +11 22 Richmond 645 +18 32 Douglas 601 +9 25 Carroll 585 +5 28
Hall 2,642 +26 50 Dougherty 1,806 +3 149 Clayton 1,343 +15 52 Cherokee 975 +16 35 Muscogee 808 +32 22 Henry 767 +11 22 Richmond 645 +18 32 Douglas 601 +9 25 Carroll 585 +5 28
Dougherty 1,806 +3 149 Clayton 1,343 +15 52 Cherokee 975 +16 35 Muscogee 808 +32 22 Henry 767 +11 22 Richmond 645 +18 32 Douglas 601 +9 25 Carroll 585 +5 28
Clayton 1,343 +15 52 Cherokee 975 +16 35 Muscogee 808 +32 22 Henry 767 +11 22 Richmond 645 +18 32 Douglas 601 +9 25 Carroll 585 +5 28
Cherokee 975 +16 35 Muscogee 808 +32 22 Henry 767 +11 22 Richmond 645 +18 32 Douglas 601 +9 25 Carroll 585 +5 28
Muscogee 808 +32 22 Henry 767 +11 22 Richmond 645 +18 32 Douglas 601 +9 25 Carroll 585 +5 28
Henry 767 +11 22 Richmond 645 +18 32 Douglas 601 +9 25 Carroll 585 +5 28
Richmond 645 +18 32 Douglas 601 +9 25 Carroll 585 +5 28
Douglas 601 +9 25 Carroll 585 +5 28
Carroll 585 +5 28
Colquitt 569 +1 15
201941112
Habersham 562 +5 26
Forsyth 556 +10 12
Chatham 552 +7 28
Bartow 523 +1 39
Bibb 509 +6 31
Whitfield 504 +10 9
Sumter 496 +2 46
Coweta 468 +5 9
Lowndes 461 +20 4
Troup 446 +20 11
Unknown 1,322 2

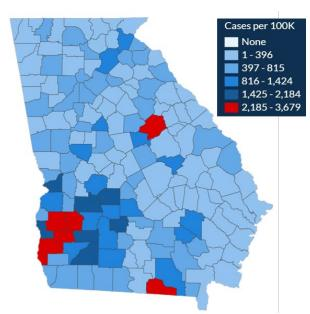
Based on patient county of residence when known *Change in cases from last report

Number in red indicates increase in cases

Cumulative Cases

	Positives	Fatalities
Georgia	52,497	2,208
U.S.	1,951,111	110,734
World	7,065,597	404,021

COVID-19 Confirmed Case Rate per 100,000 persons by County



^{*}Current Confirmed COVID-19 Hospitalizations: 819

Hot Topic

All Georgians Eligible for Free COVID-19 Testing

All Georgians are eligible for free COVID-19 testing, regardless of whether or not symptoms are present.

Individuals seeking to be tested must make an appointment by contacting their local Health Department or healthcare provider. A list of Direct Patient Lines for local Health Departments can be found on the Georgia Department of Public Health homepage, and a list of testing site locations can be found at the link below.

https://dph.georgia.gov/locations/covid-19-testingsite

Fatality Statistics				
Average Age	73.8 years old			
Age Range	17 to 90+ years old			
Male	1,157			
Female	1,050			
Unknown	1			

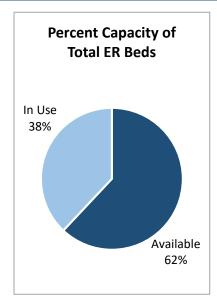
References

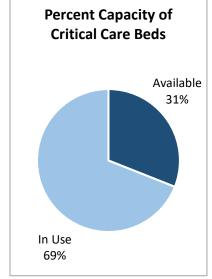
www.DolNeedaCOVID19Test.com www.dph.georgia.gov www.gema.ga.gov www.cdc.gov www.coronavirus.gov

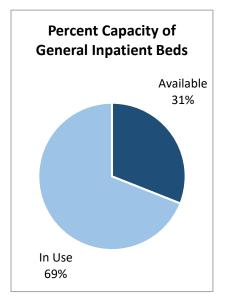
COVID-19 Hotline

^{***}Does not include persons under investigation for COVID-19

*** Pulled from DPH's 3 p.m. Status Report







Adult Ventilator Statistics					
Capacity	2,781				
In Use	833 (30%)				
Availability	1,946 (70%)				

	ı	ER Beds		Critic	al Care E	Beds	Genera	l Inpatien	t Beds
	Сар	Use	Avail	Сар	Use	Avail	Сар	Use	Avail
Region A	133	35	98	47	25	22	469	184	285
Region B	185	42	143	147	98	49	754	594	160
Region C	210	84	126	174	92	82	813	651	162
Region D	1,007	462	545	1,189	826	363	4,828	3,241	1,587
Region E	142	35	107	70	44	26	632	397	235
Region F	304	120	184	230	191	39	1,491	1,165	326
Region G	231	123	108	190	136	54	1,291	911	380
Region H	90	25	65	40	32	8	264	127	137
Region I	142	73	69	105	77	28	777	506	271
Region J	301	101	200	204	162	42	1,014	723	291
Region K	161	33	128	162	76	86	767	473	294
Region L	107	17	90	76	44	32	497	321	176
Region M	84	36	48	60	39	21	325	206	119
Region N	251	95	156	219	181	38	1,236	907	329
TOTALS	3,348	1,281	2,067	2,913	2,023	890	15,158	10,406	4,752





Published June 9, 2020 3:58 pm

Changes are in RED

Situation Report #085

Most Impacted Counties

Counties	Cases	*Change	Fatalities
Fulton	4,925	+38	272
Gwinnett	4,692	+94	143
DeKalb	4,120	+66	135
Cobb	3,337	+39	203
Hall	2,664	+22	51
Dougherty	1,818	+12	149
Clayton	1,362	+19	54
Cherokee	978	+3	35
Muscogee	868	+60	22
Henry	779	+12	22
Richmond	652	+7	34
Douglas	612	+11	27
Colquitt	589	+20	16
Carroll	587	+2	33
Forsyth	575	+19	12
Habersham	568	+	26
Chatham	556	+4	29
Bartow	527	+4	39
Bibb	511	+2	31
Whitfield	509	+5	9
Sumter	498	+2	48
Troup	476	+30	11
Coweta	474	+6	10
Lowndes	474	+13	4
Unknown	1,291		1

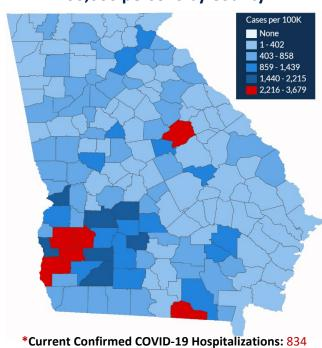
Based on patient county of residence when known *Change in cases from last report

Number in red indicates increase in cases

Cumulative Cases

	Positives	Fatalities
Georgia	53,249	2,285
U.S.	1,971,302	111,491
World	7,182,895	408,482

COVID-19 Confirmed Case Rate per 100,000 persons by County



^{**}Does not include persons under investigation for COVID-19

Hot Topic

All Georgians Eligible for Free COVID-19 Testing

All Georgians are eligible for free COVID-19 testing, regardless of whether or not symptoms are present.

Individuals seeking to be tested must make an appointment by contacting their local Health Department or healthcare provider. A list of Direct Patient Lines for local Health Departments can be found on the Georgia Department of Public Health homepage, and a list of testing site locations can be found at the link below.

https://dph.georgia.gov/locations/covid-19-testingsite

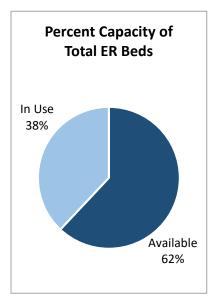
Fatality Statistics				
Average Age	73.8 years old			
Age Range	17 to 90+ years old			
Male	1,196			
Female	1,085			
Unknown	4			

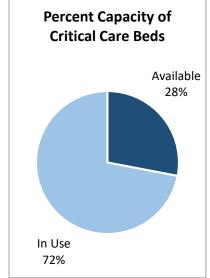
References

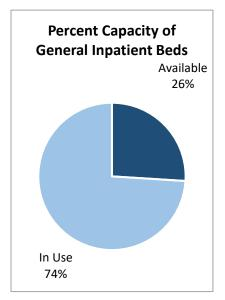
www.DolNeedaCOVID19Test.com www.dph.georgia.gov www.gema.ga.gov www.cdc.gov www.coronavirus.gov

COVID-19 Hotline

^{***} Pulled from DPH's 2:50 p.m. Status Report







Adult Ventilator Statistics				
Capacity	2,783			
In Use	855 (31%)			
Availability	1,928 (69%)			

		ER Beds		Critic	al Care E	Beds	Genera	ıl Inpatien	t Beds
	Сар	Use	Avail	Сар	Use	Avail	Сар	Use	Avail
Region A	133	34	99	46	32	14	464	192	272
Region B	185	31	154	147	97	50	754	607	147
Region C	210	93	117	174	105	69	813	681	132
Region D	1,007	489	518	1,196	870	326	4,827	3,498	1,329
Region E	142	34	108	70	46	24	632	457	175
Region F	304	109	195	230	183	47	1,495	1,203	292
Region G	231	91	140	190	132	58	1,291	977	314
Region H	90	21	69	40	32	8	281	149	132
Region I	142	71	71	105	81	24	777	547	230
Region J	301	107	194	204	166	38	1,014	805	209
Region K	161	26	135	162	78	84	767	504	263
Region L	107	43	64	76	50	26	497	348	149
Region M	84	33	51	60	39	21	325	233	92
Region N	251	89	162	221	188	33	1,249	971	278
TOTALS	3,348	1,271	2,077	2,921	2,099	822	15,186	11,172	4,014





Published June 10, 2020 4:00 pm

Changes are in RED

Situation Report #086

Most Impacted Counties

Counties	Cases	*Change	Fatalities
Fulton	4,989	+64	273
Gwinnett	4,808	+116	142
DeKalb	4,186	+66	136
Cobb	3,370	+33	210
Hall	2,686	+22	52
Dougherty	1,820	+2	150
Clayton	1,378	+16	58
Cherokee	990	+12	35
Muscogee	904	+36	23
Henry	787	+8	24
Richmond	659	+7	36
Douglas	624	+12	26
Colquitt	603	+14	16
Carroll	591	+4	36
Forsyth	579	+4	12
Habersham	572	+4	26
Chatham	562	+6	29
Troup	545	+69	12
Bartow	530	+3	39
Whitfield	520	+11	9
Bibb	516	+5	34
Lowndes	505	+31	4
Sumter	499	+1	48
Coweta	476	+2	10
Unknown	1,160		1

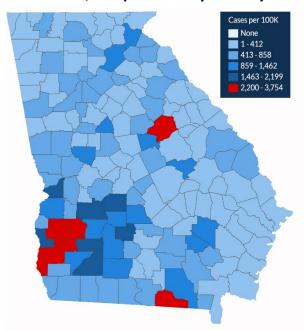
Based on patient county of residence when known *Change in cases from last report

Number in red indicates increase in cases

Cumulative Cases

	Positives	Fatalities
Georgia	53,980	2,329
U.S.	1,990,112	112,441
World	7,293,307	413,126

COVID-19 Confirmed Case Rate per 100,000 persons by County



*Current Confirmed COVID-19 Hospitalizations: 817

***Does not include persons under investigation for COVID-19

*** Pulled from DPH's 3:04 p.m. Status Report

Hot Topic

All Georgians Eligible for Free COVID-19 Testing

All Georgians are eligible for free COVID-19 testing, regardless of whether or not symptoms are present.

Individuals seeking to be tested must make an appointment by contacting their local Health Department or healthcare provider. A list of Direct Patient Lines for local Health Departments can be found on the Georgia Department of Public Health homepage, and a list of testing site locations can be found at the link below.

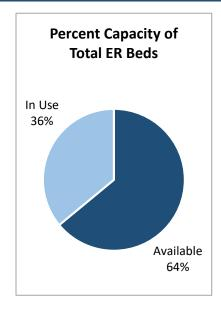
https://dph.georgia.gov/locations/covid-19-testingsite

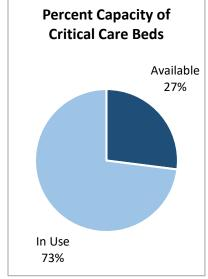
Fatality Statistics				
Average Age	73.8 years old			
Age Range	17 to 90+ years old			
Male	1,210			
Female	1,112			
Unknown	7			

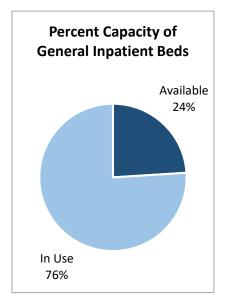
References

www.DolNeedaCOVID19Test.com www.dph.georgia.gov www.gema.ga.gov www.cdc.gov www.coronavirus.gov

COVID-19 Hotline







Adult Ventilator Statistics				
Capacity	2,789			
In Use	829 (30%)			
Availability	1,960 (70%)			

	ER Beds		ER Beds Critical Care Beds		Beds	General Inpatient Beds			
	Сар	Use	Avail	Сар	Use	Avail	Сар	Use	Avail
Region A	133	42	91	46	32	14	464	216	248
Region B	185	47	138	147	108	39	759	621	138
Region C	210	54	156	174	118	56	813	708	105
Region D	1,004	478	526	1,197	857	340	4,824	3,632	1,192
Region E	142	42	100	70	48	22	632	474	158
Region F	304	112	192	230	196	34	1,493	1,249	244
Region G	231	92	139	190	145	45	1,291	1,000	291
Region H	90	17	73	40	26	14	281	163	118
Region I	142	53	89	105	79	26	812	540	272
Region J	301	107	194	204	163	41	1,014	807	207
Region K	161	38	123	162	81	81	767	502	265
Region L	107	32	75	76	50	26	497	350	147
Region M	84	29	55	60	35	25	325	235	90
Region N	251	76	175	221	188	33	1,250	997	253
TOTALS	3,345	1,219	2,126	2,922	2,126	796	15,222	11,494	3,728





Published June 11, 2020 3:55 pm

Changes are in RED

Situation Report #087

Most Impacted Counties

Counties Cases *Change Fatalities Fulton 5,031 +42 273 Gwinnett 4,980 +172 150 DeKalb 4,229 +43 139 Cobb 3,471 +101 214 Hall 2,699 +13 54 Dougherty 1,827 +7 150 Clayton 1,399 +21 59 Cherokee 1,000 +10 37 Muscogee 919 +15 25 Henry 810 +23 25 Richmond 658 -1 35 Douglas 634 +10 27 Colquitt 615 +12 16 Troup 613 +68 13 Carroll 593 +2 37 Chatham 584 +22 29 Forsyth 579 0 13 Habersham 576 +4 28				
Gwinnett 4,980 +172 150 DeKalb 4,229 +43 139 Cobb 3,471 +101 214 Hall 2,699 +13 54 Dougherty 1,827 +7 150 Clayton 1,399 +21 59 Cherokee 1,000 +10 37 Muscogee 919 +15 25 Henry 810 +23 25 Richmond 658 -1 35 Douglas 634 +10 27 Colquitt 615 +12 16 Troup 613 +68 13 Carroll 593 +2 37 Chatham 584 +22 29 Forsyth 579 0 13 Habersham 576 +4 28 Whitfield 539 +19 9 Bartow 532 +2 39 Lowndes 531 +26 4 Bibb 525 +9 <th>Counties</th> <th>Cases</th> <th>*Change</th> <th>Fatalities</th>	Counties	Cases	*Change	Fatalities
DeKalb 4,229 +43 139 Cobb 3,471 +101 214 Hall 2,699 +13 54 Dougherty 1,827 +7 150 Clayton 1,399 +21 59 Cherokee 1,000 +10 37 Muscogee 919 +15 25 Henry 810 +23 25 Richmond 658 -1 35 Douglas 634 +10 27 Colquitt 615 +12 16 Troup 613 +68 13 Carroll 593 +2 37 Chatham 584 +22 29 Forsyth 579 0 13 Habersham 576 +4 28 Whitfield 539 +19 9 Bartow 532 +2 39 Lowndes 531 +26 4 Bibb 525 +9 34 Sumter 502 +3	Fulton	5,031	+42	273
Cobb 3,471 +101 214 Hall 2,699 +13 54 Dougherty 1,827 +7 150 Clayton 1,399 +21 59 Cherokee 1,000 +10 37 Muscogee 919 +15 25 Henry 810 +23 25 Richmond 658 -1 35 Douglas 634 +10 27 Colquitt 615 +12 16 Troup 613 +68 13 Carroll 593 +2 37 Chatham 584 +22 29 Forsyth 579 0 13 Habersham 576 +4 28 Whitfield 539 +19 9 Bartow 532 +2 39 Lowndes 531 +26 4 Bibb 525 +9 34 Sumter 502 +3 49 Coweta 488 +12 <t< td=""><td>Gwinnett</td><td>4,980</td><td>+172</td><td>150</td></t<>	Gwinnett	4,980	+172	150
Hall 2,699 +13 54 Dougherty 1,827 +7 150 Clayton 1,399 +21 59 Cherokee 1,000 +10 37 Muscogee 919 +15 25 Henry 810 +23 25 Richmond 658 -1 35 Douglas 634 +10 27 Colquitt 615 +12 16 Troup 613 +68 13 Carroll 593 +2 37 Chatham 584 +22 29 Forsyth 579 0 13 Habersham 576 +4 28 Whitfield 539 +19 9 Bartow 532 +2 39 Lowndes 531 +26 4 Bibb 525 +9 34 Sumter 502 +3 49 Coweta 488 +12 11	DeKalb	4,229	+43	139
Dougherty 1,827 +7 150 Clayton 1,399 +21 59 Cherokee 1,000 +10 37 Muscogee 919 +15 25 Henry 810 +23 25 Richmond 658 -1 35 Douglas 634 +10 27 Colquitt 615 +12 16 Troup 613 +68 13 Carroll 593 +2 37 Chatham 584 +22 29 Forsyth 579 0 13 Habersham 576 +4 28 Whitfield 539 +19 9 Bartow 532 +2 39 Lowndes 531 +26 4 Bibb 525 +9 34 Sumter 502 +3 49 Coweta 488 +12 11	Cobb	3,471	+101	214
Clayton 1,399 +21 59 Cherokee 1,000 +10 37 Muscogee 919 +15 25 Henry 810 +23 25 Richmond 658 -1 35 Douglas 634 +10 27 Colquitt 615 +12 16 Troup 613 +68 13 Carroll 593 +2 37 Chatham 584 +22 29 Forsyth 579 0 13 Habersham 576 +4 28 Whitfield 539 +19 9 Bartow 532 +2 39 Lowndes 531 +26 4 Bibb 525 +9 34 Sumter 502 +3 49 Coweta 488 +12 11	Hall	2,699	+13	54
Cherokee 1,000 +10 37 Muscogee 919 +15 25 Henry 810 +23 25 Richmond 658 -1 35 Douglas 634 +10 27 Colquitt 615 +12 16 Troup 613 +68 13 Carroll 593 +2 37 Chatham 584 +22 29 Forsyth 579 0 13 Habersham 576 +4 28 Whitfield 539 +19 9 Bartow 532 +2 39 Lowndes 531 +26 4 Bibb 525 +9 34 Sumter 502 +3 49 Coweta 488 +12 11	Dougherty	1,827	+7	150
Muscogee 919 +15 25 Henry 810 +23 25 Richmond 658 -1 35 Douglas 634 +10 27 Colquitt 615 +12 16 Troup 613 +68 13 Carroll 593 +2 37 Chatham 584 +22 29 Forsyth 579 0 13 Habersham 576 +4 28 Whitfield 539 +19 9 Bartow 532 +2 39 Lowndes 531 +26 4 Bibb 525 +9 34 Sumter 502 +3 49 Coweta 488 +12 11	Clayton	1,399	+21	59
Henry 810 +23 25 Richmond 658 -1 35 Douglas 634 +10 27 Colquitt 615 +12 16 Troup 613 +68 13 Carroll 593 +2 37 Chatham 584 +22 29 Forsyth 579 0 13 Habersham 576 +4 28 Whitfield 539 +19 9 Bartow 532 +2 39 Lowndes 531 +26 4 Bibb 525 +9 34 Sumter 502 +3 49 Coweta 488 +12 11	Cherokee	1,000	+10	37
Richmond 658 -1 35 Douglas 634 +10 27 Colquitt 615 +12 16 Troup 613 +68 13 Carroll 593 +2 37 Chatham 584 +22 29 Forsyth 579 0 13 Habersham 576 +4 28 Whitfield 539 +19 9 Bartow 532 +2 39 Lowndes 531 +26 4 Bibb 525 +9 34 Sumter 502 +3 49 Coweta 488 +12 11	Muscogee	919	+15	25
Douglas 634 +10 27 Colquitt 615 +12 16 Troup 613 +68 13 Carroll 593 +2 37 Chatham 584 +22 29 Forsyth 579 0 13 Habersham 576 +4 28 Whitfield 539 +19 9 Bartow 532 +2 39 Lowndes 531 +26 4 Bibb 525 +9 34 Sumter 502 +3 49 Coweta 488 +12 11	Henry	810	+23	25
Colquitt 615 +12 16 Troup 613 +68 13 Carroll 593 +2 37 Chatham 584 +22 29 Forsyth 579 0 13 Habersham 576 +4 28 Whitfield 539 +19 9 Bartow 532 +2 39 Lowndes 531 +26 4 Bibb 525 +9 34 Sumter 502 +3 49 Coweta 488 +12 11	Richmond	658	-1	35
Troup 613 +68 13 Carroll 593 +2 37 Chatham 584 +22 29 Forsyth 579 0 13 Habersham 576 +4 28 Whitfield 539 +19 9 Bartow 532 +2 39 Lowndes 531 +26 4 Bibb 525 +9 34 Sumter 502 +3 49 Coweta 488 +12 11	Douglas	634	+10	27
Carroll 593 +2 37 Chatham 584 +22 29 Forsyth 579 0 13 Habersham 576 +4 28 Whitfield 539 +19 9 Bartow 532 +2 39 Lowndes 531 +26 4 Bibb 525 +9 34 Sumter 502 +3 49 Coweta 488 +12 11	Colquitt	615	+12	16
Chatham 584 +22 29 Forsyth 579 0 13 Habersham 576 +4 28 Whitfield 539 +19 9 Bartow 532 +2 39 Lowndes 531 +26 4 Bibb 525 +9 34 Sumter 502 +3 49 Coweta 488 +12 11	Troup	613	+68	13
Forsyth 579 0 13 Habersham 576 +4 28 Whitfield 539 +19 9 Bartow 532 +2 39 Lowndes 531 +26 4 Bibb 525 +9 34 Sumter 502 +3 49 Coweta 488 +12 11	Carroll	593	+2	37
Habersham 576 +4 28 Whitfield 539 +19 9 Bartow 532 +2 39 Lowndes 531 +26 4 Bibb 525 +9 34 Sumter 502 +3 49 Coweta 488 +12 11	Chatham	584	+22	29
Whitfield 539 +19 9 Bartow 532 +2 39 Lowndes 531 +26 4 Bibb 525 +9 34 Sumter 502 +3 49 Coweta 488 +12 11	Forsyth	579	0	13
Bartow 532 +2 39 Lowndes 531 +26 4 Bibb 525 +9 34 Sumter 502 +3 49 Coweta 488 +12 11	Habersham	576	+4	28
Lowndes 531 +26 4 Bibb 525 +9 34 Sumter 502 +3 49 Coweta 488 +12 11	Whitfield	539	+19	9
Bibb 525 +9 34 Sumter 502 +3 49 Coweta 488 +12 11	Bartow	532	+2	39
Sumter 502 +3 49 Coweta 488 +12 11	Lowndes	531	+26	4
Coweta 488 +12 11	Bibb	525	+9	34
	Sumter	502	+3	49
Unknown 1,019 2	Coweta	488	+12	11
	Unknown	1,019		2

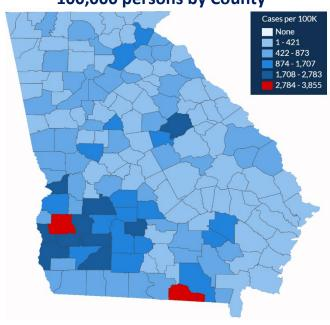
Based on patient county of residence when known *Change in cases from last report

Number in red indicates increase in cases

Cumulative Cases

	Positives	Fatalities
Georgia	54,973	2,375
U.S.	2,012,429	113,407
World	7,728,675	459,575

COVID-19 Confirmed Case Rate per 100,000 persons by County



*Current Confirmed COVID-19 Hospitalizations: 842

***Does not include persons under investigation for COVID-19

*** Pulled from DPH's 2:50 p.m. Status Report

Hot Topic

All Georgians Eligible for Free COVID-19 Testing

All Georgians are eligible for free COVID-19 testing, regardless of whether or not symptoms are present.

Individuals seeking to be tested must make an appointment by contacting their local Health Department or healthcare provider. A list of Direct Patient Lines for local Health Departments can be found on the Georgia Department of Public Health homepage, and a list of testing site locations can be found at the link below.

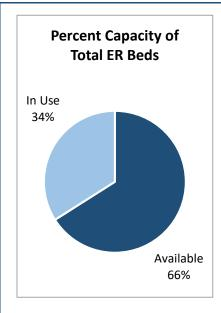
https://dph.georgia.gov/locations/covid-19-testingsite

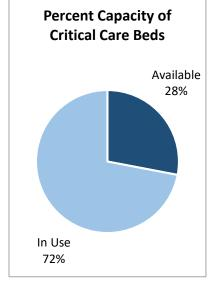
Fatality Statistics				
Average Age	73.9 years old			
Age Range	17 to 90+ years old			
Male	1,230			
Female	1,144			
Unknown	1			

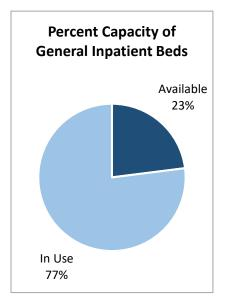
References

www.DolNeedaCOVID19Test.com www.dph.georgia.gov www.gema.ga.gov www.cdc.gov www.coronavirus.gov

COVID-19 Hotline







Adult Ventilator Statistics				
Capacity	2,781			
In Use	841 (30%)			
Availability	1,940 (70%)			

		ER Beds		Critic	al Care E	Beds	Genera	ıl Inpatien	t Beds
	Сар	Use	Avail	Сар	Use	Avail	Сар	Use	Avail
Region A	133	26	107	46	33	13	464	195	269
Region B	185	46	139	147	109	38	743	551	192
Region C	210	62	148	174	111	63	813	706	107
Region D	1,007	430	577	1,203	892	311	4,822	3,637	1,185
Region E	142	36	106	70	46	24	633	509	124
Region F	304	101	203	230	195	35	1,491	1,311	180
Region G	231	91	140	190	133	57	1,291	1,099	192
Region H	90	24	66	40	23	17	282	171	111
Region I	142	51	91	105	79	26	812	575	237
Region J	301	101	200	204	167	37	1,014	806	208
Region K	161	36	125	151	71	80	768	515	253
Region L	107	44	63	76	47	29	497	340	157
Region M	84	19	65	60	41	19	325	220	105
Region N	251	83	168	222	165	57	1,250	998	252
TOTALS	3,348	1,150	2,198	2,918	2,112	806	15,205	11,633	3,572





Published June 12, 2020 3:57 pm

Changes are in RED

Situation Report #088

Most Impacted Counties

•		
Cases	*Change	Fatalities
5,089	+109	152
5,069	+38	280
4,282	+53	142
3,522	+51	215
2,727	+28	55
1,828	+1	150
1,413	+14	65
1,014	+14	38
955	+36	25
829	+19	28
701	+88	22
664	+6	36
641	+7	28
634	+19	16
602	+9	37
597	+13	29
589	+10	13
581	+5	29
567	+36	4
562	+23	10
539	+7	39
530	+5	35
507	+19	11
506	+4	50
1,021		1
	5,089 5,069 4,282 3,522 2,727 1,828 1,413 1,014 955 829 701 664 641 634 602 597 589 581 567 562 539 530 507 506	5,089 +109 5,069 +38 4,282 +53 3,522 +51 2,727 +28 1,828 +1 1,413 +14 1,014 +14 955 +36 829 +19 701 +88 664 +6 641 +7 634 +19 602 +9 597 +13 589 +10 581 +5 567 +36 562 +23 539 +7 530 +5 507 +19 506 +4

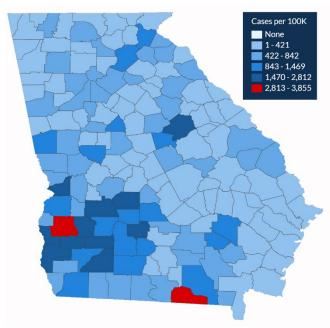
Based on patient county of residence when known *Change in cases from last report

Number in red indicates increase in cases

Cumulative Cases

	Positives	Fatalities
Georgia	55,783	2,418
U.S.	2,033,003	114,126
World	7,573,699	423,155

COVID-19 Confirmed Case Rate per 100,000 persons by County



^{*}Current Confirmed COVID-19 Hospitalizations: 836

Hot Topic

Georgia Tests 97% of Nursing Home Residents

The Georgia Department of Community Health's (DCH) June 11, 2020 Long-Term Care Facility COVID-19 report indicated that 97% of nursing home residents in facilities with 25 or more beds have now been tested for COVID-19. This marks a 12% improvement in one week. Additionally, staff testing in nursing homes is up 13% week-over-week.

In DCH's report Thursday, 3,269 residents have recovered from COVID-19 out of 6,259 total residents who have tested positive.

Fatality Statistics				
Average Age	73.9 years old			
Age Range	17 to 90+ years old			
Male	1,248			
Female	1,168			
Unknown	2			

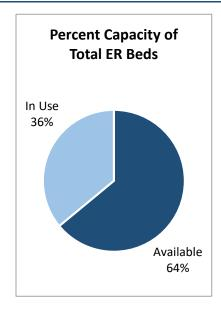
References

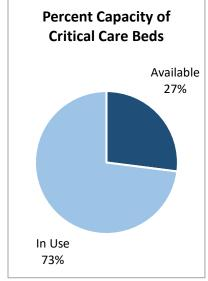
www.DolNeedaCOVID19Test.com www.dph.georgia.gov www.gema.ga.gov www.cdc.gov www.coronavirus.gov

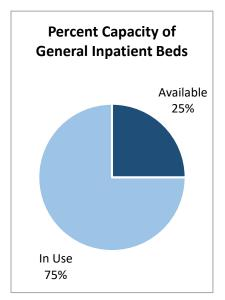
COVID-19 Hotline

^{***}Does not include persons under investigation for COVID-19

*** Pulled from DPH's 2:50 p.m. Status Report







Adult Ventilator Statistics				
Capacity	2,794			
In Use	829 (30%)			
Availability	1,965 (70%)			

	ER Beds			Critical Care Beds			General Inpatient Beds		
	Сар	Use	Avail	Сар	Use	Avail	Сар	Use	Avail
Region A	133	25	108	46	30	16	464	214	250
Region B	185	32	153	147	108	39	780	641	139
Region C	224	74	150	174	110	64	838	686	152
Region D	1,007	467	540	1,208	881	327	4,826	3,534	1,292
Region E	142	27	115	70	44	26	632	482	150
Region F	304	106	198	230	196	34	1,500	1,262	238
Region G	231	76	155	190	130	60	1,291	978	313
Region H	90	44	46	40	23	17	275	158	117
Region I	142	48	94	105	83	22	812	567	245
Region J	326	118	208	204	174	30	1,027	808	219
Region K	161	52	109	151	72	79	768	532	236
Region L	107	30	77	76	54	22	497	338	159
Region M	84	38	46	60	36	24	325	234	91
Region N	251	75	176	212	178	34	1,264	986	278
TOTALS	3,387	1,212	2,175	2,913	2,119	794	15,299	11,420	3,879





Published June 13, 2020 3:47 pm

Changes are in RED

Situation Report #089

Most Impacted Counties

Cases	*Change	Fatalities
5,141	+52	152
5,100	+31	284
4,303	+21	145
3,557	+35	215
2,740	+13	55
1,833	+5	150
1,427	+14	69
1,017	+3	38
988	+33	26
839	+10	29
733	+32	23
666	+2	36
657	+23	17
651	+10	28
618	+51	4
614	+17	29
611	+9	37
594	+5	13
590	+9	30
575	+13	10
542	+3	39
533	+3	35
509	+2	11
506	0	50
1,297		3
	5,100 4,303 3,557 2,740 1,833 1,427 1,017 988 839 733 666 657 651 618 614 611 594 590 575 542 533 509 506	5,141 +52 5,100 +31 4,303 +21 3,557 +35 2,740 +13 1,833 +5 1,427 +14 1,017 +3 988 +33 839 +10 733 +32 666 +2 657 +23 651 +10 618 +51 614 +17 611 +9 594 +5 590 +9 575 +13 542 +3 533 +3 509 +2 506 0

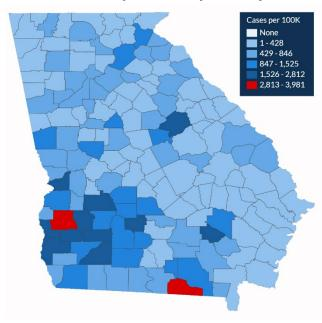
Based on patient county of residence when known *Change in cases from last report

Number in red indicates increase in cases

Cumulative Cases

	Positives	Fatalities
Georgia	56,801	2,446
U.S.	2,061,315	115,059
World	7,715,890	427,670

COVID-19 Confirmed Case Rate per 100,000 persons by County



^{*}Current Confirmed COVID-19 Hospitalizations: 810

Hot Topic

All Georgians Eligible for Free COVID-19 Testing

All Georgians are eligible for free COVID-19 testing, regardless of whether or not symptoms are present.

Individuals seeking to be tested must make an appointment by contacting their local Health Department or healthcare provider. A list of Direct Patient Lines for local Health Departments can be found on the Georgia Department of Public Health homepage, and a list of testing site locations can be found at the link below.

https://dph.georgia.gov/locations/covid-19-testing-site

Fatality Statistics					
Average Age	73.9 years old				
Age Range	17 to 90+ years old				
Male	1,262				
Female	1,180				
Unknown	4				

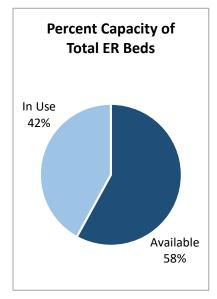
References

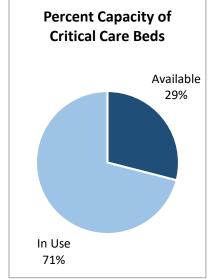
www.DoINeedaCOVID19Test.com www.dph.georgia.gov www.gema.ga.gov www.cdc.gov www.coronavirus.gov

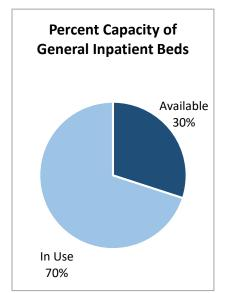
COVID-19 Hotline

^{***}Does not include persons under investigation for COVID-19

*** Pulled from DPH's 2:50 p.m. Status Report

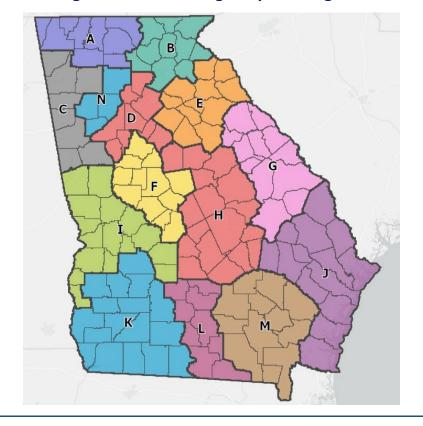






Adult Ventilator Statistics						
Capacity	2,793					
In Use	837 (30%)					
Availability	1,956 (70%)					

	ER Beds			Critical Care Beds			General Inpatient Beds		
	Сар	Use	Avail	Сар	Use	Avail	Сар	Use	Avail
Region A	133	23	110	46	30	16	464	220	244
Region B	185	192	-7	147	101	46	733	501	232
Region C	224	66	158	174	97	77	838	647	191
Region D	1,007	527	480	1,208	884	324	4,826	3,396	1,430
Region E	142	53	89	70	45	25	632	468	164
Region F	304	112	192	230	200	30	1,501	1,156	345
Region G	231	107	124	190	125	65	1,291	978	313
Region H	90	31	59	38	28	10	279	143	136
Region I	142	51	91	105	75	30	812	548	264
Region J	326	85	241	204	161	43	1,027	747	280
Region K	161	30	131	151	77	74	768	480	288
Region L	107	39	68	76	49	27	497	318	179
Region M	84	36	48	74	34	40	325	200	125
Region N	251	82	169	210	174	36	1,263	947	316
TOTALS	3,387	1,434	1,953	2,923	2,080	843	15,256	10,749	4,507





Published June 14, 2020 3:37 pm

Changes are in RED

Situation Report #090

Most Impacted Counties

Counties	Cases	*Change	Fatalities
Gwinnett	5,172	+31	152
Fulton	5,106	+6	285
DeKalb	4,311	+8	145
Cobb	3,581	+24	216
Hall	2,747	+7	55
Dougherty	1,837	+4	150
Clayton	1,431	+4	69
Cherokee	1,029	+12	38
Muscogee	1,006	+18	26
Henry	841	+2	29
Troup	759	+26	23
Richmond	669	+3	36
Colquitt	662	+5	17
Douglas	655	+4	28
Lowndes	624	+6	4
Chatham	616	+2	29
Carroll	614	+3	37
Forsyth	595	+1	13
Habersham	593	+3	30
Whitfield	589	+14	10
Bartow	543	+1	39
Bibb	532	-1	35
Coweta	511	+2	11
Sumter	508	+2	50
Unknown	1,675		3
	•	l .	

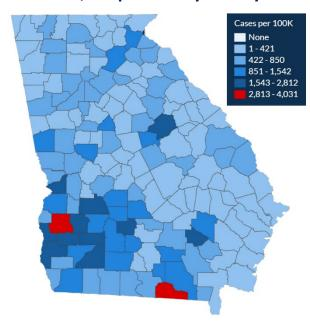
Based on patient county of residence when known *Change in cases from last report

Number in red indicates increase in cases

Cumulative Cases

	Positives	Fatalities
Georgia	57,681	2,451
U.S.	2,083,082	115,578
World	7,838,833	431,225

COVID-19 Confirmed Case Rate per 100,000 persons by County



^{*}Current Confirmed COVID-19 Hospitalizations: 829

Hot Topic

All Georgians Eligible for Free COVID-19 Testing

All Georgians are eligible for free COVID-19 testing, regardless of whether or not symptoms are present.

Individuals seeking to be tested must make an appointment by contacting their local Health Department or healthcare provider. A list of Direct Patient Lines for local Health Departments can be found on the Georgia Department of Public Health homepage, and a list of testing site locations can be found at the link below.

https://dph.georgia.gov/locations/covid-19-testingsite

Fatality Statistics						
Average Age	73.9 years old					
Age Range	17 to 90+ years old					
Male	1,265					
Female	1,182					
Unknown	4					

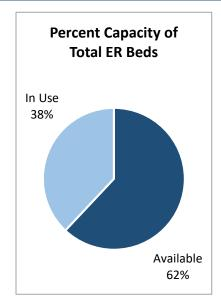
References

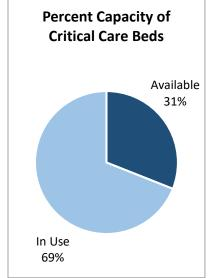
www.DolNeedaCOVID19Test.com www.dph.georgia.gov www.gema.ga.gov www.cdc.gov www.coronavirus.gov

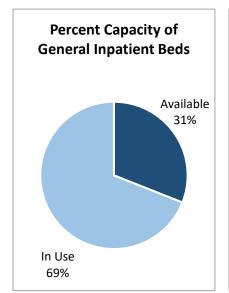
COVID-19 Hotline

^{***}Does not include persons under investigation for COVID-19

*** Pulled from DPH's 2:50 p.m. Status Report







Adult Ventilat	Adult Ventilator Statistics					
Capacity	2,806					
In Use	796 (28%)					
Availability	2,010 (72%)					

	1	ER Beds		Critic	al Care E	Beds	Genera	ıl Inpatien	t Beds
	Сар	Use	Avail	Сар	Use	Avail	Сар	Use	Avail
Region A	133	23	110	46	27	19	464	220	244
Region B	185	57	128	147	98	49	745	555	190
Region C	224	106	118	174	98	76	838	671	167
Region D	1,007	490	517	1,206	842	364	4,822	3,184	1,638
Region E	142	62	80	70	46	24	632	444	188
Region F	304	111	193	230	194	36	1,501	1,106	395
Region G	231	83	148	190	125	65	1,291	957	334
Region H	90	24	66	40	30	10	267	131	136
Region I	142	53	89	105	78	27	812	542	270
Region J	326	82	244	204	165	39	980	720	260
Region K	161	48	113	151	79	72	768	455	313
Region L	102	30	72	76	46	30	490	329	161
Region M	84	34	50	74	36	38	325	197	128
Region N	251	98	153	210	158	52	1,268	919	349
TOTALS	3,382	1,301	2,081	2,923	2,022	901	15,203	10,430	4,773





Published June 15, 2020 3:33 pm

Changes are in RED

Situation Report #091

Most Impacted Counties

Counties Cases *Change Fatalities Gwinnett 5,308 +136 155 Fulton 5,157 +51 290 DeKalb 4,355 +44 148 Cobb 3,618 +37 217 Hall 2,755 +8 55 Dougherty 1,839 +2 150 Clayton 1,440 +9 72 Cherokee 1,040 +11 38 Muscogee 1,022 +16 28 Henry 852 +11 30 Troup 792 +33 23 Richmond 682 +13 38 Colquitt 679 +17 17 Douglas 660 +5 28 Lowndes 651 +27 4 Chatham 636 +20 31 Whitfield 618 +29 10 Carroll 614 0 37				
Fulton 5,157 +51 290 DeKalb 4,355 +44 148 Cobb 3,618 +37 217 Hall 2,755 +8 55 Dougherty 1,839 +2 150 Clayton 1,440 +9 72 Cherokee 1,040 +11 38 Muscogee 1,022 +16 28 Henry 852 +11 30 Troup 792 +33 23 Richmond 682 +13 38 Colquitt 679 +17 17 Douglas 660 +5 28 Lowndes 651 +27 4 Chatham 636 +20 31 Whitfield 618 +29 10 Carroll 614 0 37 Forsyth 598 +3 13 Habersham 596 +3 31 Bartow 548 +5 39 Bibb 542 +10	Counties	Cases	*Change	Fatalities
DeKalb 4,355 +44 148 Cobb 3,618 +37 217 Hall 2,755 +8 55 Dougherty 1,839 +2 150 Clayton 1,440 +9 72 Cherokee 1,040 +11 38 Muscogee 1,022 +16 28 Henry 852 +11 30 Troup 792 +33 23 Richmond 682 +13 38 Colquitt 679 +17 17 Douglas 660 +5 28 Lowndes 651 +27 4 Chatham 636 +20 31 Whitfield 618 +29 10 Carroll 614 0 37 Forsyth 598 +3 13 Habersham 596 +3 31 Bartow 548 +5 39 Bibb 542 +10 36 Coweta 515 +4	Gwinnett	5,308	+136	155
Cobb 3,618 +37 217 Hall 2,755 +8 55 Dougherty 1,839 +2 150 Clayton 1,440 +9 72 Cherokee 1,040 +11 38 Muscogee 1,022 +16 28 Henry 852 +11 30 Troup 792 +33 23 Richmond 682 +13 38 Colquitt 679 +17 17 Douglas 660 +5 28 Lowndes 651 +27 4 Chatham 636 +20 31 Whitfield 618 +29 10 Carroll 614 0 37 Forsyth 598 +3 13 Habersham 596 +3 31 Bartow 548 +5 39 Bibb 542 +10 36 Coweta 515 +4 12 Sumter 512 +4 <t< td=""><td>Fulton</td><td>5,157</td><td>+51</td><td>290</td></t<>	Fulton	5,157	+51	290
Hall 2,755 +8 55 Dougherty 1,839 +2 150 Clayton 1,440 +9 72 Cherokee 1,040 +11 38 Muscogee 1,022 +16 28 Henry 852 +11 30 Troup 792 +33 23 Richmond 682 +13 38 Colquitt 679 +17 17 Douglas 660 +5 28 Lowndes 651 +27 4 Chatham 636 +20 31 Whitfield 618 +29 10 Carroll 614 0 37 Forsyth 598 +3 13 Habersham 596 +3 31 Bartow 548 +5 39 Bibb 542 +10 36 Coweta 515 +4 12 Sumter 512 +4 50	DeKalb	4,355	+44	148
Dougherty 1,839 +2 150 Clayton 1,440 +9 72 Cherokee 1,040 +11 38 Muscogee 1,022 +16 28 Henry 852 +11 30 Troup 792 +33 23 Richmond 682 +13 38 Colquitt 679 +17 17 Douglas 660 +5 28 Lowndes 651 +27 4 Chatham 636 +20 31 Whitfield 618 +29 10 Carroll 614 0 37 Forsyth 598 +3 13 Habersham 596 +3 31 Bartow 548 +5 39 Bibb 542 +10 36 Coweta 515 +4 12 Sumter 512 +4 50	Cobb	3,618	+37	217
Clayton 1,440 +9 72 Cherokee 1,040 +11 38 Muscogee 1,022 +16 28 Henry 852 +11 30 Troup 792 +33 23 Richmond 682 +13 38 Colquitt 679 +17 17 Douglas 660 +5 28 Lowndes 651 +27 4 Chatham 636 +20 31 Whitfield 618 +29 10 Carroll 614 0 37 Forsyth 598 +3 13 Habersham 596 +3 31 Bartow 548 +5 39 Bibb 542 +10 36 Coweta 515 +4 12 Sumter 512 +4 50	Hall	2,755	+8	55
Cherokee 1,040 +11 38 Muscogee 1,022 +16 28 Henry 852 +11 30 Troup 792 +33 23 Richmond 682 +13 38 Colquitt 679 +17 17 Douglas 660 +5 28 Lowndes 651 +27 4 Chatham 636 +20 31 Whitfield 618 +29 10 Carroll 614 0 37 Forsyth 598 +3 13 Habersham 596 +3 31 Bartow 548 +5 39 Bibb 542 +10 36 Coweta 515 +4 12 Sumter 512 +4 50	Dougherty	1,839	+2	150
Muscogee 1,022 +16 28 Henry 852 +11 30 Troup 792 +33 23 Richmond 682 +13 38 Colquitt 679 +17 17 Douglas 660 +5 28 Lowndes 651 +27 4 Chatham 636 +20 31 Whitfield 618 +29 10 Carroll 614 0 37 Forsyth 598 +3 13 Habersham 596 +3 31 Bartow 548 +5 39 Bibb 542 +10 36 Coweta 515 +4 12 Sumter 512 +4 50	Clayton	1,440	+9	72
Henry 852 +11 30 Troup 792 +33 23 Richmond 682 +13 38 Colquitt 679 +17 17 Douglas 660 +5 28 Lowndes 651 +27 4 Chatham 636 +20 31 Whitfield 618 +29 10 Carroll 614 0 37 Forsyth 598 +3 13 Habersham 596 +3 31 Bartow 548 +5 39 Bibb 542 +10 36 Coweta 515 +4 12 Sumter 512 +4 50	Cherokee	1,040	+11	38
Troup 792 +33 23 Richmond 682 +13 38 Colquitt 679 +17 17 Douglas 660 +5 28 Lowndes 651 +27 4 Chatham 636 +20 31 Whitfield 618 +29 10 Carroll 614 0 37 Forsyth 598 +3 13 Habersham 596 +3 31 Bartow 548 +5 39 Bibb 542 +10 36 Coweta 515 +4 12 Sumter 512 +4 50	Muscogee	1,022	+16	28
Richmond 682 +13 38 Colquitt 679 +17 17 Douglas 660 +5 28 Lowndes 651 +27 4 Chatham 636 +20 31 Whitfield 618 +29 10 Carroll 614 0 37 Forsyth 598 +3 13 Habersham 596 +3 31 Bartow 548 +5 39 Bibb 542 +10 36 Coweta 515 +4 12 Sumter 512 +4 50	Henry	852	+11	30
Colquitt 679 +17 17 Douglas 660 +5 28 Lowndes 651 +27 4 Chatham 636 +20 31 Whitfield 618 +29 10 Carroll 614 0 37 Forsyth 598 +3 13 Habersham 596 +3 31 Bartow 548 +5 39 Bibb 542 +10 36 Coweta 515 +4 12 Sumter 512 +4 50	Troup	792	+33	23
Douglas 660 +5 28 Lowndes 651 +27 4 Chatham 636 +20 31 Whitfield 618 +29 10 Carroll 614 0 37 Forsyth 598 +3 13 Habersham 596 +3 31 Bartow 548 +5 39 Bibb 542 +10 36 Coweta 515 +4 12 Sumter 512 +4 50	Richmond	682	+13	38
Lowndes 651 +27 4 Chatham 636 +20 31 Whitfield 618 +29 10 Carroll 614 0 37 Forsyth 598 +3 13 Habersham 596 +3 31 Bartow 548 +5 39 Bibb 542 +10 36 Coweta 515 +4 12 Sumter 512 +4 50	Colquitt	679	+17	17
Chatham 636 +20 31 Whitfield 618 +29 10 Carroll 614 0 37 Forsyth 598 +3 13 Habersham 596 +3 31 Bartow 548 +5 39 Bibb 542 +10 36 Coweta 515 +4 12 Sumter 512 +4 50	Douglas	660	+5	28
Whitfield 618 +29 10 Carroll 614 0 37 Forsyth 598 +3 13 Habersham 596 +3 31 Bartow 548 +5 39 Bibb 542 +10 36 Coweta 515 +4 12 Sumter 512 +4 50	Lowndes	651	+27	4
Carroll 614 0 37 Forsyth 598 +3 13 Habersham 596 +3 31 Bartow 548 +5 39 Bibb 542 +10 36 Coweta 515 +4 12 Sumter 512 +4 50	Chatham	636	+20	31
Forsyth 598 +3 13 Habersham 596 +3 31 Bartow 548 +5 39 Bibb 542 +10 36 Coweta 515 +4 12 Sumter 512 +4 50	Whitfield	618	+29	10
Habersham 596 +3 31 Bartow 548 +5 39 Bibb 542 +10 36 Coweta 515 +4 12 Sumter 512 +4 50	Carroll	614	0	37
Bartow 548 +5 39 Bibb 542 +10 36 Coweta 515 +4 12 Sumter 512 +4 50	Forsyth	598	+3	13
Bibb 542 +10 36 Coweta 515 +4 12 Sumter 512 +4 50	Habersham	596	+3	31
Coweta 515 +4 12 Sumter 512 +4 50	Bartow	548	+5	39
Sumter 512 +4 50	Bibb	542	+10	36
	Coweta	515	+4	12
Unknown 1,551 5	Sumter	512	+4	50
	Unknown	1,551		5

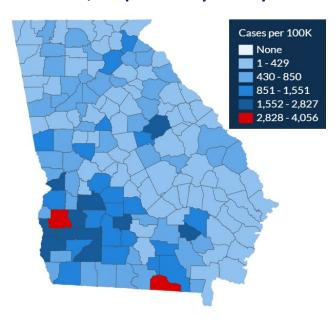
Based on patient county of residence when known *Change in cases from last report

Number in red indicates increase in cases

Cumulative Cases

	Positives	Fatalities
Georgia	58,414	2,494
U.S.	2,103,750	115,896
World	7,966,770	434,536

COVID-19 Confirmed Case Rate per 100,000 persons by County



^{*}Current Confirmed COVID-19 Hospitalizations: 865

Hot Topic

Priority COVID-19 Testing Available for All Georgia First Responders

To help maintain the readiness of first responders, the Georgia DPH, in partnership with the GEMA/HS will begin COVID-19 priority testing June 15 for first responders at all specimen points of collection (SPOC) sites throughout Georgia.

First responders can go to any SPOC, show their official id and be tested. There is no need to set up an appointment. A list of SPOC locations can be found at the link below:

https://dph.georgia.gov/locations/covid-19-testingsite

Fatality Statistics						
Average Age	73.9 years old					
Age Range	17 to 90+ years old					
Male	1,291					
Female	1,199					
Unknown	4					

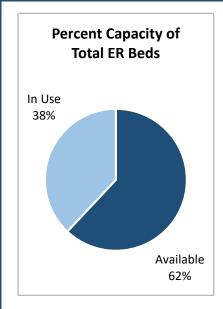
References

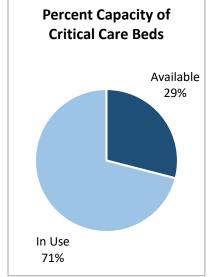
www.DoINeedaCOVID19Test.com www.dph.georgia.gov www.gema.ga.gov www.cdc.gov www.coronavirus.gov

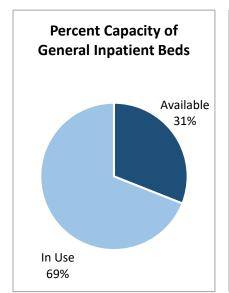
COVID-19 Hotline

^{***}Does not include persons under investigation for COVID-19

*** Pulled from DPH's 2:50 p.m. Status Report







Adult Ventilator Statistics					
Capacity	2,806				
In Use	852 (30%)				
Availability	1,954 (70%)				

		ER Beds		Critic	al Care E	Beds	Genera	ıl Inpatien	t Beds
	Сар	Use	Avail	Сар	Use	Avail	Сар	Use	Avail
Region A	133	37	96	46	32	14	464	204	260
Region B	185	37	148	147	101	46	741	557	184
Region C	224	75	149	174	99	75	838	679	159
Region D	1,007	483	524	1,206	862	344	4,823	3,194	1,629
Region E	142	52	90	70	44	26	632	440	192
Region F	304	110	194	230	191	39	1,501	1,167	334
Region G	231	86	145	190	130	60	1,291	924	367
Region H	90	28	62	40	35	5	272	156	116
Region I	142	73	69	105	79	26	812	527	285
Region J	326	106	220	204	163	41	980	735	245
Region K	161	37	124	151	83	68	768	475	293
Region L	102	33	69	76	44	32	490	325	165
Region M	84	45	39	60	37	23	325	211	114
Region N	251	73	178	214	162	52	1,258	926	332
TOTALS	3,382	1,275	2,107	2,913	2,062	851	15,195	10,520	4,675





Published June 16, 2020 3:45 pm

Changes are in RED

Situation Report #092

Most Impacted Counties

	•		
Counties	Cases	*Change	Fatalities
Gwinnett	5,451	+143	156
Fulton	5,148	-9	295
DeKalb	4,411	+56	152
Cobb	3,679	+61	218
Hall	2,787	+32	56
Dougherty	1,841	+2	151
Clayton	1,461	+21	73
Muscogee	1,078	+56	29
Cherokee	1,052	+12	38
Henry	856	+4	31
Troup	805	+13	23
Colquitt	697	+18	17
Lowndes	689	+38	4
Richmond	687	+5	38
Douglas	669	+9	32
Chatham	651	+15	30
Whitfield	637	+19	10
Carroll	619	+5	39
Forsyth	603	+5	13
Habersham	600	+4	31
Bartow	562	+14	39
Bibb	560	+18	35
Sumter	523	+11	50
Coweta	519	+4	12
Unknown	1,470		2

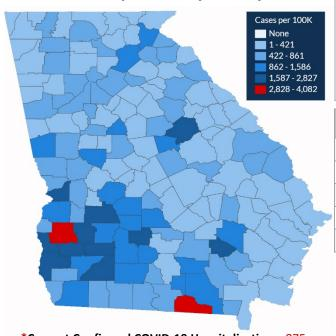
Based on patient county of residence when known *Change in cases from last report

Number in red indicates increase in cases

Cumulative Cases

	Positives	Fatalities
Georgia	59,078	2,529
U.S.	2,124,155	116,567
World	8,085,932	438,453

COVID-19 Confirmed Case Rate per 100,000 persons by County



*Current Confirmed COVID-19 Hospitalizations: 875

***Does not include persons under investigation for COVID-19

*** Pulled from DPH's 2:50 p.m. Status Report

Hot Topic

Priority COVID-19 Testing Available for All Georgia First Responders

To help maintain the readiness of first responders, the Georgia DPH, in partnership with the GEMA/HS will begin COVID-19 priority testing June 15 for first responders at all specimen points of collection (SPOC) sites throughout Georgia.

First responders can go to any SPOC, show their official id and be tested. There is no need to set up an appointment. A list of SPOC locations can be found at the link below:

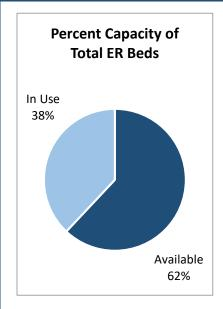
https://dph.georgia.gov/locations/covid-19-testingsite

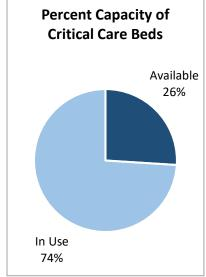
Fatality Statistics				
Average Age	73.9 years old			
Age Range	17 to 90+ years old			
Male	1,307			
Female	1,220			
Unknown	2			

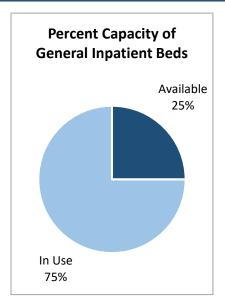
References

www.DoINeedaCOVID19Test.com www.dph.georgia.gov www.gema.ga.gov www.cdc.gov www.coronavirus.gov

COVID-19 Hotline







Adult Ventilator Statistics		
Capacity	2,802	
In Use	874 (31%)	
Availability	1,928 (69%)	

	ER Beds		ER Beds Critical Care Beds		General Inpatient Beds				
	Сар	Use	Avail	Сар	Use	Avail	Сар	Use	Avail
Region A	133	26	107	46	28	18	464	228	236
Region B	237	20	217	147	102	45	718	604	114
Region C	224	90	134	174	109	65	838	721	117
Region D	1,007	511	496	1,202	893	309	4,815	3,531	1,284
Region E	142	45	97	70	48	22	613	490	123
Region F	304	125	179	230	194	36	1,498	1,241	257
Region G	231	87	144	190	128	62	1,291	953	338
Region H	90	17	73	40	35	5	279	162	117
Region I	142	76	66	105	83	22	812	547	265
Region J	326	130	196	204	174	30	980	804	176
Region K	161	55	106	151	89	62	768	531	237
Region L	102	28	74	76	56	20	516	318	198
Region M	84	31	53	60	35	25	325	233	92
Region N	251	80	171	215	171	44	1,258	987	271
TOTALS	3,434	1,321	2,113	2,910	2,145	765	15,175	11,350	3,825





Published June 17, 2020 3:45 pm

Changes are in RED

Situation Report #093

Most Impacted Counties

	•		
Counties	Cases	*Change	Fatalities
Gwinnett	5,658	+207	158
Fulton	5,292	+144	299
DeKalb	4,489	+78	155
Cobb	3,712	+33	222
Hall	2,822	+35	58
Dougherty	1,845	+4	151
Clayton	1,495	+34	74
Muscogee	1,099	+21	32
Cherokee	1,058	+6	39
Henry	886	+30	31
Troup	844	+39	25
Lowndes	758	+69	4
Colquitt	708	+11	17
Richmond	703	+16	40
Chatham	684	+33	31
Douglas	682	+13	33
Whitfield	668	+31	10
Carroll	619	0	40
Forsyth	616	+13	13
Habersham	612	+12	33
Bartow	570	+8	39
Bibb	570	+10	36
Coweta	526	+7	13
Sumter	526	+3	49
Unknown	1,154		2

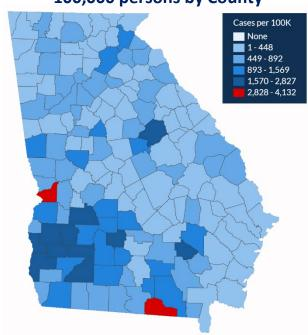
Based on patient county of residence when known *Change in cases from last report

Number in red indicates increase in cases

Cumulative Cases

	Positives	Fatalities
Georgia	60,030	2,575
U.S.	2,149,238	117,301
World	8,266,693	445,541

COVID-19 Confirmed Case Rate per 100,000 persons by County



^{*}Current Confirmed COVID-19 Hospitalizations: 881

Hot Topic

Gov. Kemp, GEMA Provide PPE Distribution Totals

Governor Brian P. Kemp announced that the state has received 22,188 resource requests to date. In response, the Georgia Emergency Management and Homeland Security Agency (GEMA/HS) has shipped millions in personal protective equipment and supplies.

GEMA/HS has distributed 5,868,241 N95 masks, 8,894,220 surgical masks, 1,065,692 face shields, 1,468,628 gowns, 17,697,420 gloves, 428,880 Tyvek coveralls, 138,992 test kits, and 154 ventilators to date.

Fatality Statistics				
Average Age	73.9 years old			
Age Range	17 to 90+ years old			
Male	1,330			
Female	1,242			
Unknown	3			

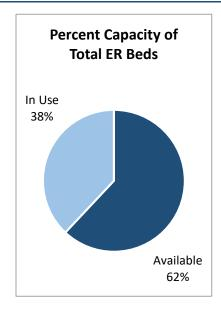
References

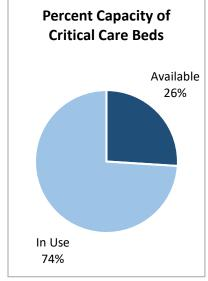
www.DoINeedaCOVID19Test.com www.dph.georgia.gov www.gema.ga.gov www.cdc.gov www.coronavirus.gov

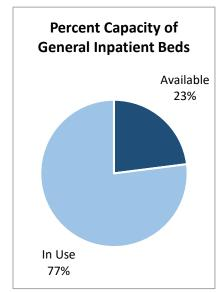
COVID-19 Hotline

^{***}Does not include persons under investigation for COVID-19

*** Pulled from DPH's 2:50 p.m. Status Report







Adult Ventilator Statistics		
Capacity	2,804	
In Use	881 (31%)	
Availability	1,923 (69%)	

	ER Beds		Critic	al Care E	Beds	Genera	ıl Inpatien	t Beds	
	Сар	Use	Avail	Сар	Use	Avail	Сар	Use	Avail
Region A	133	29	104	46	26	20	464	240	224
Region B	185	20	165	147	96	51	782	647	135
Region C	224	84	140	174	110	64	838	701	137
Region D	1,007	496	511	1,202	905	297	4,633	3,602	1,031
Region E	142	45	97	70	55	15	633	482	151
Region F	304	136	168	230	205	25	1,501	1,269	232
Region G	231	80	151	190	123	67	1,291	974	317
Region H	90	20	70	40	36	4	285	167	118
Region I	142	71	71	105	84	21	812	520	292
Region J	326	109	217	204	171	33	980	839	141
Region K	161	71	90	151	94	57	768	542	226
Region L	102	26	76	76	53	23	516	333	183
Region M	84	28	56	60	32	28	325	231	94
Region N	251	69	182	218	173	45	1,273	1,023	250
TOTALS	3,382	1,284	2,098	2,913	2,163	750	15,101	11,570	3,531





Published June 18, 2020 3:45 pm

Changes are in RED

Situation Report #094

Most Impacted Counties

Counties Cases *Change Fataliti Gwinnett 5,753 +95 159 Fulton 5,325 +33 301 DeKalb 4,541 +52 158	es
Fulton 5,325 +33 301	
·	
DeKalb 4,541 +52 158	
Cobb 3,751 +39 224	
Hall 2,874 +52 58	
Dougherty 1,836 -9 151	
Clayton 1,518 +23 75	
Muscogee 1,113 +14 33	
Cherokee 1,064 +6 39	
Henry 905 +19 31	
Troup 863 +19 24	
Lowndes 813 +55 4	
Colquitt 713 +5 17	
Richmond 711 +8 41	
Douglas 698 +16 34	
Whitfield 692 +24 10	
Chatham 685 +1 31	
Forsyth 627 +11 14	
Habersham 624 +12 33	
Carroll 621 +2 40	
Bibb 573 +3 37	
Bartow 583 +13 39	
Coweta 538 +12 14	
Sumter 529 +3 49	
Unknown 1,147 1	

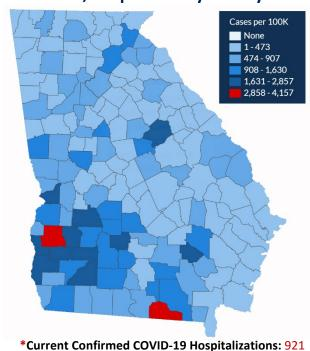
Based on patient county of residence when known *Change in cases from last report

Number in red indicates increase in cases

Cumulative Cases

	Positives	Fatalities
Georgia	60,912	2,605
U.S.	2,174,844	118,057
World	8,407,325	450,716

COVID-19 Confirmed Case Rate per 100,000 persons by County



Does not include persons under investigation for COVID-19 * Pulled from DPH's 2:50 p.m. Status Report

Hot Topic

Gov. Kemp, GEMA Provide PPE **Distribution Totals**

Governor Brian P. Kemp announced that the state has received 22,188 resource requests to date. In response, the Georgia Emergency Management and Homeland Security Agency (GEMA/HS) has shipped millions in personal protective equipment and supplies.

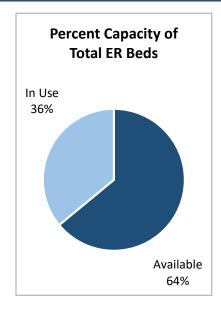
GEMA/HS has distributed 5,868,241 N95 masks, 8,894,220 surgical masks, 1,065,692 face shields, 1,468,628 gowns, 17,697,420 gloves, 428,880 Tyvek coveralls, 138,992 test kits, and 154 ventilators to date.

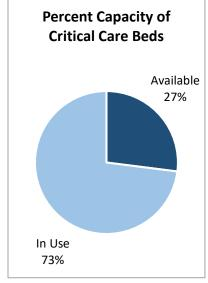
Fatality Statistics				
Average Age	73.9 years old			
Age Range	17 to 90+ years old			
Male	1,343			
Female	1,259			
Unknown	3			

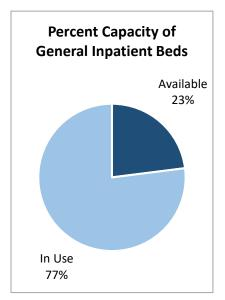
References

www.DoINeedaCOVID19Test.com www.dph.georgia.gov www.gema.ga.gov www.cdc.gov www.coronavirus.gov

COVID-19 Hotline







Adult Ventilator Statistics		
Capacity	2,811	
In Use	864 (31%)	
Availability	1,947 (69%)	

	ا	ER Beds		Critical Care Beds		General Inpatient Beds			
	Сар	Use	Avail	Сар	Use	Avail	Сар	Use	Avail
Region A	133	28	105	46	25	21	464	222	242
Region B	185	19	166	147	90	57	773	621	152
Region C	224	57	167	174	112	62	838	722	116
Region D	1,007	512	495	1,205	892	313	4,630	3,592	1,038
Region E	142	36	106	70	53	17	633	496	137
Region F	304	139	165	230	204	26	1,499	1,265	234
Region G	231	53	178	190	125	65	1,291	970	321
Region H	90	16	74	40	31	9	282	169	113
Region I	142	64	78	105	82	23	812	555	257
Region J	326	115	211	204	161	43	980	826	154
Region K	161	34	127	151	92	59	768	549	219
Region L	102	29	73	76	58	18	516	330	186
Region M	84	34	50	60	35	25	325	231	94
Region N	251	84	167	216	170	46	1,273	1,036	237
TOTALS	3,382	1,220	2,162	2,914	2,130	784	15,084	11,584	3,500





Published June 19, 2020 3:49 pm

Changes are in RED

Situation Report #095

Most Impacted Counties

	•		
Counties	Cases	*Change	Fatalities
Gwinnett	5,958	+205	161
Fulton	5,400	+75	304
DeKalb	4,637	+96	164
Cobb	3,807	+56	229
Hall	2,901	+27	58
Dougherty	1,844	+8	151
Clayton	1,550	+32	76
Muscogee	1,146	+33	34
Cherokee	1,079	+15	39
Troup	922	+59	25
Henry	920	+15	31
Lowndes	844	+31	4
Chatham	743	+58	32
Richmond	736	+25	42
Whitfield	726	+34	10
Colquitt	722	+9	17
Douglas	708	+10	34
Forsyth	638	+11	14
Habersham	630	+6	34
Carroll	627	+6	40
Bibb	590	+17	37
Bartow	583	0	39
Coweta	548	+10	14
Sumter	531	+2	49
Unknown	886		2

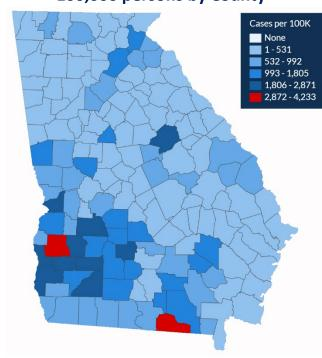
Based on patient county of residence when known *Change in cases from last report

Number in red indicates increase in cases

Cumulative Cases

	Positives	Fatalities
Georgia	62,009	2,636
U.S.	2,206,630	118,809
World	8,555,817	457,105

COVID-19 Confirmed Case Rate per 100,000 persons by County



^{*}Current Confirmed COVID-19 Hospitalizations: 937

Hot Topic

Gov. Kemp, GEMA Provide PPE Distribution Totals

Governor Brian P. Kemp announced that the state has received 22,188 resource requests to date. In response, the Georgia Emergency Management and Homeland Security Agency (GEMA/HS) has shipped millions in personal protective equipment and supplies.

GEMA/HS has distributed 5,868,241 N95 masks, 8,894,220 surgical masks, 1,065,692 face shields, 1,468,628 gowns, 17,697,420 gloves, 428,880 Tyvek coveralls, 138,992 test kits, and 154 ventilators to date.

Fatality Statistics						
Average Age	73.9 years old					
Age Range	17 to 90+ years old					
Male	1,356					
Female	1,276					
Unknown	4					

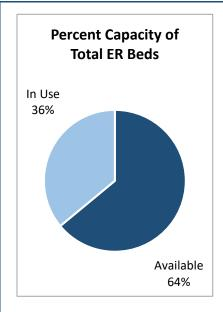
References

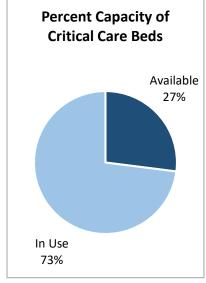
www.DoINeedaCOVID19Test.com www.dph.georgia.gov www.gema.ga.gov www.cdc.gov www.coronavirus.gov

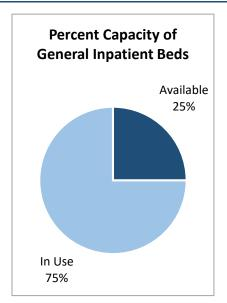
COVID-19 Hotline

^{***}Does not include persons under investigation for COVID-19

*** Pulled from DPH's 2:50 p.m. Status Report







Adult Ventilator Statistics						
Capacity	2,813					
In Use	887 (32%)					
Availability	1,926 (68%)					

	ا	ER Beds		Critical Care Beds		General Inpatient Be		t Beds	
	Сар	Use	Avail	Сар	Use	Avail	Сар	Use	Avail
Region A	133	30	103	46	23	23	464	202	262
Region B	185	35	150	147	91	56	773	637	136
Region C	224	82	142	174	107	67	838	698	140
Region D	1,007	438	569	1,204	871	333	4,634	3,547	1,087
Region E	142	34	108	70	60	10	633	511	122
Region F	304	160	144	230	203	27	1,505	1,252	253
Region G	231	62	169	190	129	61	1,291	921	370
Region H	89	18	71	40	31	9	282	178	104
Region I	142	72	70	105	85	20	812	540	272
Region J	326	115	211	204	162	42	1,032	771	261
Region K	161	46	115	151	90	61	768	537	231
Region L	102	31	71	76	59	17	516	342	174
Region M	84	27	57	60	39	21	325	219	106
Region N	251	80	171	210	171	39	1,275	1,054	221
TOTALS	3,381	1,230	2,151	2,907	2,121	786	15,148	11,409	3,739





Published June 20, 2020 3:45 pm

Changes are in RED

Situation Report #096

Most Impacted Counties

	<u> </u>		
Counties	Cases	*Change	Fatalities
Gwinnett	6,043	+85	162
Fulton	5,444	+44	304
DeKalb	4,666	+29	165
Cobb	3,841	+34	229
Hall	2,922	+21	58
Dougherty	1,844	0	151
Clayton	1,567	+17	76
Muscogee	1,147	+1	34
Cherokee	1,093	+14	39
Troup	947	+25	26
Henry	930	+10	31
Lowndes	871	+27	4
Chatham	760	+17	32
Whitfield	741	+15	10
Richmond	740	+4	42
Colquitt	729	+7	17
Douglas	712	+4	35
Forsyth	642	+4	14
Habersham	635	+5	34
Carroll	622	-5	39
Bibb	597	+7	37
Bartow	587	+4	39
Coweta	545	-3	14
Sumter	532	+1	49
Unknown	1,850		1

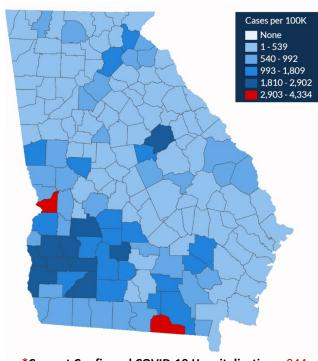
Based on patient county of residence when known *Change in cases from last report

Number in red indicates increase in cases

Cumulative Cases

	Positives	Fatalities
Georgia	63,809	2,642
U.S.	2,240,617	119,460
World	8,733,136	461,675

COVID-19 Confirmed Case Rate per 100,000 persons by County



^{*}Current Confirmed COVID-19 Hospitalizations: 944

Hot Topic

Gov. Kemp, GEMA Provide PPE Distribution Totals

Governor Brian P. Kemp announced that the state has received 22,188 resource requests to date. In response, the Georgia Emergency Management and Homeland Security Agency (GEMA/HS) has shipped millions in personal protective equipment and supplies.

GEMA/HS has distributed 5,868,241 N95 masks, 8,894,220 surgical masks, 1,065,692 face shields, 1,468,628 gowns, 17,697,420 gloves, 428,880 Tyvek coveralls, 138,992 test kits, and 154 ventilators to date.

Fatality Statistics						
Average Age	73.9 years old					
Age Range	17 to 90+ years old					
Male	1,359					
Female	1,279					
Unknown	4					

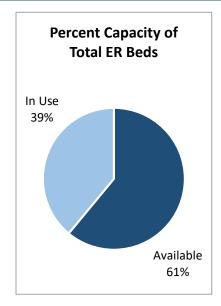
References

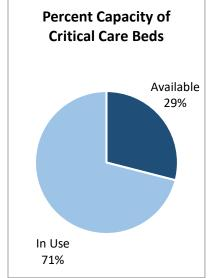
www.DoINeedaCOVID19Test.com www.dph.georgia.gov www.gema.ga.gov www.cdc.gov www.coronavirus.gov

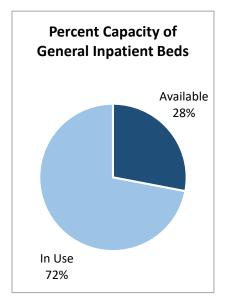
COVID-19 Hotline

^{**}Does not include persons under investigation for COVID-19

*** Pulled from DPH's 2:50 p.m. Status Report







Adult Ventilator Statistics						
Capacity	2,812					
In Use	893 (32%)					
Availability	1,919 (68%)					

	1	ER Beds		Critical Care Beds		General Inpatient Bed		t Beds	
	Сар	Use	Avail	Сар	Use	Avail	Сар	Use	Avail
Region A	133	21	112	46	28	18	464	216	248
Region B	185	25	160	147	78	69	773	581	192
Region C	224	85	139	174	104	70	838	669	169
Region D	1,007	529	478	1,199	870	329	4,631	3,463	1,168
Region E	142	66	76	70	55	15	633	457	176
Region F	304	130	174	230	190	40	1,504	1,186	318
Region G	231	76	155	190	121	69	1,291	880	411
Region H	89	29	60	40	30	10	281	154	127
Region I	142	62	80	105	83	22	812	544	268
Region J	326	118	208	204	161	43	1,032	755	277
Region K	161	45	116	151	81	70	768	530	238
Region L	102	31	71	76	61	15	516	303	213
Region M	84	24	60	74	29	45	325	200	125
Region N	251	79	172	215	188	27	1,274	998	276
TOTALS	3,381	1,320	2,061	2,921	2,079	842	15,142	10,936	4,206





Published June 21, 2020 6:38 pm

Changes are in RED

Situation Report #097

Most Impacted Counties

	•		
Counties	Cases	*Change	Fatalities
Gwinnett	6,151	+108	162
Fulton	5,496	+52	304
DeKalb	4,694	+28	165
Cobb	3,893	+52	230
Hall	2,935	+13	58
Dougherty	1,848	+4	151
Clayton	1,598	+31	76
Muscogee	1,169	+22	34
Cherokee	1,099	+6	39
Troup	978	+31	26
Henry	945	+15	31
Lowndes	911	+40	4
Chatham	779	+19	32
Whitfield	763	+22	10
Richmond	746	+6	42
Colquitt	734	+5	17
Douglas	724	+12	35
Forsyth	650	+8	14
Habersham	637	+2	34
Carroll	625	+3	39
Bibb	601	+4	37
Bartow	596	+9	39
Coweta	550	+5	14
Sumter	532	0	49
Unknown	1,958		1

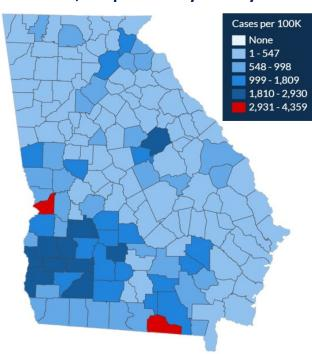
Based on patient county of residence when known *Change in cases from last report

Number in red indicates increase in cases

Cumulative Cases

	Positives	Fatalities
Georgia	64,701	2,643
U.S.	2,274,280	119,921
World	8,896,153	465,896

COVID-19 Confirmed Case Rate per 100,000 persons by County



^{*}Current Confirmed COVID-19 Hospitalizations: 960

Hot Topic

Gov. Kemp, GEMA Provide PPE Distribution Totals

Governor Brian P. Kemp announced that the state has received 22,188 resource requests to date. In response, the Georgia Emergency Management and Homeland Security Agency (GEMA/HS) has shipped millions in personal protective equipment and supplies.

GEMA/HS has distributed 5,868,241 N95 masks, 8,894,220 surgical masks, 1,065,692 face shields, 1,468,628 gowns, 17,697,420 gloves, 428,880 Tyvek coveralls, 138,992 test kits, and 154 ventilators to date.

Fatality Statistics				
Average Age	73.9 years old			
Age Range	17 to 90+ years old			
Male	1,360			
Female	1,280			
Unknown	3			

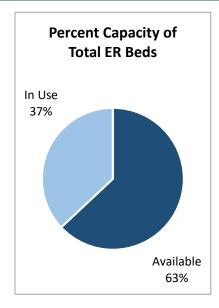
References

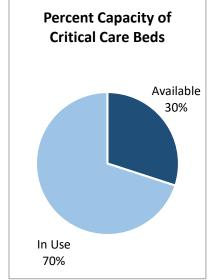
www.DolNeedaCOVID19Test.com www.dph.georgia.gov www.gema.ga.gov www.cdc.gov www.coronavirus.gov

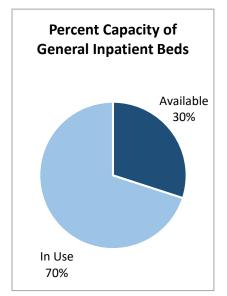
COVID-19 Hotline

^{***}Does not include persons under investigation for COVID-19

*** Pulled from DPH's 5:47 p.m. Status Report







Adult Ventilator Statistics				
Capacity	2,813			
In Use	887 (32%)			
Availability	1,926 (68%)			

	ı	ER Beds		Critic	al Care E	Beds	Genera	ıl Inpatien	t Beds
	Сар	Use	Avail	Сар	Use	Avail	Сар	Use	Avail
Region A	133	23	110	46	28	18	464	215	249
Region B	185	22	163	147	85	62	773	572	201
Region C	224	99	125	174	97	77	838	642	196
Region D	1,007	495	512	1,198	844	354	4,616	3,366	1,250
Region E	142	39	103	70	55	15	633	450	183
Region F	304	114	190	230	186	44	1,504	1,154	350
Region G	231	80	151	190	121	69	1,291	871	420
Region H	89	14	75	40	26	14	282	139	143
Region I	142	63	79	105	81	24	812	532	280
Region J	326	123	203	204	172	32	1,032	726	306
Region K	161	29	132	151	78	70	768	483	285
Region L	108	28	79	76	55	21	516	301	215
Region M	84	24	60	74	31	43	325	194	131
Region N	251	90	161	216	187	29	1,268	947	321
TOTALS	3,387	1,243	2,143	2,921	2,046	875	15,122	10,592	4,530





Published June 22, 2020 3:31 pm

Changes are in RED

Situation Report #098

Most Impacted Counties

	•		
Counties	Cases	*Change	Fatalities
Gwinnett	6,407	+256	162
Fulton	5,705	+209	304
DeKalb	4,791	+97	165
Cobb	3,969	+76	229
Hall	2,946	+11	58
Dougherty	1,854	+6	152
Clayton	1,631	+33	76
Muscogee	1,213	+44	34
Cherokee	1,114	+15	39
Troup	1,027	+49	28
Henry	964	+19	31
Lowndes	939	+28	4
Chatham	807	+28	33
Whitfield	800	+37	10
Richmond	755	+9	42
Colquitt	748	+14	17
Douglas	740	+16	36
Forsyth	660	+10	14
Habersham	639	+2	34
Carroll	635	+10	39
Bibb	609	+8	37
Bartow	604	+8	39
Coweta	554	+4	14
Tift	549	+24	25
Unknown	1,792		1

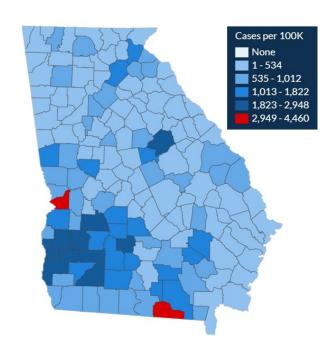
Based on patient county of residence when known *Change in cases from last report

Number in red indicates increase in cases

Cumulative Cases

	Positives	Fatalities
Georgia	65,928	2,648
U.S.	2,291,353	120,106
World	9,006,757	469,220

COVID-19 Confirmed Case Rate per 100,000 persons by County



^{*}Current Confirmed COVID-19 Hospitalizations: 1,000

Hot Topic

Gov. Kemp, GEMA Provide PPE Distribution Totals

Governor Brian P. Kemp announced that the state has received 22,188 resource requests to date. In response, the Georgia Emergency Management and Homeland Security Agency (GEMA/HS) has shipped millions in personal protective equipment and supplies.

GEMA/HS has distributed 5,868,241 N95 masks, 8,894,220 surgical masks, 1,065,692 face shields, 1,468,628 gowns, 17,697,420 gloves, 428,880 Tyvek coveralls, 138,992 test kits, and 154 ventilators to date.

Fatality Statistics				
Average Age	73.9 years old			
Age Range	17 to 90+ years old			
Male	1,361			
Female	1,284			
Unknown	3			

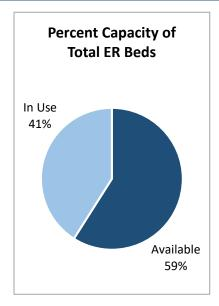
References

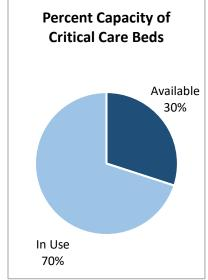
www.DoINeedaCOVID19Test.com www.dph.georgia.gov www.gema.ga.gov www.cdc.gov www.coronavirus.gov

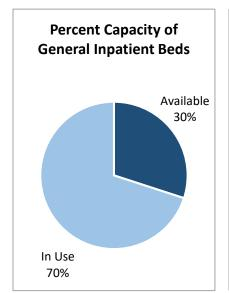
COVID-19 Hotline

^{***}Does not include persons under investigation for COVID-19

*** Pulled from DPH's 2:50 p.m. Status Report







Adult Ventilator Statistics				
Capacity	2,814			
In Use	896 (32%)			
Availability	1,918 (68%)			

	ER Beds		Critic	al Care E	Beds	Genera	ıl Inpatien	t Beds	
	Сар	Use	Avail	Сар	Use	Avail	Сар	Use	Avail
Region A	133	32	101	46	30	16	464	213	251
Region B	185	34	151	147	86	61	773	505	268
Region C	224	91	133	174	99	75	838	652	186
Region D	1,007	527	480	1,199	828	371	4,630	3,345	1,285
Region E	142	35	107	70	57	13	633	466	167
Region F	304	124	180	230	191	39	1,504	1,172	332
Region G	231	93	138	190	120	70	1,291	862	429
Region H	89	27	62	40	24	16	278	151	127
Region I	142	70	72	105	88	17	812	528	284
Region J	326	144	182	204	159	45	1,032	729	303
Region K	161	34	127	151	79	72	797	518	279
Region L	108	35	73	76	59	17	516	286	230
Region M	84	45	39	74	43	31	325	201	124
Region N	251	83	168	214	185	29	1,256	941	315
TOTALS	3,387	1,374	2,013	2,920	2,048	872	15,149	10,569	4,580





Published June 23, 2020 6:20 pm

Changes are in RED

Situation Report #099

Most Impacted Counties

Cocco	N. C.	
Cases	*Change	Fatalities
6,636	+229	163
5,885	+180	302
5,042	+251	166
4,134	+165	234
2,982	+36	58
1,865	+11	153
1,687	+56	77
1,341	+128	39
1,158	+131	29
1,126	+12	41
1,013	+49	31
975	+36	6
872	+65	35
819	+19	10
778	+38	35
776	+21	48
764	+16	18
694	+34	14
646	+11	39
644	+5	35
627	+18	37
625	+21	39
569	+15	15
569	+20	25
1,482		2
	5,885 5,042 4,134 2,982 1,865 1,687 1,341 1,158 1,126 1,013 975 872 819 778 776 764 694 646 644 627 625 569 569	6,636 +229 5,885 +180 5,042 +251 4,134 +165 2,982 +36 1,865 +11 1,687 +56 1,341 +128 1,158 +131 1,126 +12 1,013 +49 975 +36 872 +65 819 +19 778 +38 776 +21 764 +16 694 +34 646 +11 644 +5 627 +18 625 +21 569 +15 569 +20

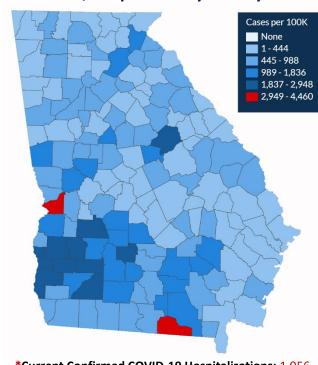
Based on patient county of residence when known *Change in cases from last report

Number in red indicates increase in cases

Cumulative Cases

	Positives	Fatalities
Georgia	67,678	2,688
U.S.	2,332,850	121,029
World	9,169,329	473,930

COVID-19 Confirmed Case Rate per 100,000 persons by County



^{*}Current Confirmed COVID-19 Hospitalizations: 1,056

Hot Topic

All Georgians Eligible for Free **COVID-19 Testing**

All Georgians are eligible for free COVID-19 testing, regardless of whether or not symptoms are present.

Individuals seeking to be tested must make an appointment by contacting their local Health Department or healthcare provider. A list of Direct Patient Lines for local Health Departments can be found on the Georgia Department of Public Health homepage, and a list of testing site locations can be found at the link below.

https://dph.georgia.gov/locations/covid-19-testingsite.

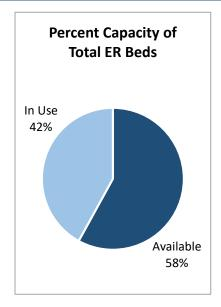
Fatality Statistics				
Average Age	73.9 years old			
Age Range	17 to 90+ years old			
Male	1,385			
Female	1,300			
Unknown	3			

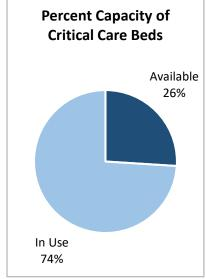
References

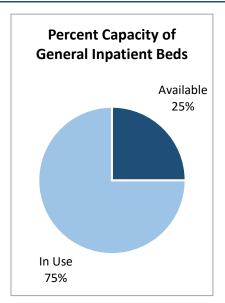
www.DoINeedaCOVID19Test.com www.dph.georgia.gov www.gema.ga.gov www.cdc.gov www.coronavirus.gov

COVID-19 Hotline

^{**}Does not include persons under investigation for COVID-19 *** Pulled from DPH's 2:50 p.m. Status Report

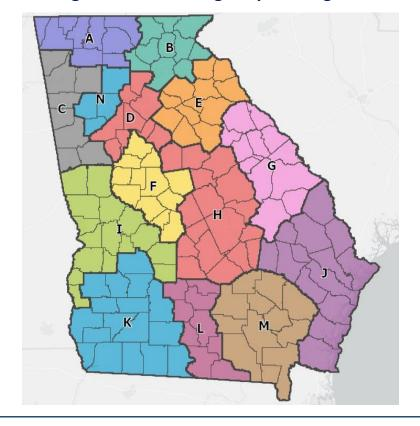






Adult Ventilator Statistics						
Capacity	2,814					
In Use	926 (33%)					
Availability	1,888 (67%)					

	ER Beds			Critic	al Care E	Beds	General Inpatient Beds		
	Сар	Use	Avail	Сар	Use	Avail	Сар	Use	Avail
Region A	133	29	104	46	30	16	464	225	239
Region B	185	83	102	147	95	52	773	596	177
Region C	224	82	142	174	99	75	838	706	132
Region D	1,007	589	418	1,198	884	314	4,630	3,638	992
Region E	142	42	100	70	58	12	633	478	155
Region F	304	131	173	230	207	23	1,506	1,209	297
Region G	231	101	130	190	130	60	1,291	912	379
Region H	89	22	67	40	29	11	280	154	126
Region I	142	67	75	105	82	23	812	553	259
Region J	326	106	220	211	160	51	1,025	788	237
Region K	161	43	118	151	82	69	794	555	239
Region L	108	19	89	76	61	15	516	317	199
Region M	84	31	53	60	43	17	325	238	87
Region N	251	81	170	218	188	30	1,235	1,025	210
TOTALS	3,387	1,426	1,961	2,916	2,148	768	15,122	11,394	3,728





Published June 24, 2020 3:43 pm

Changes are in RED

Situation Report #100

Most Impacted Counties

Cases	*Change	Fatalities
7,036	+400	164
6,052	+167	302
5,158	+116	166
4,269	+135	236
3,032	+50	58
1,866	+1	153
1,726	+39	78
1,392	+51	39
1,209	+51	29
1,156	+30	42
1,062	+49	31
1,017	+42	7
935	+63	35
846	+27	10
793	+15	35
785	+21	18
785	+9	48
721	+27	14
650	+4	39
647	+3	35
644	+17	38
633	+8	39
600	+31	25
599	+30	15
1,249		2
	7,036 6,052 5,158 4,269 3,032 1,866 1,726 1,392 1,209 1,156 1,062 1,017 935 846 793 785 785 721 650 647 644 633 600 599	7,036 +400 6,052 +167 5,158 +116 4,269 +135 3,032 +50 1,866 +1 1,726 +39 1,392 +51 1,209 +51 1,156 +30 1,062 +49 1,017 +42 935 +63 846 +27 793 +15 785 +21 785 +9 721 +27 650 +4 647 +3 644 +17 633 +8 600 +31 599 +30

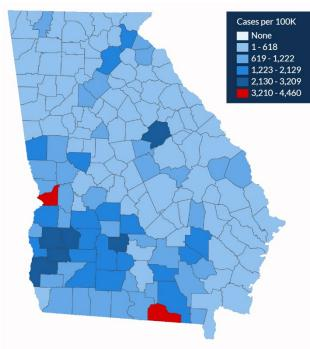
Based on patient county of residence when known *Change in cases from last report

Number in red indicates increase in cases

Cumulative Cases

	Positives	Fatalities
Georgia	69,381	2,698
U.S.	2,364,874	121,662
World	9,323,932	479,215

COVID-19 Confirmed Case Rate per 100,000 persons by County



^{*}Current Confirmed COVID-19 Hospitalizations: 1,124

Hot Topic

GEMA/HS Preparing COVID-19 Alternate Care Facility in Milledgeville

The Office of Governor Brian P. Kemp announced the Georgia Emergency Management and Homeland Security Agency is preparing a COVID-19 alternate care facility for non-critical patients in Milledgeville.

The 80-bed site will be housed at the National Guard Youth Challenge Academy facility located at 451 Baland Road, and staffed with contract medical personnel from PAE Staffing – the same company used to staff the alternate care facility at the Georgia World Congress Center. The facility is expected to be completed in early July.

Fatality Statistics						
Average Age	73.9 years old					
Age Range	17 to 90+ years old					
Male	1,389					
Female	1,306					
Unknown	3					

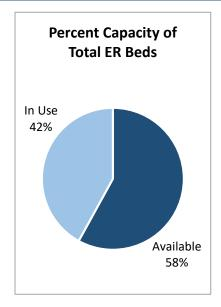
References

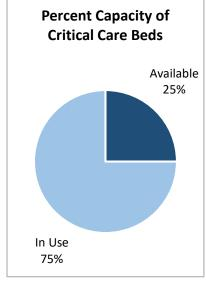
www.DolNeedaCOVID19Test.com www.dph.georgia.gov www.gema.ga.gov www.cdc.gov www.coronavirus.gov

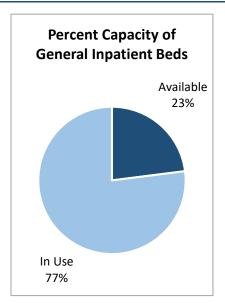
COVID-19 Hotline

^{***}Does not include persons under investigation for COVID-19

*** Pulled from DPH's 2:50 p.m. Status Report







Adult Ventilator Statistics						
Capacity	2,813					
In Use	890 (32%)					
Availability	1,923 (68%)					

	ER Beds			Critic	Critical Care Beds		General Inpatient Beds		
	Сар	Use	Avail	Сар	Use	Avail	Сар	Use	Avail
Region A	133	49	84	46	27	19	464	222	242
Region B	185	79	106	147	95	52	762	646	116
Region C	224	92	132	174	110	64	838	708	130
Region D	1,007	490	517	1,203	910	293	4,651	3,692	959
Region E	142	32	110	70	56	14	633	513	120
Region F	304	137	167	230	212	18	1,504	1,240	264
Region G	231	96	135	190	123	67	1,291	960	331
Region H	89	19	70	40	37	3	282	171	111
Region I	142	93	49	105	78	27	812	558	254
Region J	326	104	222	211	168	43	1,025	787	238
Region K	161	61	100	151	85	66	794	551	243
Region L	108	23	85	76	60	16	516	341	175
Region M	84	35	49	60	40	20	325	240	85
Region N	251	105	146	218	185	33	1,257	1,047	210
TOTALS	3,387	1,415	1,972	2,921	2,186	735	15,154	11,676	3,480





Published June 25, 2020 3:34 pm

Changes are in RED

Situation Report #101

Most Impacted Counties

	•		
Counties	Cases	*Change	Fatalities
Gwinnett	7,223	+187	167
Fulton	6,163	+111	309
DeKalb	5,258	+100	168
Cobb	4,347	+78	237
Hall	3,048	+16	59
Dougherty	1,870	+4	154
Clayton	1,781	+55	79
Muscogee	1,428	+36	40
Troup	1,233	+24	29
Cherokee	1,177	+21	44
Henry	1,077	+15	31
Lowndes	1,040	+23	8
Chatham	999	+64	36
Whitfield	890	+44	10
Douglas	821	+28	35
Colquitt	803	+18	18
Richmond	802	+17	48
Forsyth	737	+16	15
Bibb	664	+20	38
Carroll	651	+1	39
Habersham	648	+1	35
Tift	642	+42	25
Bartow	639	+6	40
Coweta	600	+1	15
Unknown	1,341		2

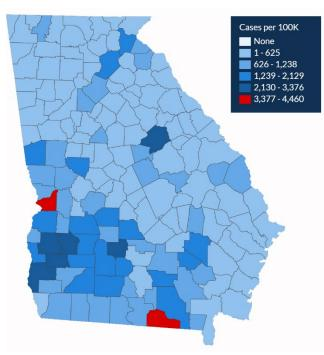
Based on patient county of residence when known *Change in cases from last report

Number in red indicates increase in cases

Cumulative Cases

	Positives	Fatalities
Georgia	71,095	2,745
U.S.	2,398,491	122,320
World	9,494,571	484,155

COVID-19 Confirmed Case Rate per 100,000 persons by County



^{*}Current Confirmed COVID-19 Hospitalizations: 1,135

Hot Topic

GEMA/HS Preparing COVID-19 Alternate Care Facility in Milledgeville

The Office of Governor Brian P. Kemp announced the Georgia Emergency Management and Homeland Security Agency is preparing a COVID-19 alternate care facility for non-critical patients in Milledgeville.

The 80-bed site will be housed at the National Guard Youth Challenge Academy facility located at 451 Baland Road, and staffed with contract medical personnel from PAE Staffing – the same company used to staff the alternate care facility at the Georgia World Congress Center. The facility is expected to be completed in early July.

Fatality Statistics						
Average Age	73.9 years old					
Age Range 17 to 90+ years old						
Male	1,415					
Female	1,327					
Unknown	3					

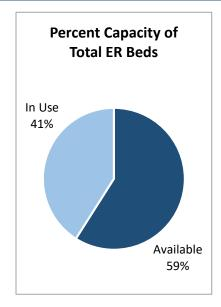
References

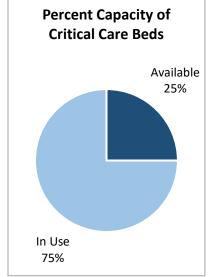
www.DolNeedaCOVID19Test.com www.dph.georgia.gov www.gema.ga.gov www.cdc.gov www.coronavirus.gov

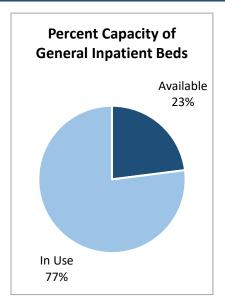
COVID-19 Hotline

^{**}Does not include persons under investigation for COVID-19

*** Pulled from DPH's 2:50 p.m. Status Report







Adult Ventilator Statistics						
Capacity	2,807					
In Use	855 (30%)					
Availability	1,952 (70%)					

	ER Beds			Critic	Critical Care Beds		General Inpatient Beds		
	Сар	Use	Avail	Сар	Use	Avail	Сар	Use	Avail
Region A	133	33	100	46	30	16	464	215	249
Region B	185	34	151	147	88	59	762	557	205
Region C	224	107	117	174	98	76	838	739	99
Region D	1,007	545	462	1,203	914	289	4,649	3,664	985
Region E	142	34	108	70	62	8	633	519	114
Region F	304	133	171	230	204	26	1,504	1,217	287
Region G	231	93	138	190	141	49	1,291	1,019	272
Region H	89	21	68	40	32	8	282	142	140
Region I	142	87	55	105	87	18	812	553	259
Region J	326	108	218	211	175	36	1,025	793	232
Region K	161	46	115	151	79	72	794	568	226
Region L	108	25	83	76	54	22	516	358	158
Region M	84	34	50	60	41	19	325	238	87
Region N	251	99	152	209	173	36	1,272	1,068	204
TOTALS	3,387	1,399	1,988	2,912	2,178	734	15,167	11,650	3,517





Published June 26, 2020 3:31 pm

Changes are in RED

Situation Report #102

Most Impacted Counties

Counties	Cases	*Change	Fatalities
Gwinnett	7,463	+240	168
Fulton	6,350	+187	311
DeKalb	5,322	+64	171
Cobb	4,433	+86	238
Hall	3,075	+27	59
Dougherty	1,873	+3	154
Clayton	1,825	+44	79
Muscogee	1,454	+26	43
Troup	1,277	+44	31
Cherokee	1,189	+12	44
Henry	1,093	+16	33
Lowndes	1,087	+47	9
Chatham	1,044	+45	37
Whitfield	917	+27	10
Douglas	843	+22	36
Colquitt	837	+34	18
Richmond	813	+11	48
Forsyth	756	+19	15
Bibb	702	+38	38
Tift	679	+37	25
Carroll	658	+7	39
Habersham	656	+8	35
Bartow	645	+6	41
Coweta	615	+15	15
Unknown	1,469		2

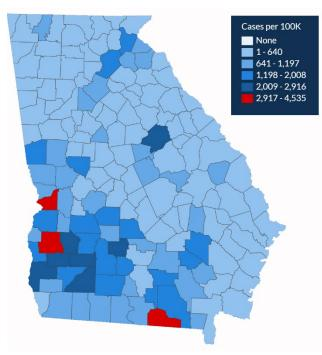
Based on patient county of residence when known *Change in cases from last report

Number in red indicates increase in cases

Cumulative Cases

	Positives	Fatalities
Georgia	72,995	2,770
U.S.	2,446,706	124,749
World	9,682,414	491,113

COVID-19 Confirmed Case Rate per 100,000 persons by County



^{*}Current Confirmed COVID-19 Hospitalizations: 1,184

Hot Topic

GEMA/HS Preparing COVID-19 Alternate Care Facility in Milledgeville

The Office of Governor Brian P. Kemp announced the Georgia Emergency Management and Homeland Security Agency is preparing a COVID-19 alternate care facility for non-critical patients in Milledgeville.

The 80-bed site will be housed at the National Guard Youth Challenge Academy facility located at 451 Baland Road, and staffed with contract medical personnel from PAE Staffing – the same company used to staff the alternate care facility at the Georgia World Congress Center. The facility is expected to be completed in early July.

Fatality Statistics						
Average Age	73.8 years old					
Age Range	17 to 90+ years old					
Male	1,426					
Female	1,341					
Unknown	3					

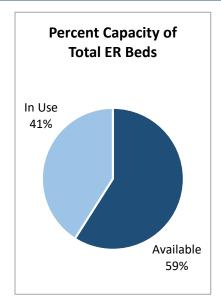
References

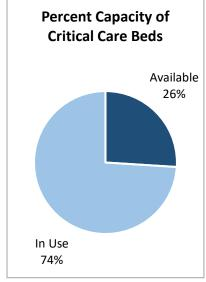
www.DolNeedaCOVID19Test.com www.dph.georgia.gov www.gema.ga.gov www.cdc.gov www.coronavirus.gov

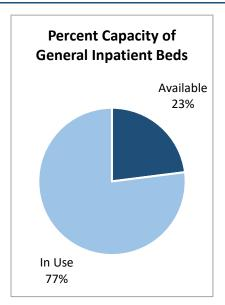
COVID-19 Hotline

^{**}Does not include persons under investigation for COVID-19

*** Pulled from DPH's 2:50 p.m. Status Report







Adult Ventilator Statistics					
Capacity	2,808				
In Use	864 (31%)				
Availability	1,944 (69%)				

	1	ER Beds		Critic	al Care E	Beds	Genera	ıl Inpatien	t Beds
	Сар	Use	Avail	Сар	Use	Avail	Сар	Use	Avail
Region A	133	48	85	46	29	17	464	202	262
Region B	185	33	152	147	100	47	762	555	207
Region C	224	109	115	174	99	75	838	728	110
Region D	1,007	509	498	1,188	906	282	4,671	3,709	962
Region E	142	35	107	70	52	18	633	495	138
Region F	304	121	183	230	198	32	1,502	1,217	285
Region G	231	95	136	190	135	55	1,291	1,060	231
Region H	89	18	71	40	29	11	263	125	138
Region I	142	66	76	105	81	24	812	566	246
Region J	326	144	182	211	175	36	1,025	779	246
Region K	161	38	123	151	81	70	794	569	225
Region L	108	40	68	76	61	15	516	353	163
Region M	84	40	44	60	40	20	325	254	71
Region N	251	95	156	211	170	41	1,264	1,074	190
TOTALS	3,387	1,391	1,996	2,899	2,156	743	15,160	11,686	3,474





Published June 27, 2020 3:29 pm

Changes are in RED

Situation Report #103

Most Impacted Counties

	•		
Counties	Cases	*Change	Fatalities
Gwinnett	7,604	+141	169
Fulton	6,506	156	311
DeKalb	5,404	+82	171
Cobb	4,526	+93	239
Hall	3,101	+26	59
Dougherty	1,883	+10	154
Clayton	1,864	+39	79
Muscogee	1,496	+42	43
Troup	1,300	+23	31
Cherokee	1,219	+30	44
Lowndes	1,129	+42	9
Henry	1,128	+35	33
Chatham	1,088	+44	37
Whitfield	976	+59	10
Colquitt	895	+58	18
Douglas	864	+21	36
Richmond	822	+9	48
Forsyth	778	+22	15
Bibb	724	+22	38
Tift	686	+7	25
Carroll	669	+11	39
Bartow	659	+14	42
Habersham	659	+3	35
Coweta	634	+19	15
Unknown	1,593		2

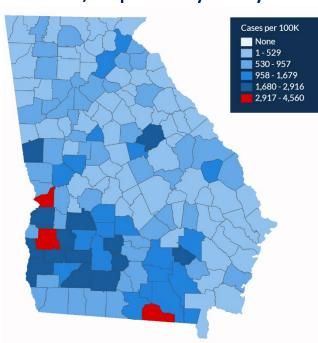
Based on patient county of residence when known *Change in cases from last report

Number in red indicates increase in cases

Cumulative Cases

	Positives	Fatalities
Georgia	74,985	2,776
U.S.	2,492,246	125,340
World	9,871,711	495,781

COVID-19 Confirmed Case Rate per 100,000 persons by County



^{*}Current Confirmed COVID-19 Hospitalizations: 1,178

Hot Topic

GEMA/HS Preparing COVID-19 Alternate Care Facility in Milledgeville

The Office of Governor Brian P. Kemp announced the Georgia Emergency Management and Homeland Security Agency is preparing a COVID-19 alternate care facility for non-critical patients in Milledgeville.

The 80-bed site will be housed at the National Guard Youth Challenge Academy facility located at 451 Baland Road, and staffed with contract medical personnel from PAE Staffing – the same company used to staff the alternate care facility at the Georgia World Congress Center. The facility is expected to be completed in early July.

Fatality Statistics						
Average Age	73.8 years old					
Age Range	17 to 90+ years old					
Male	1,428					
Female	1,346					
Unknown	2					

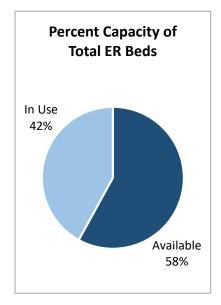
References

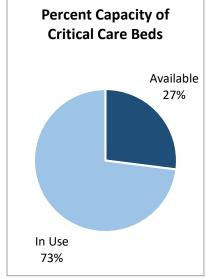
www.DoINeedaCOVID19Test.com www.dph.georgia.gov www.gema.ga.gov www.cdc.gov www.coronavirus.gov

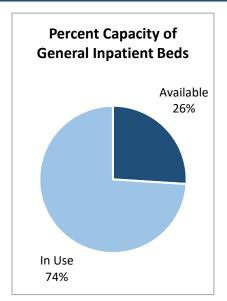
COVID-19 Hotline

^{**}Does not include persons under investigation for COVID-19

*** Pulled from DPH's 2:50 p.m. Status Report







Adult Ventilator Statistics						
Capacity	2,808					
In Use	853 (30%)					
Availability	1,955 (70%)					

	ا	ER Beds		Critic	al Care E	Beds	Genera	ıl Inpatien	t Beds
	Сар	Use	Avail	Сар	Use	Avail	Сар	Use	Avail
Region A	133	34	99	46	28	18	464	195	269
Region B	185	29	156	147	93	54	762	617	145
Region C	224	108	116	174	104	70	838	701	137
Region D	1,007	524	483	1,181	894	287	4,659	3,614	1,045
Region E	142	62	80	70	54	16	633	468	165
Region F	304	145	159	230	196	34	1,501	1,165	336
Region G	231	97	134	190	126	64	1,291	981	310
Region H	89	25	64	39	31	8	262	113	149
Region I	142	62	80	105	80	25	812	556	256
Region J	326	112	214	211	178	33	1,025	740	285
Region K	161	42	119	151	73	78	794	506	288
Region L	108	40	68	76	60	16	516	328	188
Region M	84	41	43	74	35	39	325	237	88
Region N	251	111	140	211	167	44	1,258	1,046	212
TOTALS	3,387	1,432	1,955	2,905	2,119	786	15,140	11,267	3,873





Published June 28, 2020 3:31 pm

Changes are in RED

Situation Report #104

Most Impacted Counties

Counties Cases *Change Fatalities Gwinnett 7,685 +81 169 Fulton 6,610 +104 311 DeKalb 5,448 +44 171 Cobb 4,607 +81 240 Hall 3,117 +16 59 Clayton 1,884 +20 79 Dougherty 1,883 0 154 Muscogee 1,520 +24 43 Troup 1,335 +35 31 Cherokee 1,253 +34 44 Henry 1,141 +13 33 Lowndes 1,136 +7 9 Chatham 1,095 +7 37 Whitfield 1,001 +25 10 Colquitt 907 +12 18 Douglas 878 +14 36 Richmond 852 +30 48 Forsyth 788 +10 15				
Fulton 6,610 +104 311 DeKalb 5,448 +44 171 Cobb 4,607 +81 240 Hall 3,117 +16 59 Clayton 1,884 +20 79 Dougherty 1,883 0 154 Muscogee 1,520 +24 43 Troup 1,335 +35 31 Cherokee 1,253 +34 44 Henry 1,141 +13 33 Lowndes 1,136 +7 9 Chatham 1,095 +7 37 Whitfield 1,001 +25 10 Colquitt 907 +12 18 Douglas 878 +14 36 Richmond 852 +30 48 Forsyth 788 +10 15 Bibb 730 +6 38 Tift 695 +9 25 Carroll 673 +4 39 Bartow 671 +	Counties	Cases	*Change	Fatalities
DeKalb 5,448 +44 171 Cobb 4,607 +81 240 Hall 3,117 +16 59 Clayton 1,884 +20 79 Dougherty 1,883 0 154 Muscogee 1,520 +24 43 Troup 1,335 +35 31 Cherokee 1,253 +34 44 Henry 1,141 +13 33 Lowndes 1,136 +7 9 Chatham 1,095 +7 37 Whitfield 1,001 +25 10 Colquitt 907 +12 18 Douglas 878 +14 36 Richmond 852 +30 48 Forsyth 788 +10 15 Bibb 730 +6 38 Tift 695 +9 25 Carroll 673 +4 39 <td< td=""><td>Gwinnett</td><td>7,685</td><td>+81</td><td>169</td></td<>	Gwinnett	7,685	+81	169
Cobb 4,607 +81 240 Hall 3,117 +16 59 Clayton 1,884 +20 79 Dougherty 1,883 0 154 Muscogee 1,520 +24 43 Troup 1,335 +35 31 Cherokee 1,253 +34 44 Henry 1,141 +13 33 Lowndes 1,136 +7 9 Chatham 1,095 +7 37 Whitfield 1,001 +25 10 Colquitt 907 +12 18 Douglas 878 +14 36 Richmond 852 +30 48 Forsyth 788 +10 15 Bibb 730 +6 38 Tift 695 +9 25 Carroll 673 +4 39 Bartow 671 +12 42 Habersham 662 +3 35 Coweta 643 +9 <td>Fulton</td> <td>6,610</td> <td>+104</td> <td>311</td>	Fulton	6,610	+104	311
Hall 3,117 +16 59 Clayton 1,884 +20 79 Dougherty 1,883 0 154 Muscogee 1,520 +24 43 Troup 1,335 +35 31 Cherokee 1,253 +34 44 Henry 1,141 +13 33 Lowndes 1,136 +7 9 Chatham 1,095 +7 37 Whitfield 1,001 +25 10 Colquitt 907 +12 18 Douglas 878 +14 36 Richmond 852 +30 48 Forsyth 788 +10 15 Bibb 730 +6 38 Tift 695 +9 25 Carroll 673 +4 39 Bartow 671 +12 42 Habersham 662 +3 35 Coweta 643 +9 15	DeKalb	5,448	+44	171
Clayton 1,884 +20 79 Dougherty 1,883 0 154 Muscogee 1,520 +24 43 Troup 1,335 +35 31 Cherokee 1,253 +34 44 Henry 1,141 +13 33 Lowndes 1,136 +7 9 Chatham 1,095 +7 37 Whitfield 1,001 +25 10 Colquitt 907 +12 18 Douglas 878 +14 36 Richmond 852 +30 48 Forsyth 788 +10 15 Bibb 730 +6 38 Tift 695 +9 25 Carroll 673 +4 39 Bartow 671 +12 42 Habersham 662 +3 35 Coweta 643 +9 15	Cobb	4,607	+81	240
Dougherty 1,883 0 154 Muscogee 1,520 +24 43 Troup 1,335 +35 31 Cherokee 1,253 +34 44 Henry 1,141 +13 33 Lowndes 1,136 +7 9 Chatham 1,095 +7 37 Whitfield 1,001 +25 10 Colquitt 907 +12 18 Douglas 878 +14 36 Richmond 852 +30 48 Forsyth 788 +10 15 Bibb 730 +6 38 Tift 695 +9 25 Carroll 673 +4 39 Bartow 671 +12 42 Habersham 662 +3 35 Coweta 643 +9 15	Hall	3,117	+16	59
Muscogee 1,520 +24 43 Troup 1,335 +35 31 Cherokee 1,253 +34 44 Henry 1,141 +13 33 Lowndes 1,136 +7 9 Chatham 1,095 +7 37 Whitfield 1,001 +25 10 Colquitt 907 +12 18 Douglas 878 +14 36 Richmond 852 +30 48 Forsyth 788 +10 15 Bibb 730 +6 38 Tift 695 +9 25 Carroll 673 +4 39 Bartow 671 +12 42 Habersham 662 +3 35 Coweta 643 +9 15	Clayton	1,884	+20	79
Troup 1,335 +35 31 Cherokee 1,253 +34 44 Henry 1,141 +13 33 Lowndes 1,136 +7 9 Chatham 1,095 +7 37 Whitfield 1,001 +25 10 Colquitt 907 +12 18 Douglas 878 +14 36 Richmond 852 +30 48 Forsyth 788 +10 15 Bibb 730 +6 38 Tift 695 +9 25 Carroll 673 +4 39 Bartow 671 +12 42 Habersham 662 +3 35 Coweta 643 +9 15	Dougherty	1,883	0	154
Cherokee 1,253 +34 44 Henry 1,141 +13 33 Lowndes 1,136 +7 9 Chatham 1,095 +7 37 Whitfield 1,001 +25 10 Colquitt 907 +12 18 Douglas 878 +14 36 Richmond 852 +30 48 Forsyth 788 +10 15 Bibb 730 +6 38 Tift 695 +9 25 Carroll 673 +4 39 Bartow 671 +12 42 Habersham 662 +3 35 Coweta 643 +9 15	Muscogee	1,520	+24	43
Henry 1,141 +13 33 Lowndes 1,136 +7 9 Chatham 1,095 +7 37 Whitfield 1,001 +25 10 Colquitt 907 +12 18 Douglas 878 +14 36 Richmond 852 +30 48 Forsyth 788 +10 15 Bibb 730 +6 38 Tift 695 +9 25 Carroll 673 +4 39 Bartow 671 +12 42 Habersham 662 +3 35 Coweta 643 +9 15	Troup	1,335	+35	31
Lowndes 1,136 +7 9 Chatham 1,095 +7 37 Whitfield 1,001 +25 10 Colquitt 907 +12 18 Douglas 878 +14 36 Richmond 852 +30 48 Forsyth 788 +10 15 Bibb 730 +6 38 Tift 695 +9 25 Carroll 673 +4 39 Bartow 671 +12 42 Habersham 662 +3 35 Coweta 643 +9 15	Cherokee	1,253	+34	44
Chatham 1,095 +7 37 Whitfield 1,001 +25 10 Colquitt 907 +12 18 Douglas 878 +14 36 Richmond 852 +30 48 Forsyth 788 +10 15 Bibb 730 +6 38 Tift 695 +9 25 Carroll 673 +4 39 Bartow 671 +12 42 Habersham 662 +3 35 Coweta 643 +9 15	Henry	1,141	+13	33
Whitfield 1,001 +25 10 Colquitt 907 +12 18 Douglas 878 +14 36 Richmond 852 +30 48 Forsyth 788 +10 15 Bibb 730 +6 38 Tift 695 +9 25 Carroll 673 +4 39 Bartow 671 +12 42 Habersham 662 +3 35 Coweta 643 +9 15	Lowndes	1,136	+7	9
Colquitt 907 +12 18 Douglas 878 +14 36 Richmond 852 +30 48 Forsyth 788 +10 15 Bibb 730 +6 38 Tift 695 +9 25 Carroll 673 +4 39 Bartow 671 +12 42 Habersham 662 +3 35 Coweta 643 +9 15	Chatham	1,095	+7	37
Douglas 878 +14 36 Richmond 852 +30 48 Forsyth 788 +10 15 Bibb 730 +6 38 Tift 695 +9 25 Carroll 673 +4 39 Bartow 671 +12 42 Habersham 662 +3 35 Coweta 643 +9 15	Whitfield	1,001	+25	10
Richmond 852 +30 48 Forsyth 788 +10 15 Bibb 730 +6 38 Tift 695 +9 25 Carroll 673 +4 39 Bartow 671 +12 42 Habersham 662 +3 35 Coweta 643 +9 15	Colquitt	907	+12	18
Forsyth 788 +10 15 Bibb 730 +6 38 Tift 695 +9 25 Carroll 673 +4 39 Bartow 671 +12 42 Habersham 662 +3 35 Coweta 643 +9 15	Douglas	878	+14	36
Bibb 730 +6 38 Tift 695 +9 25 Carroll 673 +4 39 Bartow 671 +12 42 Habersham 662 +3 35 Coweta 643 +9 15	Richmond	852	+30	48
Tift 695 +9 25 Carroll 673 +4 39 Bartow 671 +12 42 Habersham 662 +3 35 Coweta 643 +9 15	Forsyth	788	+10	15
Carroll 673 +4 39 Bartow 671 +12 42 Habersham 662 +3 35 Coweta 643 +9 15	Bibb	730	+6	38
Bartow 671 +12 42 Habersham 662 +3 35 Coweta 643 +9 15	Tift	695	+9	25
Habersham 662 +3 35 Coweta 643 +9 15	Carroll	673	+4	39
Coweta 643 +9 15	Bartow	671	+12	42
	Habersham	662	+3	35
Unknown 2,379 2	Coweta	643	+9	15
·	Unknown	2,379		2

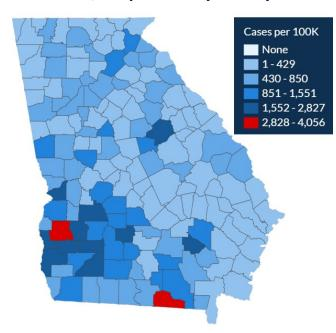
Based on patient county of residence when known *Change in cases from last report

Number in red indicates increase in cases

Cumulative Cases

	Positives	Fatalities
Georgia	77,210	2,778
U.S.	2,534,981	125,709
World	10,055,037	499,967

COVID-19 Confirmed Case Rate per 100,000 persons by County



^{*}Current Confirmed COVID-19 Hospitalizations: 1,236

Hot Topic

GEMA/HS Preparing COVID-19 Alternate Care Facility in Milledgeville

The Office of Governor Brian P. Kemp announced the Georgia Emergency Management and Homeland Security Agency is preparing a COVID-19 alternate care facility for non-critical patients in Milledgeville.

The 80-bed site will be housed at the National Guard Youth Challenge Academy facility located at 451 Baland Road, and staffed with contract medical personnel from PAE Staffing – the same company used to staff the alternate care facility at the Georgia World Congress Center. The facility is expected to be completed in early July.

Fatality Statistics			
Average Age	73.8 years old		
Age Range	17 to 90+ years old		
Male	1,429		
Female	1,347		
Unknown	2		

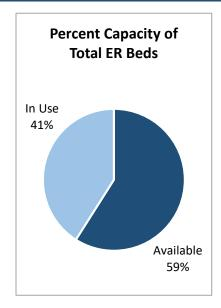
References

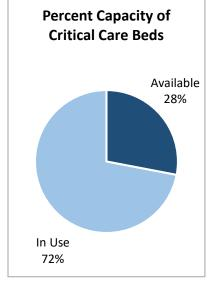
www.DoINeedaCOVID19Test.com www.dph.georgia.gov www.gema.ga.gov www.cdc.gov www.coronavirus.gov


COVID-19 Hotline

^{***}Does not include persons under investigation for COVID-19

*** Pulled from DPH's 2:50 p.m. Status Report







Adult Ventilator Statistics			
Capacity	2,808		
In Use	838 (30%)		
Availability	1,970 (70%)		

	ER Beds		ER Beds Critical Care Beds		Beds	General Inpatient Beds			
	Сар	Use	Avail	Сар	Use	Avail	Сар	Use	Avail
Region A	133	39	94	46	27	19	464	192	272
Region B	185	106	79	147	77	70	762	508	254
Region C	224	85	139	174	102	72	838	676	162
Region D	1,007	473	534	1,183	883	300	4,655	3,423	1,232
Region E	142	34	108	70	52	18	633	468	165
Region F	304	156	148	230	196	34	1,500	1,167	333
Region G	231	81	150	190	128	62	1,291	934	357
Region H	89	21	68	40	31	9	264	132	132
Region I	142	69	73	105	82	23	812	554	258
Region J	326	124	202	211	178	33	1,025	727	298
Region K	161	42	119	151	79	72	794	515	279
Region L	108	27	81	76	56	20	516	302	214
Region M	84	43	41	74	36	38	325	241	84
Region N	251	104	147	209	168	41	1,254	999	255
TOTALS	3,387	1,404	1,983	2,906	2,095	811	15,133	10,838	4,295





Published June 29, 2020 3:31 pm

Changes are in RED

Situation Report #105

Most Impacted Counties

	•		
Counties	Cases	*Change	Fatalities
Gwinnett	7,755	+70	170
Fulton	6,648	+38	312
DeKalb	5,469	+21	171
Cobb	4,630	+23	240
Hall	3,138	+21	59
Clayton	1,888	+4	79
Dougherty	1,887	+4	154
Muscogee	1,536	+16	43
Troup	1,336	+1	31
Cherokee	1,283	+30	44
Lowndes	1,150	+14	9
Henry	1,141	0	33
Chatham	1,140	+45	37
Whitfield	1,055	+54	10
Colquitt	911	+4	18
Richmond	896	+44	48
Douglas	879	+1	36
Forsyth	792	+4	15
Bibb	775	+45	38
Tift	721	+26	26
Carroll	678	+5	39
Bartow	677	+6	42
Habersham	666	+4	35
Coweta	647	+4	15
Unknown	3,621		2

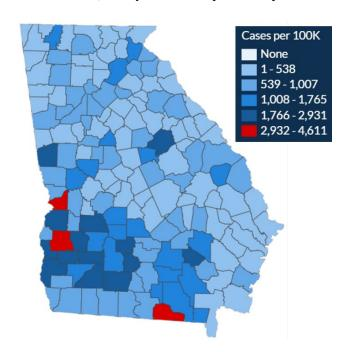
Based on patient county of residence when known *Change in cases from last report

Number in red indicates increase in cases

Cumulative Cases

	Positives	Fatalities
Georgia	79,417	2,784
U.S.	2,564,163	125,928
World	10,199,798	502,947

COVID-19 Confirmed Case Rate per 100,000 persons by County



^{*}Current Confirmed COVID-19 Hospitalizations: 1,359

Hot Topic

GEMA/HS Preparing COVID-19 Alternate Care Facility in Milledgeville

The Office of Governor Brian P. Kemp announced the Georgia Emergency Management and Homeland Security Agency is preparing a COVID-19 alternate care facility for non-critical patients in Milledgeville.

The 80-bed site will be housed at the National Guard Youth Challenge Academy facility located at 451 Baland Road, and staffed with contract medical personnel from PAE Staffing – the same company used to staff the alternate care facility at the Georgia World Congress Center. The facility is expected to be completed in early July.

Fatality Statistics			
Average Age	73.8 years old		
Age Range	17 to 90+ years old		
Male	1,429		
Female	1,353		
Unknown	2		

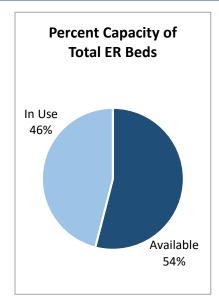
References

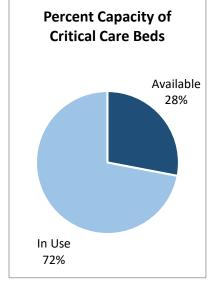
www.DoINeedaCOVID19Test.com www.dph.georgia.gov www.gema.ga.gov www.cdc.gov www.coronavirus.gov

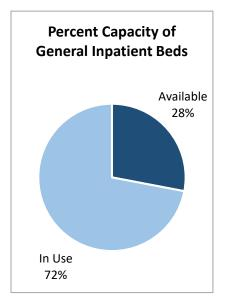
COVID-19 Hotline

^{**}Does not include persons under investigation for COVID-19

*** Pulled from DPH's 2:50 p.m. Status Report







Adult Ventilator Statistics			
Capacity	2,808		
In Use	868 (31%)		
Availability	1,940 (69%)		

	ER Beds		ER Beds Critical Care Beds		Beds	General Inpatient Beds			
	Сар	Use	Avail	Сар	Use	Avail	Сар	Use	Avail
Region A	133	44	89	46	33	13	464	192	272
Region B	185	47	138	147	84	63	762	515	247
Region C	224	109	115	174	100	74	838	685	153
Region D	1,007	519	488	1,183	867	316	4,656	3,393	1,263
Region E	142	43	99	70	57	13	633	472	161
Region F	304	156	148	230	192	38	1,500	1,196	304
Region G	231	117	114	190	118	72	1,291	943	348
Region H	89	43	46	39	29	10	278	156	122
Region I	142	65	77	105	89	16	812	536	276
Region J	326	152	174	211	170	41	1,025	726	299
Region K	161	54	107	151	71	80	794	522	272
Region L	108	33	75	76	63	13	516	312	204
Region M	84	51	33	60	34	26	325	215	110
Region N	251	132	119	209	178	31	1,254	1,010	244
TOTALS	3,387	1,565	1,822	2,891	2,085	806	15,148	10,873	4,275





Published June 30, 2020 4:50 pm

Changes are in RED

Situation Report #106

Most Impacted Counties

Counties	Cases	*Change	Fatalities
Gwinnett	8,082	+327	170
Fulton	6,965	+317	312
DeKalb	5,841	+372	173
Cobb	4,877	+247	243
Hall	3,187	+49	60
Clayton	1,939	+51	79
Dougherty	1,903	+16	154
Muscogee	1,679	+143	47
Troup	1,398	+62	32
Chatham	1,321	+181	37
Cherokee	1,315	+32	43
Henry	1,203	+62	33
Lowndes	1,199	+49	11
Whitfield	1,101	+46	10
Richmond	952	+56	48
Colquitt	951	+40	18
Douglas	917	+38	36
Bibb	848	+73	39
Forsyth	828	+36	15
Glynn	788	+241	6
Tift	750	+29	26
Carroll	704	+26	39
Bartow	688	+11	42
Habersham	678	+12	35
Unknown	2,699		2

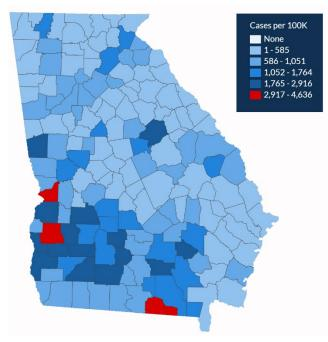
Based on patient county of residence when known *Change in cases from last report

Number in red indicates increase in cases

Cumulative Cases

	Positives	Fatalities
Georgia	81,291	2,805
U.S.	2,618,480	126,628
World	10,375,897	507,779

COVID-19 Confirmed Case Rate per 100,000 persons by County



^{*}Current Confirmed COVID-19 Hospitalizations: 1,459

Hot Topic

GEMA/HS Releasing Three Million Cloth Face Coverings to Counties, Department of Education

The Office of Governor Brian P. Kemp announced the Georgia Emergency Management and Homeland Security Agency is releasing a total of three million cloth face coverings in July, to the Georgia Department of Education and 39 county emergency management agencies across the state.

The cloth face coverings are washable and reusable, and will help protect citizens, teachers and students as they prepare to return to school and work in the coming months.

Fatality Statistics			
Average Age	73.8 years old		
Age Range	17 to 90+ years old		
Male	1,438		
Female	1,365		
Unknown	2		

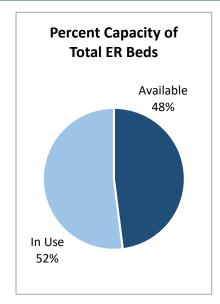
References

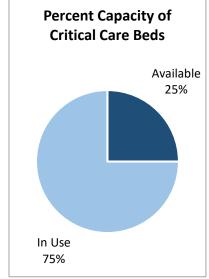
www.DolNeedaCOVID19Test.com www.dph.georgia.gov www.gema.ga.gov www.cdc.gov www.coronavirus.gov

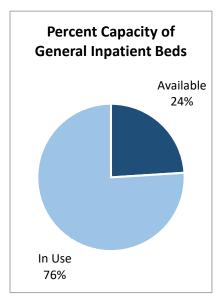
COVID-19 Hotline

^{***}Does not include persons under investigation for COVID-19

*** Pulled from DPH's 2:50 p.m. Status Report







Adult Ventilator Statistics			
Capacity	2,808		
In Use	908 (32%)		
Availability	1,900 (68%)		

	ER Beds			Critic	Critical Care Beds			General Inpatient Beds		
	Сар	Use	Avail	Сар	Use	Avail	Сар	Use	Avail	
Region A	133	38	95	46	34	12	464	190	274	
Region B	185	171	14	147	87	60	762	506	256	
Region C	224	118	106	174	102	72	838	700	138	
Region D	1,007	583	424	1,182	902	280	4,661	3,701	960	
Region E	142	55	87	70	57	13	633	492	141	
Region F	304	150	154	230	193	37	1,498	1,269	229	
Region G	231	122	109	190	136	54	1,291	1,001	290	
Region H	89	33	56	40	35	5	280	170	110	
Region I	142	72	70	105	85	20	812	539	273	
Region J	326	157	169	211	176	35	1,025	787	238	
Region K	161	47	114	136	78	58	756	547	209	
Region L	108	43	65	76	60	16	516	356	160	
Region M	84	51	33	60	35	25	325	239	86	
Region N	251	109	142	203	181	22	1,275	1,059	216	
TOTALS	3,387	1,749	1,638	2,870	2,161	709	15,136	11,556	3,580	





Published July 1, 2020 3:37 pm

Changes are in RED

Situation Report #107

Most Impacted Counties

	•		
Counties	Cases	*Change	Fatalities
Gwinnett	8,362	+280	173
Fulton	7,277	+312	314
DeKalb	5,959	+118	173
Cobb	5,081	+204	245
Hall	3,252	+65	60
Clayton	2,002	+63	79
Dougherty	1,914	+11	155
Muscogee	1,741	+62	49
Troup	1,464	+66	34
Chatham	1,379	+58	37
Cherokee	1,348	+33	43
Henry	1,243	+40	33
Lowndes	1,237	+38	12
Whitfield	1,152	+51	10
Richmond	1,012	+60	49
Colquitt	992	+41	18
Douglas	971	+54	36
Bibb	922	+74	40
Forsyth	851	+23	15
Glynn	839	+51	6
Tift	754	+4	26
Carroll	730	+26	39
Bartow	714	+26	42
Habersham	699	+21	35
Unknown	2,395		2

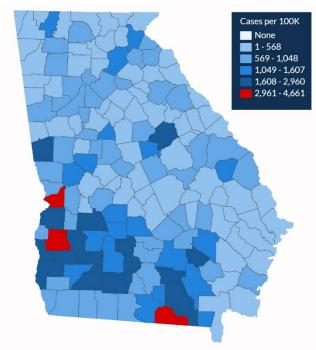
Based on patient county of residence when known *Change in cases from last report

Number in red indicates increase in cases

Cumulative Cases

	Positives	Fatalities
Georgia	84,237	2,827
U.S.	2,658,324	127,681
World	10,538,577	512,689

COVID-19 Confirmed Case Rate per 100,000 persons by County



^{*}Current Confirmed COVID-19 Hospitalizations: 1,570

Hot Topic

GEMA/HS Releasing Three Million Cloth Face Coverings to Counties, Department of Education

The Office of Governor Brian P. Kemp announced the Georgia Emergency Management and Homeland Security Agency is releasing a total of three million cloth face coverings in July, to the Georgia Department of Education and 39 county emergency management agencies across the state.

The cloth face coverings are washable and reusable, and will help protect citizens, teachers and students as they prepare to return to school and work in the coming months.

Fatality Statistics Average Age 73.9 years old Age Range 17 to 90+ years old Male 1,448 Female 1,375		
Average Age	73.9 years old	
Age Range	17 to 90+ years old	
Male	1,448	
Female	1,375	
Unknown	4	

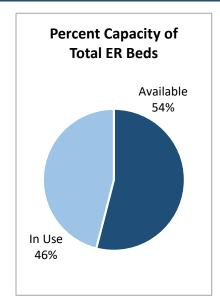
References

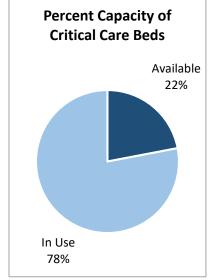
www.DoINeedaCOVID19Test.com www.dph.georgia.gov www.gema.ga.gov www.cdc.gov www.coronavirus.gov

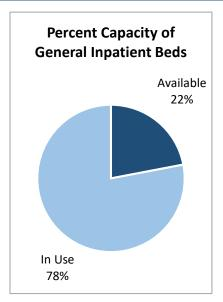
COVID-19 Hotline

^{***}Does not include persons under investigation for COVID-19

*** Pulled from DPH's 2:57 p.m. Status Report







Adult Ventilator Statistics					
Capacity	2,808				
In Use	894 (32%)				
Availability	1,914 (68%)				

	ER Beds			Critic	Critical Care Beds			General Inpatient Beds		
	Сар	Use	Avail	Сар	Use	Avail	Сар	Use	Avail	
Region A	133	29	104	46	29	17	464	195	269	
Region B	185	106	79	147	94	53	759	525	234	
Region C	224	114	110	174	106	68	838	703	135	
Region D	1,007	528	479	1,185	948	237	4,661	3,815	846	
Region E	142	54	88	70	60	10	632	501	131	
Region F	304	161	143	230	194	36	1,499	1,314	185	
Region G	231	102	129	190	145	45	1,291	1,001	290	
Region H	89	34	55	40	36	4	281	169	112	
Region I	142	65	77	105	86	19	812	543	269	
Region J	326	153	173	211	185	26	1,025	766	259	
Region K	161	40	121	136	75	61	756	525	231	
Region L	108	42	66	76	60	16	516	374	142	
Region M	84	48	36	60	31	29	325	257	68	
Region N	251	95	156	211	188	23	1,275	1,076	199	
TOTALS	3,387	1,571	1,816	2,881	2,237	644	15,134	11,764	3,370	





Published July 2, 2020 3:30 pm

Changes are in RED

Situation Report #108

Most Impacted Counties

•		
Cases	*Change	Fatalities
8,619	+257	173
7,527	+250	314
6,172	+213	173
5,301	+220	245
3,310	+58	60
2,076	+74	79
1,922	+8	155
1,833	+92	50
1,516	+52	35
1,505	+126	37
1,368	+20	44
1,285	+42	33
1,263	+26	12
1,181	+29	10
1,041	+29	53
1,021	+50	36
1,016	+24	18
972	+133	6
969	+47	41
871	+20	15
767	+13	26
741	+11	40
727	+13	42
708	+24	16
2,764		2
	8,619 7,527 6,172 5,301 3,310 2,076 1,922 1,833 1,516 1,505 1,368 1,285 1,263 1,181 1,041 1,021 1,016 972 969 871 767 741 727 708	8,619 +257 7,527 +250 6,172 +213 5,301 +220 3,310 +58 2,076 +74 1,922 +8 1,833 +92 1,516 +52 1,505 +126 1,368 +20 1,285 +42 1,263 +26 1,181 +29 1,041 +29 1,021 +50 1,016 +24 972 +133 969 +47 871 +20 767 +13 741 +11 727 +13 708 +24

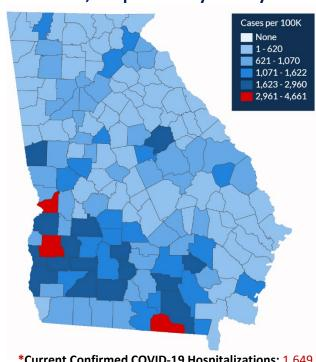
Based on patient county of residence when known *Change in cases from last report

Number in red indicates increase in cases

Cumulative Cases

	Positives	Fatalities
Georgia	87,709	2,849
U.S.	2,715,124	128,439
World	10,763,604	517,667

COVID-19 Confirmed Case Rate per 100,000 persons by County



^{*}Current Confirmed COVID-19 Hospitalizations: 1,649

Hot Topic

GEMA/HS Releasing Three Million Cloth Face Coverings to Counties, Department of Education

The Office of Governor Brian P. Kemp announced the Georgia Emergency Management and Homeland Security Agency is releasing a total of three million cloth face coverings in July, to the Georgia Department of Education and 39 county emergency management agencies across the state.

The cloth face coverings are washable and reusable, and will help protect citizens, teachers and students as they prepare to return to school and work in the coming months.

Fatality Statistics				
Average Age	73.9 years old			
Age Range	17 to 90+ years old			
Male	1,455			
Female	1,391			
Unknown	3			

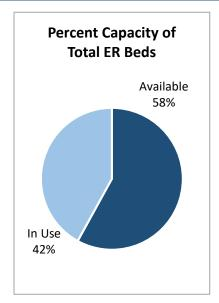
References

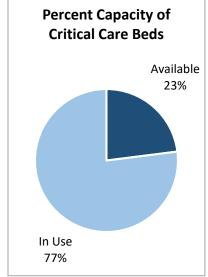
www.DoINeedaCOVID19Test.com www.dph.georgia.gov www.gema.ga.gov www.cdc.gov www.coronavirus.gov

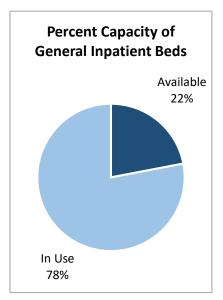
COVID-19 Hotline

(844) 442-2681

^{**}Does not include persons under investigation for COVID-19 *** Pulled from DPH's 2:57 p.m. Status Report







Adult Ventilator Statistics					
Capacity	2,807				
In Use	922 (33%)				
Availability	1,885 (67%)				

	ا	ER Beds		Critic	al Care E	Beds	Genera	ıl Inpatien	t Beds
	Сар	Use	Avail	Сар	Use	Avail	Сар	Use	Avail
Region A	133	29	104	46	29	17	464	190	274
Region B	185	49	136	147	96	51	759	557	202
Region C	224	98	126	174	108	66	838	733	105
Region D	1,007	565	442	1,185	952	233	4,661	3,809	852
Region E	142	35	107	70	51	19	632	520	112
Region F	304	132	172	230	196	34	1,498	1,293	205
Region G	231	83	148	190	139	51	1,291	1,010	281
Region H	89	19	70	40	33	7	282	176	106
Region I	142	64	78	105	88	17	812	549	263
Region J	326	146	180	211	182	29	1,025	747	278
Region K	161	40	121	136	71	65	756	545	211
Region L	108	43	65	76	60	16	516	371	145
Region M	84	43	41	60	35	25	325	232	93
Region N	251	88	163	206	179	27	1,284	1,066	218
TOTALS	3,387	1,434	1,953	2,876	2,219	657	15,143	11,798	3,345





Published July 6, 2020 3:36 pm

Changes are in RED

Situation Report #109

Most Impacted Counties

•		
Cases	*Change	Fatalities
9,787	+1,168	174
8,883	+1,356	316
7,050	+878	173
5,857	+556	246
3,419	+109	63
2,376	+300	80
2,166	+333	52
2,001	+79	155
1,917	+412	38
1,627	+111	35
1,491	+123	44
1,485	+222	12
1,460	+175	33
1,366	+185	14
1,300	+259	57
1,237	+268	41
1,221	+249	6
1,137	+116	37
1,108	+92	18
959	+88	15
864	+123	40
849	+82	26
788	+61	42
787	+79	16
1,237		2
	9,787 8,883 7,050 5,857 3,419 2,376 2,166 2,001 1,917 1,627 1,491 1,485 1,460 1,366 1,300 1,237 1,221 1,137 1,108 959 864 849 788 787	9,787 +1,168 8,883 +1,356 7,050 +878 5,857 +556 3,419 +109 2,376 +300 2,166 +333 2,001 +79 1,917 +412 1,627 +111 1,491 +123 1,485 +222 1,460 +175 1,366 +185 1,300 +259 1,237 +268 1,221 +249 1,137 +116 1,108 +92 959 +88 864 +123 849 +82 788 +61 787 +79

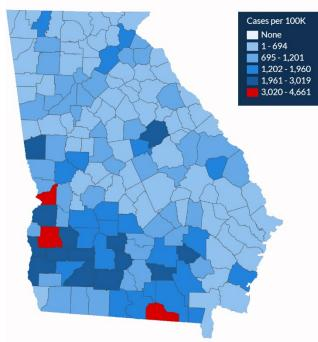
Based on patient county of residence when known *Change in cases from last report

Number in red indicates increase in cases

Cumulative Cases

	Positives	Fatalities
Georgia	97,064	2,878
U.S.	2,910,023	130,090
World	11,516,782	535,453

COVID-19 Confirmed Case Rate per 100,000 persons by County



^{*}Current Confirmed COVID-19 Hospitalizations: 1,962

Hot Topic

All Georgians Eligible for Free COVID-19 Testing

All Georgians are eligible for free COVID-19 testing, regardless of whether or not symptoms are present.

Individuals seeking to be tested must make an appointment by contacting their local Health Department or healthcare provider. A list of Direct Patient Lines for local Health Departments can be found on the Georgia Department of Public Health homepage, and a list of testing site locations can be found at the link below.

https://dph.georgia.gov/locations/covid-19-testing-site.

Fatality Statistics				
Average Age	73.8 years old			
Age Range	17 to 90+ years old			
Male	1,475			
Female	1,400			
Unknown	3			

References

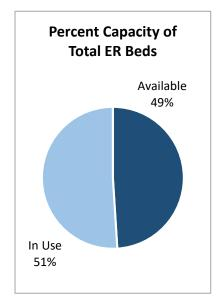
www.DolNeedaCOVID19Test.com www.dph.georgia.gov www.gema.ga.gov www.cdc.gov www.coronavirus.gov

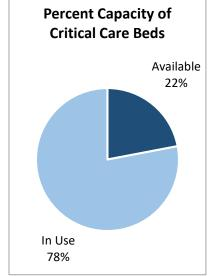
COVID-19 Hotline

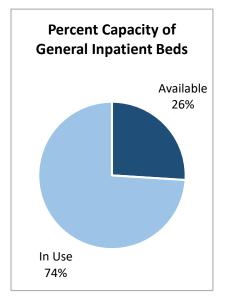
(844) 442-2681

^{***}Does not include persons under investigation for COVID-19

*** Pulled from DPH's 2:50 p.m. Status Report

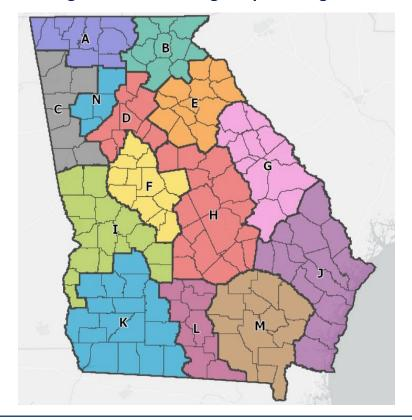






Adult Ventilator Statistics				
Capacity	2,812			
In Use	950 (34%)			
Availability	1,862 (66%)			

	ا	ER Beds		Critic	al Care E	Beds	Genera	l Inpatien	t Beds
	Сар	Use	Avail	Сар	Use	Avail	Сар	Use	Avail
Region A	133	46	87	46	26	20	464	237	227
Region B	185	34	151	147	103	44	761	599	162
Region C	224	128	96	174	117	57	838	673	165
Region D	1,007	630	377	1,188	918	270	4,668	3,534	1,134
Region E	142	45	97	70	56	14	633	481	152
Region F	304	219	85	230	189	41	1,501	1,213	288
Region G	231	118	113	190	161	29	1,291	935	356
Region H	89	36	53	40	36	4	280	166	114
Region I	142	76	66	97	81	16	789	513	276
Region J	326	144	182	211	191	20	1,025	735	290
Region K	161	38	123	136	66	70	757	493	264
Region L	108	52	56	73	57	16	516	317	199
Region M	84	28	56	60	35	25	325	227	98
Region N	251	117	134	201	185	16	1,249	987	262
TOTALS	3,387	1,711	1,676	2,863	2,221	642	15,097	11,110	3,987





Published July 7, 2020 3:42 pm

Changes are in RED

Situation Report #110

Most Impacted Counties

Counties	Cases	*Change	Fatalities
Gwinnett	9,972	+185	174
Fulton	9,066	+183	316
DeKalb	7,158	+108	173
Cobb	6,082	+225	247
Hall	3,475	+56	62
Clayton	2,439	+63	81
Muscogee	2,206	+40	54
Dougherty	2,030	+29	155
Chatham	1,985	+68	38
Lowndes	1,659	+174	14
Troup	1,650	+23	36
Cherokee	1,551	+60	45
Henry	1,514	+54	33
Whitfield	1,464	+98	15
Bibb	1,346	+109	41
Richmond	1,340	+40	57
Glynn	1,231	+10	6
Douglas	1,179	+42	37
Colquitt	1,149	+41	19
Forsyth	1,006	+47	15
Tift	892	+43	26
Carroll	881	+17	40
Houston	840	+89	28
Bartow	807	+19	42
Unknown	1,180		2

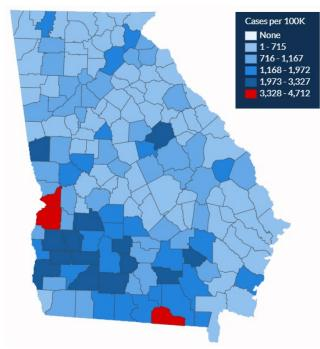
Based on patient county of residence when known *Change in cases from last report

Number in red indicates increase in cases

Cumulative Cases

	Positives	Fatalities
Georgia	100,470	2,899
U.S.	2,963,244	130,813
World	11,691,068	540,062

COVID-19 Confirmed Case Rate per 100,000 persons by County



*Current Confirmed COVID-19 Hospitalizations: 2,096

Hot Topic

Gov. Kemp Launches "Safety Promise"
Campaign to Urge Georgians to Heed Public
Health Guidance

Governor Brian Kemp introduced the Georgia Safety Promise, a safety campaign to remind Georgia businesses and the public of the importance of following COVID-19 safety guidelines, by agreeing to simple - yet critical - measures that help protect Georgians from COVID-19, minimize spread of the virus, and keep Georgia open for business.

Participating Georgia businesses will receive a full digital toolkit of resources to share their commitment, including social media posts, signage for their business, and more.

To learn more about the Georgia Safety Promise, visit www.GeorgiaSafetyPromise.com.

Fatality Statistics			
Average Age	73.8 years old		
Age Range	17 to 90+ years old		
Male	1,487		
Female	1,409		
Unknown	3		

References

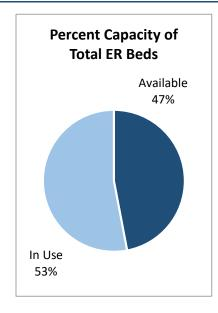
www.DolNeedaCOVID19Test.com www.dph.georgia.gov www.gema.ga.gov www.cdc.gov www.coronavirus.gov

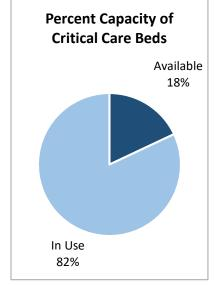
COVID-19 Hotline

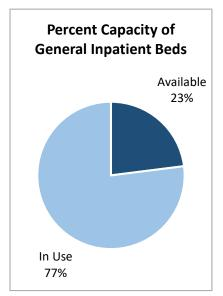
(844) 442-2681

^{***}Does not include persons under investigation for COVID-19

*** Pulled from DPH's 2:50 p.m. Status Report







Adult Ventilat	Adult Ventilator Statistics			
Capacity	2,800			
In Use	989 (35%)			
Availability	1,811 (65%)			

	ER Beds		Critic	Critical Care Beds		General Inpatient Beds			
	Сар	Use	Avail	Сар	Use	Avail	Сар	Use	Avail
Region A	133	30	103	46	28	18	464	255	209
Region B	185	47	138	147	125	22	770	213	557
Region C	224	131	93	174	132	42	838	732	106
Region D	1,007	671	336	1,178	971	207	4,671	3,831	840
Region E	142	41	101	70	66	4	633	501	132
Region F	304	214	90	230	209	21	1,501	1,321	190
Region G	231	113	118	190	137	53	1,291	1,014	277
Region H	89	24	61	40	36	4	275	166	111
Region I	142	78	64	97	90	7	789	573	213
Region J	326	149	177	211	190	21	1,025	815	210
Region K	161	65	96	136	75	61	756	539	217
Region L	108	51	57	73	65	8	516	367	149
Region M	84	41	43	60	35	25	325	253	72
Region N	251	141	110	206	195	11	1,287	1,035	252
TOTALS	3,387	1,796	1,587	2,858	2,354	504	15,141	11,615	3,525





Published July 8, 2020 3:42 pm

Changes are in RED

Situation Report #111

Most Impacted Counties

	•		
Counties	Cases	*Change	Fatalities
Gwinnett	10,237	+265	175
Fulton	9,358	+292	319
DeKalb	7,362	+204	175
Cobb	6,255	+173	248
Hall	3,573	+98	63
Clayton	2,517	+78	81
Muscogee	2,344	+138	55
Chatham	2,068	+83	38
Dougherty	2,036	+6	155
Lowndes	1,698	+39	14
Troup	1,678	+28	36
Cherokee	1,593	+42	46
Henry	1,568	+54	33
Whitfield	1,520	+56	15
Bibb	1,482	+136	41
Richmond	1,387	+47	58
Glynn	1,322	+91	8
Douglas	1,230	+51	37
Colquitt	1,180	+31	19
Forsyth	1,042	+36	15
Carroll	916	+35	40
Tift	903	+11	26
Houston	854	+14	28
Bartow	844	+37	42
Unknown	1,159		2

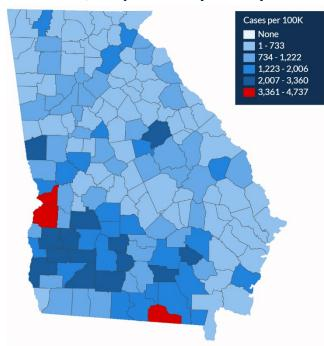
Based on patient county of residence when known *Change in cases from last report

Number in red indicates increase in cases

Cumulative Cases

	Positives	Fatalities
Georgia	103,890	2,922
U.S.	3,022,899	131,857
World	11,900,855	545,728

COVID-19 Confirmed Case Rate per 100,000 persons by County



*Current Confirmed COVID-19 Hospitalizations: 2,215

Hot Topic

Gov. Kemp Launches "Safety Promise" Campaign to Urge Georgians to Heed Public Health Guidance

Governor Brian Kemp introduced the Georgia Safety Promise, a safety campaign to remind Georgia businesses and the public of the importance of following COVID-19 safety guidelines, by agreeing to simple - yet critical - measures that help protect Georgians from COVID-19, minimize spread of the virus, and keep Georgia open for business.

Participating Georgia businesses will receive a full digital toolkit of resources to share their commitment, including social media posts, signage for their business, and more.

To learn more about the Georgia Safety Promise, visit www.GeorgiaSafetyPromise.com.

Fatality Statistics			
Average Age	73.8 years old		
Age Range	14 to 90+ years old		
Male	1,503		
Female	1,416		
Unknown	3		

References

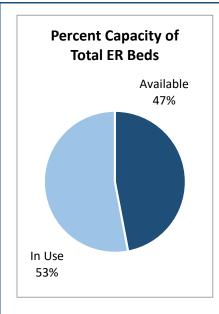
www.DolNeedaCOVID19Test.com www.dph.georgia.gov www.gema.ga.gov www.cdc.gov www.coronavirus.gov

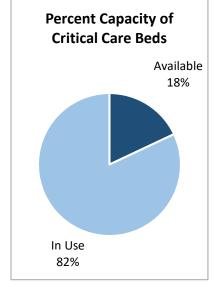
COVID-19 Hotline

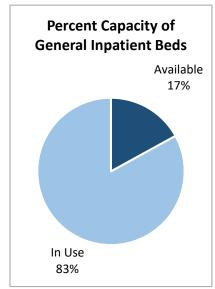
(844) 442-2681

^{***}Does not include persons under investigation for COVID-19

*** Pulled from DPH's 2:54 p.m. Status Report







Adult Ventilat	tor Statistics
Capacity	2,806
In Use	1,013 (36%)
Availability	1,793 (64%)

	ER Beds		Critic	Critical Care Beds		General Inpatient Beds			
	Сар	Use	Avail	Сар	Use	Avail	Сар	Use	Avail
Region A	133	31	102	46	30	16	464	236	228
Region B	185	31	154	137	107	30	776	665	111
Region C	224	137	87	174	130	44	838	758	80
Region D	1,007	740	267	1,180	962	218	4,722	4,019	703
Region E	142	49	93	70	67	3	632	520	112
Region F	304	142	162	228	201	27	1,475	1,369	106
Region G	231	131	100	190	155	35	1,291	1,007	284
Region H	89	35	54	40	35	5	279	176	103
Region I	142	72	70	102	93	9	660	572	88
Region J	326	127	199	211	189	22	1,025	839	186
Region K	161	66	95	136	77	59	756	548	208
Region L	108	38	70	73	69	4	516	363	153
Region M	84	43	41	60	36	24	325	258	67
Region N	251	140	111	211	199	12	1,282	1,092	190
TOTALS	3,387	1,782	1,605	2,858	2,350	508	15,041	12,422	2,619





Published July 9, 2020 3:43 pm

Changes are in RED

Situation Report #112

Most Impacted Counties

Counties Cases *Change Fatalities Gwinnett 10,415 +178 175 Fulton 9,586 +228 319 DeKalb 7,472 +110 175 Cobb 6,369 +114 248 Hall 3,620 +47 63 Clayton 2,580 +63 81 Muscogee 2,438 +94 55 Chatham 2,117 +49 38 Dougherty 2,042 +6 155 Lowndes 1,743 +45 14 Troup 1,698 +20 38 Cherokee 1,621 +28 46 Henry 1,611 +43 33 Whitfield 1,610 +90 15 Bibb 1,564 +82 41 Richmond 1,448 +61 59 Glynn 1,332 +10 9 Douglas 1,259 +29 <t< th=""><th></th><th></th><th></th><th></th></t<>				
Fulton 9,586 +228 319 DeKalb 7,472 +110 175 Cobb 6,369 +114 248 Hall 3,620 +47 63 Clayton 2,580 +63 81 Muscogee 2,438 +94 55 Chatham 2,117 +49 38 Dougherty 2,042 +6 155 Lowndes 1,743 +45 14 Troup 1,698 +20 38 Cherokee 1,621 +28 46 Henry 1,611 +43 33 Whitfield 1,610 +90 15 Bibb 1,564 +82 41 Richmond 1,448 +61 59 Glynn 1,332 +10 9 Douglas 1,259 +29 37 Colquitt 1,189 +9 19 Forsyth 1,057 +15 15 Carroll 946 +30 40 Tift 92	Counties	Cases	*Change	Fatalities
DeKalb 7,472 +110 175 Cobb 6,369 +114 248 Hall 3,620 +47 63 Clayton 2,580 +63 81 Muscogee 2,438 +94 55 Chatham 2,117 +49 38 Dougherty 2,042 +6 155 Lowndes 1,743 +45 14 Troup 1,698 +20 38 Cherokee 1,621 +28 46 Henry 1,611 +43 33 Whitfield 1,610 +90 15 Bibb 1,564 +82 41 Richmond 1,448 +61 59 Glynn 1,332 +10 9 Douglas 1,259 +29 37 Colquitt 1,189 +9 19 Forsyth 1,057 +15 15 Carroll 946 +30 40 Tift 924 +21 26 Houston 871 </td <td>Gwinnett</td> <td>10,415</td> <td>+178</td> <td>175</td>	Gwinnett	10,415	+178	175
Cobb 6,369 +114 248 Hall 3,620 +47 63 Clayton 2,580 +63 81 Muscogee 2,438 +94 55 Chatham 2,117 +49 38 Dougherty 2,042 +6 155 Lowndes 1,743 +45 14 Troup 1,698 +20 38 Cherokee 1,621 +28 46 Henry 1,611 +43 33 Whitfield 1,610 +90 15 Bibb 1,564 +82 41 Richmond 1,448 +61 59 Glynn 1,332 +10 9 Douglas 1,259 +29 37 Colquitt 1,189 +9 19 Forsyth 1,057 +15 15 Carroll 946 +30 40 Tift 924 +21 26 Houston 871 +17 29 Bartow 859	Fulton	9,586	+228	319
Hall 3,620 +47 63 Clayton 2,580 +63 81 Muscogee 2,438 +94 55 Chatham 2,117 +49 38 Dougherty 2,042 +6 155 Lowndes 1,743 +45 14 Troup 1,698 +20 38 Cherokee 1,621 +28 46 Henry 1,611 +43 33 Whitfield 1,610 +90 15 Bibb 1,564 +82 41 Richmond 1,448 +61 59 Glynn 1,332 +10 9 Douglas 1,259 +29 37 Colquitt 1,189 +9 19 Forsyth 1,057 +15 15 Carroll 946 +30 40 Tift 924 +21 26 Houston 871 +17 29 Bartow 859 +15 42	DeKalb	7,472	+110	175
Clayton 2,580 +63 81 Muscogee 2,438 +94 55 Chatham 2,117 +49 38 Dougherty 2,042 +6 155 Lowndes 1,743 +45 14 Troup 1,698 +20 38 Cherokee 1,621 +28 46 Henry 1,611 +43 33 Whitfield 1,610 +90 15 Bibb 1,564 +82 41 Richmond 1,448 +61 59 Glynn 1,332 +10 9 Douglas 1,259 +29 37 Colquitt 1,189 +9 19 Forsyth 1,057 +15 15 Carroll 946 +30 40 Tift 924 +21 26 Houston 871 +17 29 Bartow 859 +15 42	Cobb	6,369	+114	248
Muscogee 2,438 +94 55 Chatham 2,117 +49 38 Dougherty 2,042 +6 155 Lowndes 1,743 +45 14 Troup 1,698 +20 38 Cherokee 1,621 +28 46 Henry 1,611 +43 33 Whitfield 1,610 +90 15 Bibb 1,564 +82 41 Richmond 1,448 +61 59 Glynn 1,332 +10 9 Douglas 1,259 +29 37 Colquitt 1,189 +9 19 Forsyth 1,057 +15 15 Carroll 946 +30 40 Tift 924 +21 26 Houston 871 +17 29 Bartow 859 +15 42	Hall	3,620	+47	63
Chatham 2,117 +49 38 Dougherty 2,042 +6 155 Lowndes 1,743 +45 14 Troup 1,698 +20 38 Cherokee 1,621 +28 46 Henry 1,611 +43 33 Whitfield 1,610 +90 15 Bibb 1,564 +82 41 Richmond 1,448 +61 59 Glynn 1,332 +10 9 Douglas 1,259 +29 37 Colquitt 1,189 +9 19 Forsyth 1,057 +15 15 Carroll 946 +30 40 Tift 924 +21 26 Houston 871 +17 29 Bartow 859 +15 42	Clayton	2,580	+63	81
Dougherty 2,042 +6 155 Lowndes 1,743 +45 14 Troup 1,698 +20 38 Cherokee 1,621 +28 46 Henry 1,611 +43 33 Whitfield 1,610 +90 15 Bibb 1,564 +82 41 Richmond 1,448 +61 59 Glynn 1,332 +10 9 Douglas 1,259 +29 37 Colquitt 1,189 +9 19 Forsyth 1,057 +15 15 Carroll 946 +30 40 Tift 924 +21 26 Houston 871 +17 29 Bartow 859 +15 42	Muscogee	2,438	+94	55
Lowndes 1,743 +45 14 Troup 1,698 +20 38 Cherokee 1,621 +28 46 Henry 1,611 +43 33 Whitfield 1,610 +90 15 Bibb 1,564 +82 41 Richmond 1,448 +61 59 Glynn 1,332 +10 9 Douglas 1,259 +29 37 Colquitt 1,189 +9 19 Forsyth 1,057 +15 15 Carroll 946 +30 40 Tift 924 +21 26 Houston 871 +17 29 Bartow 859 +15 42	Chatham	2,117	+49	38
Troup 1,698 +20 38 Cherokee 1,621 +28 46 Henry 1,611 +43 33 Whitfield 1,610 +90 15 Bibb 1,564 +82 41 Richmond 1,448 +61 59 Glynn 1,332 +10 9 Douglas 1,259 +29 37 Colquitt 1,189 +9 19 Forsyth 1,057 +15 15 Carroll 946 +30 40 Tift 924 +21 26 Houston 871 +17 29 Bartow 859 +15 42	Dougherty	2,042	+6	155
Cherokee 1,621 +28 46 Henry 1,611 +43 33 Whitfield 1,610 +90 15 Bibb 1,564 +82 41 Richmond 1,448 +61 59 Glynn 1,332 +10 9 Douglas 1,259 +29 37 Colquitt 1,189 +9 19 Forsyth 1,057 +15 15 Carroll 946 +30 40 Tift 924 +21 26 Houston 871 +17 29 Bartow 859 +15 42	Lowndes	1,743	+45	14
Henry 1,611 +43 33 Whitfield 1,610 +90 15 Bibb 1,564 +82 41 Richmond 1,448 +61 59 Glynn 1,332 +10 9 Douglas 1,259 +29 37 Colquitt 1,189 +9 19 Forsyth 1,057 +15 15 Carroll 946 +30 40 Tift 924 +21 26 Houston 871 +17 29 Bartow 859 +15 42	Troup	1,698	+20	38
Whitfield 1,610 +90 15 Bibb 1,564 +82 41 Richmond 1,448 +61 59 Glynn 1,332 +10 9 Douglas 1,259 +29 37 Colquitt 1,189 +9 19 Forsyth 1,057 +15 15 Carroll 946 +30 40 Tift 924 +21 26 Houston 871 +17 29 Bartow 859 +15 42	Cherokee	1,621	+28	46
Bibb 1,564 +82 41 Richmond 1,448 +61 59 Glynn 1,332 +10 9 Douglas 1,259 +29 37 Colquitt 1,189 +9 19 Forsyth 1,057 +15 15 Carroll 946 +30 40 Tift 924 +21 26 Houston 871 +17 29 Bartow 859 +15 42	Henry	1,611	+43	33
Richmond 1,448 +61 59 Glynn 1,332 +10 9 Douglas 1,259 +29 37 Colquitt 1,189 +9 19 Forsyth 1,057 +15 15 Carroll 946 +30 40 Tift 924 +21 26 Houston 871 +17 29 Bartow 859 +15 42	Whitfield	1,610	+90	15
Glynn 1,332 +10 9 Douglas 1,259 +29 37 Colquitt 1,189 +9 19 Forsyth 1,057 +15 15 Carroll 946 +30 40 Tift 924 +21 26 Houston 871 +17 29 Bartow 859 +15 42	Bibb	1,564	+82	41
Douglas 1,259 +29 37 Colquitt 1,189 +9 19 Forsyth 1,057 +15 15 Carroll 946 +30 40 Tift 924 +21 26 Houston 871 +17 29 Bartow 859 +15 42	Richmond	1,448	+61	59
Colquitt 1,189 +9 19 Forsyth 1,057 +15 15 Carroll 946 +30 40 Tift 924 +21 26 Houston 871 +17 29 Bartow 859 +15 42	Glynn	1,332	+10	9
Forsyth 1,057 +15 15 Carroll 946 +30 40 Tift 924 +21 26 Houston 871 +17 29 Bartow 859 +15 42	Douglas	1,259	+29	37
Carroll 946 +30 40 Tift 924 +21 26 Houston 871 +17 29 Bartow 859 +15 42	Colquitt	1,189	+9	19
Tift 924 +21 26 Houston 871 +17 29 Bartow 859 +15 42	Forsyth	1,057	+15	15
Houston 871 +17 29 Bartow 859 +15 42	Carroll	946	+30	40
Bartow 859 +15 42	Tift	924	+21	26
	Houston	871	+17	29
Unknown 1,211 2	Bartow	859	+15	42
	Unknown	1,211		2

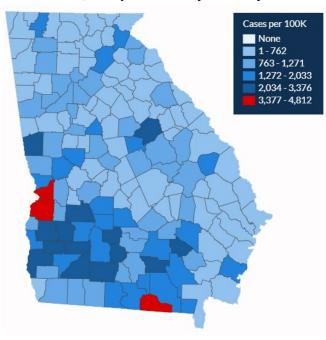
Based on patient county of residence when known *Change in cases from last report

Number in red indicates increase in cases

Cumulative Cases

	Positives	Fatalities
Georgia	106,727	2,930
U.S.	3,084,690	132,803
World	12,123,257	551,384

COVID-19 Confirmed Case Rate per 100,000 persons by County



^{*}Current Confirmed COVID-19 Hospitalizations: 2,322

Hot Topic

Age Range Change Explanation

Yesterday, the age range for deaths in Georgia on the Situation Report was listed as 14 to 90+ years old. Today, the age range is listed as 17 to 90+ years old. Prior to publishing the Situation Report yesterday, Georgia DPH confirmed that the 14-yearold who was added to the fatality number was a Non-Georgia resident who died in Georgia, therefore the death was included in our count. They added that the death was still under investigation in the person's state of residency, and that the count could change upon completion of the other state's investigation. The removal of the 14 year old impacted the age range for today, adjusting that number upward to 17. We will continue to be transparent in our reporting, and explain any adjustments to our reports as they are made.

Fatality Statistics			
Average Age	73.8 years old		
Age Range	17 to 90+ years old		
Male	1,508		
Female	1,419		
Unknown	3		

References

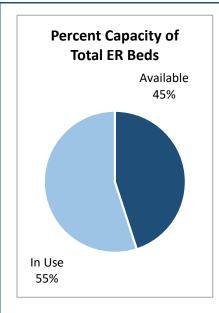
www.DolNeedaCOVID19Test.com www.dph.georgia.gov www.gema.ga.gov www.cdc.gov www.coronavirus.gov

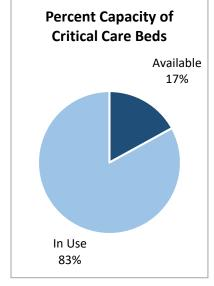
COVID-19 Hotline

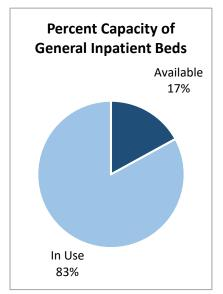
(844) 442-2681

^{***}Does not include persons under investigation for COVID-19

*** Pulled from DPH's 2:50 p.m. Status Report

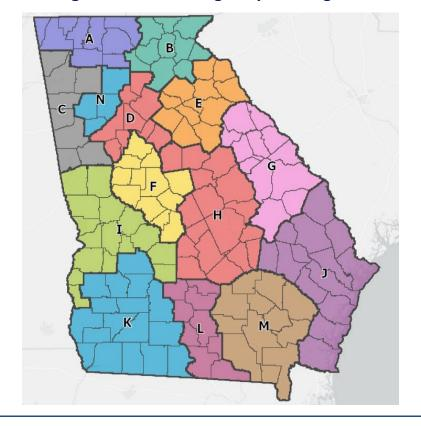






Adult Ventilat	tor Statistics
Capacity	2,808
In Use	983 (35%)
Availability	1,825 (65%)

	ER Beds		Critic	Critical Care Beds			General Inpatient Beds		
	Сар	Use	Avail	Сар	Use	Avail	Сар	Use	Avail
Region A	133	31	102	46	30	16	464	243	221
Region B	185	32	153	137	112	25	776	652	124
Region C	224	121	103	174	124	50	835	731	104
Region D	1,011	782	229	1,188	988	200	4,724	3,985	739
Region E	142	41	101	70	60	10	632	527	105
Region F	304	173	131	228	208	20	1,478	1,356	122
Region G	231	129	102	190	141	49	1,291	1,017	274
Region H	89	24	65	40	36	4	276	185	91
Region I	142	81	61	99	90	9	660	585	75
Region J	326	148	178	211	209	2	1,025	866	159
Region K	161	42	119	136	86	50	756	569	187
Region L	108	48	60	73	67	6	516	366	150
Region M	84	38	46	60	44	16	325	252	73
Region N	251	163	88	217	200	17	1,234	1,083	151
TOTALS	3,391	1,853	1,538	2,869	2,395	474	14,992	12,417	2,575





Published July 10, 2020 4:37 pm

Changes are in RED

Situation Report #113

Most Impacted Counties

Counties	Cases	*Change	Fatalities
Gwinnett	10,741	326	178
Fulton	10,021	435	321
DeKalb	7,973	501	177
Cobb	6,708	339	250
Hall	3,713	93	63
Clayton	2,708	128	81
Muscogee	2,628	190	55
Chatham	2,334	217	38
Dougherty	2,138	96	155
Lowndes	1,810	67	17
Troup	1,716	18	38
Whitfield	1,705	95	15
Henry	1,692	81	34
Cherokee	1,674	53	47
Bibb	1,622	58	41
Richmond	1,517	69	60
Glynn	1,487	155	9
Douglas	1,347	88	39
Colquitt	1,227	38	20
Forsyth	1,096	39	15
Carroll	1,008	62	40
Tift	950	26	28
Houston	938	67	30
Coffee	908	174	17
Unknown	1,363		1

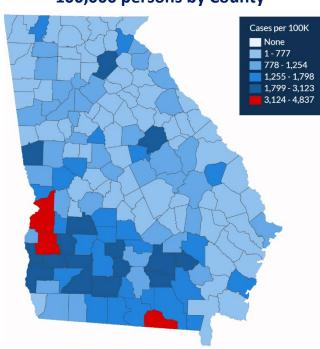
Based on patient county of residence when known *Change in cases from last report

Number in red indicates increase in cases

Cumulative Cases

	Positives	Fatalities
Georgia	111,211	2,965
U.S.	3,158,183	133,777
World	12,376,147	556,895

COVID-19 Confirmed Case Rate per 100,000 persons by County



*Current Confirmed COVID-19 Hospitalizations: 2,443

Hot Topic

COVID-19 Update

As Georgia continues to battle the spread of COVID-19, Governor Kemp and state officials are preparing for enhanced testing and hospital surge capacity to ensure the health and well-being of our citizens.

To address ongoing capacity needs, Governor Kemp and state officials will reactivate the Georgia World Congress Center (GWCC) utilizing state-owned assets – hospital beds, medical equipment, etc. – procured at the Governor's direction through the GEMA/HS earlier this year.

First, however, the state plans to leverage a new contract for enhanced bed capacity with a metro-Atlanta area hospital. More details will be provided in the coming days.


Fatality Statistics					
Average Age	73.7 years old				
Age Range	17 to 90+ years old				
Male	1,519				
Female	1,444				
Unknown	2				

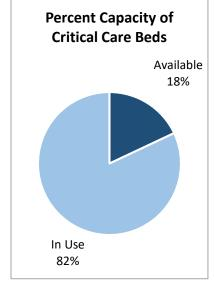
References

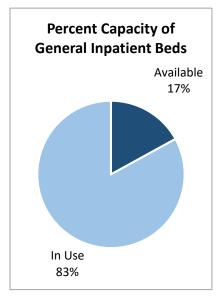
www.DolNeedaCOVID19Test.com www.dph.georgia.gov www.gema.ga.gov www.cdc.gov www.coronavirus.gov

^{***}Does not include persons under investigation for COVID-19

*** Pulled from DPH's 2:50 p.m. Status Report







Adult Ventilator Statistics						
Capacity	2,809					
In Use	990 (35%)					
Availability	1,819 (65%)					

	ا	ER Beds		Critical Care Beds		General Inpatient Bed		t Beds	
	Сар	Use	Avail	Сар	Use	Avail	Сар	Use	Avail
Region A	133	24	109	46	31	15	464	238	226
Region B	185	34	151	137	116	21	776	673	103
Region C	224	96	128	174	125	49	833	726	107
Region D	1,011	652	359	1,192	983	209	4,720	4,003	717
Region E	142	47	95	70	60	10	632	521	111
Region F	304	157	147	228	203	25	1,477	1,338	139
Region G	231	146	85	190	136	54	1,291	1,047	244
Region H	89	23	66	40	37	3	279	194	85
Region I	142	90	52	99	84	15	650	597	53
Region J	326	173	153	211	196	15	1,035	858	177
Region K	161	67	94	136	83	53	742	568	174
Region L	108	50	58	73	63	10	516	387	129
Region M	84	43	41	60	40	20	325	244	81
Region N	251	196	55	213	184	29	1,242	1,087	155
TOTALS	3,391	1,798	1,593	2,869	2,341	528	14,982	12,481	2,501





Published July 11, 2020 3:42 pm

Changes are in RED

Situation Report #114

Most Impacted Counties

Counties	Cases	*Change	Fatalities
Gwinnett	11,074	333	182
Fulton	10,354	333	324
DeKalb	8,144	171	181
Cobb	6,940	232	253
Hall	3,774	61	63
Clayton	2,759	51	82
Muscogee	2,698	70	56
Chatham	2,452	118	38
Dougherty	2,146	8	156
Lowndes	1,830	20	18
Whitfield	1,765	60	15
Henry	1,749	57	34
Troup	1,744	28	38
Cherokee	1,734	60	48
Bibb	1,663	41	42
Richmond	1,563	46	60
Glynn	1,529	42	9
Douglas	1,388	41	39
Colquitt	1,265	38	20
Forsyth	1,123	27	15
Carroll	1,024	16	40
Tift	969	19	28
Houston	966	28	30
Bartow	926	47	42
Unknown	1,485		2

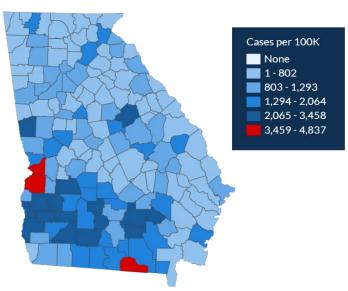
Based on patient county of residence when known *Change in cases from last report

Number in red indicates increase in cases

Cumulative Cases

	Positives	Fatalities
Georgia	114,401	2,996
U.S.	3,215,861	134,430
World	12,576,457	561,879

COVID-19 Confirmed Case Rate per 100,000 persons by County



^{*}Current Confirmed COVID-19 Hospitalizations: 2,446

Hot Topic

COVID-19 Update

As Georgia continues to battle the spread of COVID-19, Governor Kemp and state officials are preparing for enhanced testing and hospital surge capacity to ensure the health and well-being of our citizens.

To address ongoing capacity needs, Governor Kemp and state officials will reactivate the Georgia World Congress Center (GWCC) utilizing state-owned assets – hospital beds, medical equipment, etc. – procured at the Governor's direction through the GEMA/HS earlier this year.

First, however, the state plans to leverage a new contract for enhanced bed capacity with a metro-Atlanta area hospital. More details will be provided in the coming days.

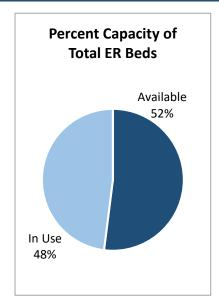
Fatality Statistics					
Average Age	73.7 years old				
Age Range	17 to 90+ years old				
Male	1,534				
Female	1,459				
Unknown	3				

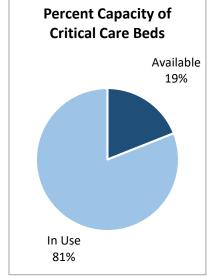
References

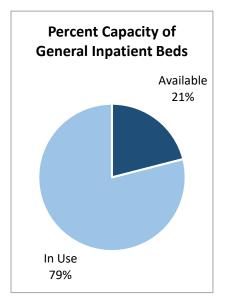
www.DolNeedaCOVID19Test.com www.dph.georgia.gov www.gema.ga.gov www.cdc.gov www.coronavirus.gov

^{**}Does not include persons under investigation for COVID-19

*** Pulled from DPH's 2:50 p.m. Status Report








Adult Ventilator Statistics						
Capacity	2,810					
In Use	1,017 (36%)					
Availability	1,793 (64%)					

	ı	ER Beds		Critical Care Beds		General Inpatient Beds		t Beds	
	Сар	Use	Avail	Сар	Use	Avail	Сар	Use	Avail
Region A	133	33	100	46	31	15	464	221	243
Region B	185	39	146	137	111	26	776	652	124
Region C	224	140	84	174	127	47	833	677	156
Region D	1,007	592	415	1,191	972	219	4,682	3,821	861
Region E	142	44	98	70	64	6	632	479	153
Region F	304	174	130	224	203	21	1,466	1,272	194
Region G	231	130	101	190	137	53	1,291	963	328
Region H	89	19	70	40	34	6	275	166	109
Region I	142	82	60	97	83	14	664	593	71
Region J	326	91	235	211	183	28	1,035	828	207
Region K	161	61	100	136	82	54	759	535	224
Region L	108	46	62	73	67	6	516	366	150
Region M	84	48	36	74	37	37	325	229	96
Region N	251	138	113	211	198	13	1,206	1,042	164
TOTALS	3,387	1,637	1,750	2,874	2,329	545	14,924	11,844	3,080





Published July 12, 2020 3:40 pm

Changes are in RED

Situation Report #115

Most Impacted Counties

	-		
Counties	Cases	*Change	Fatalities
Gwinnett	11,304	230	183
Fulton	10,595	241	324
DeKalb	8,253	109	180
Cobb	7,049	109	254
Hall	3,813	39	63
Clayton	2,811	52	82
Muscogee	2,766	68	56
Chatham	2,554	102	38
Dougherty	2,160	14	156
Lowndes	1,844	14	18
Whitfield	1,787	22	15
Henry	1,769	20	34
Cherokee	1,753	19	48
Troup	1,750	6	38
Bibb	1,677	14	43
Richmond	1,611	48	60
Glynn	1,548	19	9
Douglas	1,409	21	39
Colquitt	1,280	15	20
Forsyth	1,148	25	15
Carroll	1,050	26	40
Houston	989	23	30
Tift	983	14	28
Bartow	960	34	44
Unknown	1,470		2

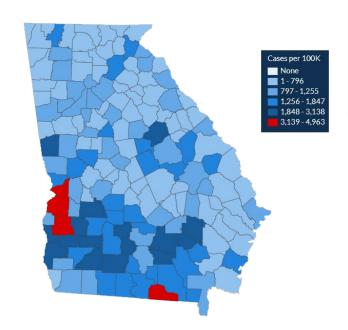
Based on patient county of residence when known *Change in cases from last report

Number in red indicates increase in cases

Cumulative Cases

	Positives	Fatalities
Georgia	116,926	3,001
U.S.	3,278,946	135,029
World	12,785,483	566,210

COVID-19 Confirmed Case Rate per 100,000 persons by County



^{*}Current Confirmed COVID-19 Hospitalizations: 2,512

Hot Topic

COVID-19 Update

As Georgia continues to battle the spread of COVID-19, Governor Kemp and state officials are preparing for enhanced testing and hospital surge capacity to ensure the health and well-being of our citizens.

To address ongoing capacity needs, Governor Kemp and state officials will reactivate the Georgia World Congress Center (GWCC) utilizing state-owned assets – hospital beds, medical equipment, etc. – procured at the Governor's direction through the GEMA/HS earlier this year.

First, however, the state plans to leverage a new contract for enhanced bed capacity with a metro-Atlanta area hospital. More details will be provided in the coming days.

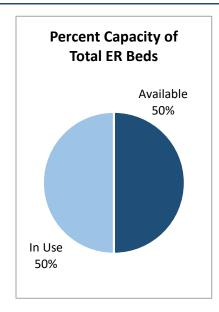
Fatality Statistics				
Average Age	73.7 years old			
Age Range	17 to 90+ years old			
Male	1,536			
Female	1,462			
Unknown	3			

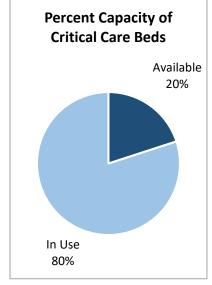
References

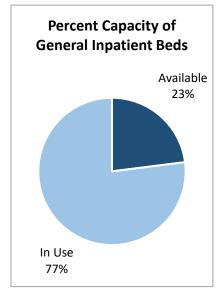
www.DolNeedaCOVID19Test.com www.dph.georgia.gov www.gema.ga.gov www.cdc.gov www.coronavirus.gov

^{***}Does not include persons under investigation for COVID-19

*** Pulled from DPH's 2:50 p.m. Status Report







Adult Ventilator Statistics				
Capacity	2,796			
In Use	1,026 (37%)			
Availability	1,770 (63%)			

	ER Beds		ER Beds Critical Care Beds		Beds	General Inpatient Beds			
	Сар	Use	Avail	Сар	Use	Avail	Сар	Use	Avail
Region A	133	39	94	46	30	16	464	223	241
Region B	185	45	140	137	107	30	776	643	133
Region C	224	94	130	174	128	46	833	665	168
Region D	1,007	628	379	1,187	961	226	4,656	3,632	1,024
Region E	142	40	102	70	56	14	632	484	148
Region F	304	174	130	228	206	22	1,437	1,243	194
Region G	231	144	87	190	140	50	1,291	937	354
Region H	89	39	50	40	36	4	280	162	118
Region I	142	85	57	99	83	16	671	567	104
Region J	326	114	212	211	182	29	1,035	796	239
Region K	161	55	106	136	83	53	759	541	218
Region L	108	58	50	73	67	6	516	349	167
Region M	84	49	35	74	39	35	325	229	96
Region N	251	129	122	217	197	20	1,216	1,031	185
TOTALS	3,387	1,693	1,694	2,882	2,315	567	14,891	11,502	3,389





Published July 13, 2020 3:34 pm

Changes are in RED

Situation Report #116

Most Impacted Counties

Counties	Cases	*Change	Fatalities
Gwinnett	11,691	+387	185
Fulton	11,080	+485	326
DeKalb	8,618	+365	182
Cobb	7,235	+186	256
Hall	3,874	+61	64
Clayton	2,920	+109	82
Muscogee	2,889	+123	58
Chatham	2,709	+155	39
Dougherty	2,173	+13	156
Lowndes	1,908	+64	18
Whitfield	1,840	+53	15
Henry	1,809	+40	34
Cherokee	1,799	+46	48
Richmond	1,759	+148	61
Troup	1,756	+6	38
Bibb	1,725	+48	43
Glynn	1,589	+41	10
Douglas	1,461	+52	39
Colquitt	1,289	+9	20
Forsyth	1,193	+45	15
Carroll	1,101	+51	40
Bartow	1,010	+50	44
Houston	1,003	+14	30
Tift	997	+14	28
Unknown	1,410		2

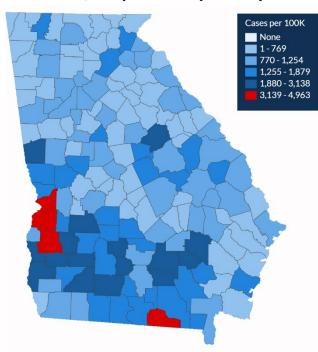
Based on patient county of residence when known *Change in cases from last report

Number in red indicates increase in cases

Cumulative Cases

	Positives	Fatalities
Georgia	120,569	3,026
U.S.	3,336,154	135,400
World	12,988,624	570,397

COVID-19 Confirmed Case Rate per 100,000 persons by County



^{*}Current Confirmed COVID-19 Hospitalizations: 2,600

Hot Topic

COVID-19 Update

As Georgia continues to battle the spread of COVID-19, Governor Kemp and state officials are preparing for enhanced testing and hospital surge capacity to ensure the health and well-being of our citizens.

To address ongoing capacity needs, Governor Kemp and state officials will reactivate the Georgia World Congress Center (GWCC) utilizing state-owned assets – hospital beds, medical equipment, etc. – procured at the Governor's direction through the GEMA/HS earlier this year.

First, however, the state plans to leverage a new contract for enhanced bed capacity with a metro-Atlanta area hospital. More details will be provided in the coming days.

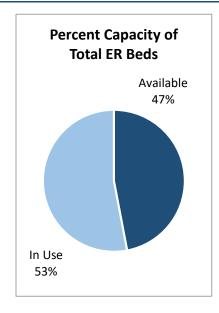
Fatality Statistics				
Average Age	73.7 years old			
Age Range	17 to 90+ years old			
Male	1,550			
Female	1,473			
Unknown	3			

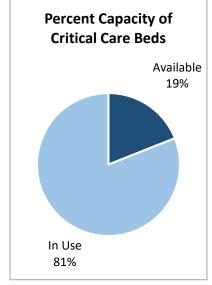
References

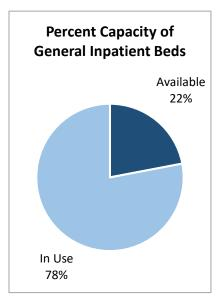
www.DoINeedaCOVID19Test.com www.dph.georgia.gov www.gema.ga.gov www.cdc.gov www.coronavirus.gov

^{***}Does not include persons under investigation for COVID-19

*** Pulled from DPH's 2:50 p.m. Status Report







Adult Ventilator Statistics				
Capacity	2,794			
In Use	1,054 (38%)			
Availability	1,740 (62%)			

	ER Beds		ER Beds Critical Care Beds		Beds	General Inpatient Beds			
	Сар	Use	Avail	Сар	Use	Avail	Сар	Use	Avail
Region A	133	50	83	46	36	10	464	218	246
Region B	185	35	150	137	98	39	776	617	159
Region C	224	133	91	174	129	45	833	689	144
Region D	1,007	673	334	1,182	941	241	4,667	3,666	1,001
Region E	142	54	88	70	59	11	632	472	160
Region F	304	158	146	227	212	15	1,466	1,273	193
Region G	231	137	94	190	133	57	1,291	964	327
Region H	89	50	39	40	37	3	276	172	104
Region I	142	91	51	99	92	7	683	584	99
Region J	326	133	191	211	189	22	1,035	768	267
Region K	161	55	106	137	86	51	741	554	187
Region L	108	56	52	73	66	7	516	359	157
Region M	84	40	44	60	39	21	325	236	89
Region N	251	121	130	210	185	25	1,188	1,014	174
TOTALS	3,387	1,788	1,597	2,856	2,307	549	14,893	11,585	3,308





Published July 14, 2020 3:45 pm

Changes are in RED

Situation Report #117

Most Impacted Counties

	•		
Counties	Cases	*Change	Fatalities
Gwinnett	11,882	+191	187
Fulton	11,354	+274	327
DeKalb	8,784	+166	183
Cobb	7,388	+153	256
Hall	3,928	+54	65
Clayton	2,984	+64	82
Muscogee	2,976	+87	63
Chatham	2,816	+107	39
Dougherty	2,182	+9	156
Lowndes	1,955	+47	19
Bibb	1,895	+170	43
Whitfield	1,869	+29	15
Henry	1,851	+42	34
Richmond	1,830	+71	62
Cherokee	1,828	+29	48
Troup	1,767	+11	38
Glynn	1,622	+33	10
Douglas	1,499	+38	40
Colquitt	1,278	-11	20
Forsyth	1,223	+30	15
Carroll	1,108	+7	40
Houston	1,017	+14	31
Bartow	1,013	+3	44
Clarke	1,007	+30	15
Unknown	1,571		2

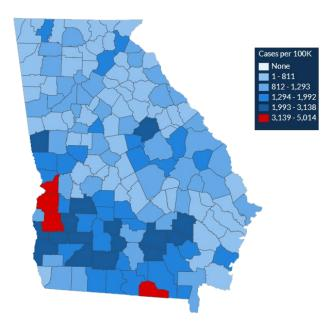
Based on patient county of residence when known *Change in cases from last report

Number in red indicates increase in cases

Cumulative Cases

	Positives	Fatalities
Georgia	123,963	3,054
U.S.	3,387,053	135,984
World	13,165,663	574,615

COVID-19 Confirmed Case Rate per 100,000 persons by County



^{*}Current Confirmed COVID-19 Hospitalizations: 2,741

Hot Topic

How to Wear Cloth Face Coverings

Cloth face coverings are an additional step to help slow the spread of COVID-19 when combined with every day preventive actions and social distancing in public settings.

Who should NOT use cloth face coverings: children under age 2, or anyone who has trouble breathing, is unconscious, incapacitated or otherwise unable to remove the mask without assistance.

Cloth face coverings are NOT surgical masks or N95 respirators. Currently, surgical masks and N95 respirators are critical supplies that should be reserved for healthcare workers and other first responders. Visit cdc.gov/coronavirus/2019-ncov/prevent-getting-sick/how-to-wear-cloth-face-coverings.html.

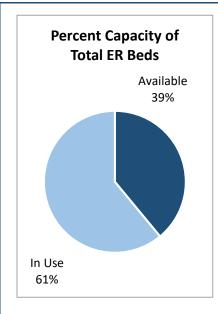
Fatality Statistics				
Average Age	73.7 years old			
Age Range	17 to 90+ years old			
Male	1,560			
Female	1,491			
Unknown	3			

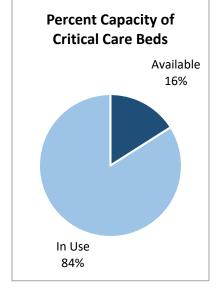
References

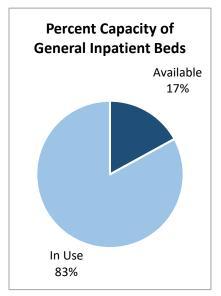
www.DolNeedaCOVID19Test.com www.dph.georgia.gov www.gema.ga.gov www.cdc.gov www.coronavirus.gov

^{***}Does not include persons under investigation for COVID-19

*** Pulled from DPH's 2:50 p.m. Status Report








Adult Ventilator Statistics					
Capacity	2,795				
In Use	1,109 (40%)				
Availability	1,686 (60%)				

	ER Beds			Critic	Critical Care Beds		General Inpatient Beds		
	Сар	Use	Avail	Сар	Use	Avail	Сар	Use	Avail
Region A	133	55	78	46	36	10	464	242	222
Region B	185	45	140	137	115	22	776	664	112
Region C	224	125	99	174	143	31	833	747	86
Region D	1,007	773	234	1,173	977	196	4,676	3,952	724
Region E	142	65	77	70	63	7	632	517	115
Region F	304	190	114	224	206	18	1,462	1,344	118
Region G	231	155	76	190	147	43	1,291	992	299
Region H	89	39	50	40	39	1	276	182	94
Region I	142	98	44	99	87	12	650	600	50
Region J	326	193	133	211	191	20	1,035	867	168
Region K	161	63	98	137	90	47	741	581	160
Region L	108	64	44	73	69	4	508	373	135
Region M	84	29	55	60	44	16	325	242	83
Region N	251	174	77	213	191	22	1,214	1,058	156
TOTALS	3,387	2,068	1,319	2,847	2,398	449	14,883	12,361	2,522





Published July 15, 2020 4:03 pm

Changes are in RED

Situation Report #118

Most Impacted Counties

Counties	Cases	*Change	Fatalities
Gwinnett	12,217	+335	189
Fulton	11,746	+392	331
DeKalb	8,980	+196	186
Cobb	7,571	+183	256
Hall	4,012	+84	65
Muscogee	3,061	+85	64
Clayton	3,060	+76	84
Chatham	2,907	+91	39
Dougherty	2,195	+13	156
Lowndes	1,997	+42	18
Whitfield	1,978	+109	17
Bibb	1,972	+77	43
Henry	1,932	+81	34
Richmond	1,922	+92	62
Cherokee	1,868	+40	48
Troup	1,802	+35	39
Glynn	1,653	+31	10
Douglas	1,545	+46	40
Colquitt	1,306	+28	20
Forsyth	1,257	+34	15
Carroll	1,145	+37	40
Houston	1,060	+43	32
Bartow	1,058	+45	45
Clarke	1,045	+38	15
Unknown	1,664		3

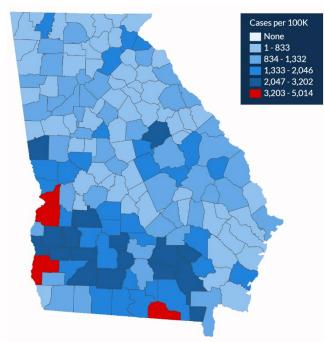
Based on patient county of residence when known *Change in cases from last report

Number in red indicates increase in cases

Cumulative Cases

	Positives	Fatalities
Georgia	127,834	3,091
U.S.	3,465,031	136,940
World	13,405,694	580,552

COVID-19 Confirmed Case Rate per 100,000 persons by County



*Current Confirmed COVID-19 Hospitalizations: 2,786

Hot Topic

Georgia Partners with UPS to Deliver PPE Statewide

Governor Brian Kemp announced today that Georgia Emergency Management and Homeland Security Agency (GEMA/HS) is leveraging an existing state contract with Georgia-based UPS to deliver personal protective equipment to medical facilities across Georgia.

UPS delivered three mailing system terminals at the GEMA/HS RSS warehouse this week, and the company is training state employees to operate the systems operational within the next week.

Fatality Statistics					
Average Age 73.6 years old					
Age Range	17 to 90+ years old				
Male	1,578				
Female	1,512				
Unknown	1				

References

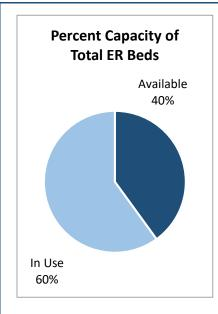
www.DolNeedaCOVID19Test.com www.dph.georgia.gov www.gema.ga.gov www.cdc.gov www.coronavirus.gov

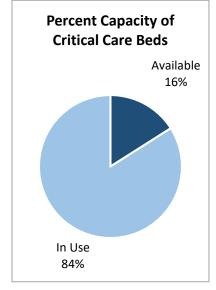
COVID-19 Hotline

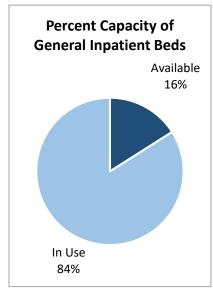
(844) 442-2681

^{***}Does not include persons under investigation for COVID-19

*** Pulled from DPH's 2:50 p.m. Status Report








Adult Ventilator Statistics					
Capacity	2,789				
In Use	1,092 (39%)				
Availability	1,697 (61%)				

	ER Beds			Critic	Critical Care Beds		General Inpatient Beds		
	Сар	Use	Avail	Сар	Use	Avail	Сар	Use	Avail
Region A	133	62	71	46	36	10	464	261	203
Region B	185	22	163	137	121	16	800	705	95
Region C	224	120	104	174	134	40	832	742	90
Region D	1,007	803	204	1,185	986	199	4,679	3,998	681
Region E	142	68	74	70	63	7	632	535	97
Region F	304	192	112	227	211	16	1,468	1,370	98
Region G	231	176	55	190	141	49	1,291	1,038	253
Region H	89	37	52	40	37	3	282	176	106
Region I	142	93	49	99	89	10	650	574	76
Region J	326	173	153	211	189	22	1,035	858	177
Region K	161	34	127	137	86	51	756	586	170
Region L	108	51	57	73	71	2	508	389	119
Region M	84	31	53	60	49	11	325	250	75
Region N	251	157	94	201	193	8	1,221	1,091	130
TOTALS	3,387	2,019	1,368	2,850	2,406	444	14,943	12,573	2,370





Published July 16, 2020 3:49 pm

Changes are in RED

Situation Report #119

Most Impacted Counties

most impacted countries							
Counties	Cases	*Change	Fatalities				
Gwinnett	12,489	+272	191				
Fulton	12,184	+438	333				
DeKalb	9,165	+185	186				
Cobb	7,713	+142	258				
Hall	4,130	+118	65				
Muscogee	3,142	+81	64				
Clayton	3,132	+72	84				
Chatham	2,991	+84	39				
Dougherty	2,219	+24	156				
Lowndes	2,064	+67	18				
Whitfield	2,017	+39	18				
Bibb	2,015	+43	43				
Richmond	1,979	+57	62				
Henry	1,976	+44	34				
Cherokee	1,927	+59	48				
Troup	1,815	+13	39				
Glynn	1,695	+42	10				
Douglas	1,576	+31	40				
Colquitt	1,338	+32	20				
Forsyth	1,280	+23	16				
Carroll	1,200	+55	40				
Houston	1,108	+48	33				
Bartow	1,089	+31	46				
Clarke	1,087	+42	15				
Unknown	1,322		1				

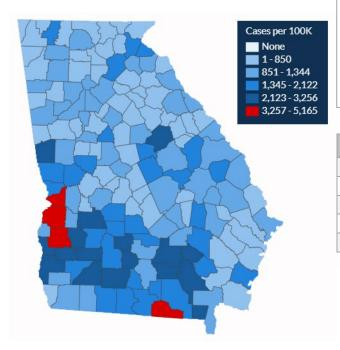
Based on patient county of residence when known *Change in cases from last report

Number in red indicates increase in cases

Cumulative Cases

	Positives	Fatalities
Georgia	131,275	3,104
U.S.	3,536,658	137,897
World	13,654,445	586,174

COVID-19 Confirmed Case Rate per 100,000 persons by County



*Current Confirmed COVID-19 Hospitalizations: 2,841

Hot Topic

Gov. Kemp, State Officials to Provide Update on COVID-19

Governor Brian Kemp, Georgia DPH Commissioner Dr. Kathleen Toomey, Georgia National Guard Adjutant General Tom Carden, GEMA/HS Director Homer Bryson, Georgia Department of Community Health Commissioner Frank Berry and Georgia Department of Education State School Superintendent Richard Woods will give a COVID-19 update tomorrow, July 17, at 8 a.m.

The briefing will be live streamed at facebook.com/GovKemp and gpb.org/coronavirus.

Fatality Statistics						
Average Age	73.6 years old					
Age Range	17 to 90+ years old					
Male	1,581					
Female	1,521					
Unknown	2					

References

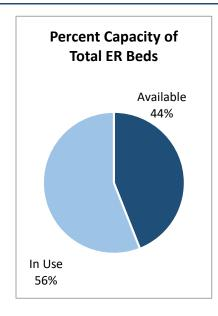
www.DolNeedaCOVID19Test.com www.dph.georgia.gov www.gema.ga.gov www.cdc.gov www.coronavirus.gov

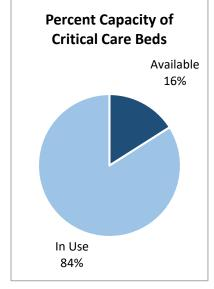
COVID-19 Hotline

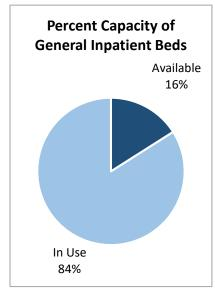
(844) 442-2681

^{***}Does not include persons under investigation for COVID-19

*** Pulled from DPH's 2:50 p.m. Status Report







Adult Ventilator Statistics					
Capacity	2,804				
In Use	1,098 (39%)				
Availability	1,698 (61%)				

	ER Beds			Critic	Critical Care Beds			General Inpatient Beds		
	Сар	Use	Avail	Сар	Use	Avail	Сар	Use	Avail	
Region A	133	33	100	46	31	15	464	261	203	
Region B	185	74	111	137	116	21	806	700	106	
Region C	224	121	103	174	136	38	832	732	100	
Region D	1,007	735	272	1,188	985	203	4,706	4,020	686	
Region E	142	30	112	70	62	8	632	550	82	
Region F	304	201	103	226	213	13	1,463	1,339	124	
Region G	231	100	131	190	139	51	1,291	1,037	254	
Region H	89	33	56	40	36	4	282	177	105	
Region I	142	94	48	99	95	4	691	603	88	
Region J	326	184	142	211	182	29	1,035	845	190	
Region K	161	62	99	140	93	47	756	590	166	
Region L	108	26	82	73	70	3	508	393	115	
Region M	84	30	54	60	45	15	325	237	88	
Region N	251	158	93	207	197	10	1,190	1,083	107	
TOTALS	3,387	1,881	1,506	2,861	2,400	461	14,981	12,567	2,414	





Published July 17, 2020 3:43 pm

Changes are in RED

Situation Report #120

Most Impacted Counties

Counties	Cases	*Change	Fatalities
Gwinnett	12,897	+408	195
Fulton	12,584	+400	335
DeKalb	9,308	+143	187
Cobb	7,972	+259	260
Hall	4,242	+112	65
Clayton	3,236	+104	85
Muscogee	3,196	+54	64
Chatham	3,106	+115	39
Dougherty	2,243	+24	157
Richmond	2,096	+117	62
Lowndes	2,093	+29	19
Bibb	2,077	+62	43
Whitfield	2,070	+53	19
Henry	2,027	+51	34
Cherokee	2,014	+87	48
Troup	1,841	+26	44
Glynn	1,734	+39	10
Douglas	1,632	+56	41
Colquitt	1,331	-7	20
Forsyth	1,312	+32	16
Carroll	1,260	+60	40
Houston	1,161	+53	33
Clarke	1,140	+53	15
Columbia	1,123	+66	14
Unknown	1,303		1

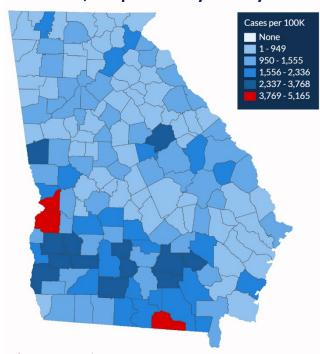
Based on patient county of residence when known *Change in cases from last report

Number in red indicates increase in cases

Cumulative Cases

	Positives	Fatalities
Georgia	135,183	3,132
U.S.	3,612,045	138,840
World	13,895,303	592,806

COVID-19 Confirmed Case Rate per 100,000 persons by County



^{*}Current Confirmed COVID-19 Hospitalizations: 2,902

Hot Topic

How to Wear Cloth Face Coverings

Cloth face coverings are an additional step to help slow the spread of COVID-19 when combined with every day preventive actions and social distancing in public settings.

Who should NOT use cloth face coverings: children under age 2, or anyone who has trouble breathing, is unconscious, incapacitated or otherwise unable to remove the mask without assistance.

Cloth face coverings are NOT surgical masks or N95 respirators. Currently, surgical masks and N95 respirators are critical supplies that should be reserved for healthcare workers and other first responders. Visit cdc.gov/coronavirus/2019-ncov/prevent-getting-sick/how-to-wear-cloth-face-coverings.html.

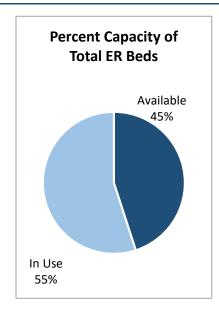
Fatality Statistics					
Average Age	73.5 years old				
Age Range	17 to 90+ years old				
Male	1,597				
Female	1,533				
Unknown	2				

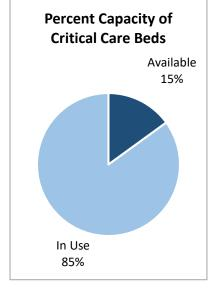
References

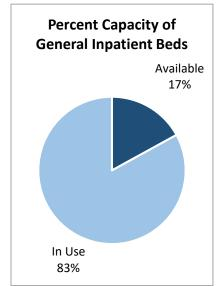
www.DoINeedaCOVID19Test.com www.dph.georgia.gov www.gema.ga.gov www.cdc.gov www.coronavirus.gov

^{***}Does not include persons under investigation for COVID-19

*** Pulled from DPH's 2:50 p.m. Status Report







Adult Ventilator Statistics					
Capacity	2,796				
In Use	1,104 (39%)				
Availability	1,692 (61%)				

		ER Beds		Critic	al Care E	Beds	Genera	ıl Inpatien	t Beds
	Сар	Use	Avail	Сар	Use	Avail	Сар	Use	Avail
Region A	133	40	93	46	34	12	464	273	191
Region B	185	42	143	137	113	24	806	698	108
Region C	224	84	140	174	134	40	832	722	110
Region D	1,007	741	266	1,195	1,004	191	4,711	4,018	693
Region E	142	37	105	70	64	6	633	545	88
Region F	304	213	91	229	217	12	1,476	1,328	148
Region G	231	111	120	190	138	52	1,291	1,000	291
Region H	89	35	54	40	38	2	282	182	100
Region I	142	91	51	99	95	4	680	597	83
Region J	326	189	137	211	194	17	1,035	828	207
Region K	161	63	98	141	98	43	751	591	160
Region L	108	30	78	73	70	3	508	376	132
Region M	84	41	43	60	52	8	325	251	74
Region N	251	145	106	225	209	16	1,200	1,053	147
TOTALS	3,387	1,862	1,525	2,890	2,461	429	14,994	12,467	2,527





Published July 18, 2020 3:34 pm

Changes are in RED

Situation Report #121

Most Impacted Counties

	•		
Counties	Cases	*Change	Fatalities
Gwinnett	13,234	+337	197
Fulton	12,872	+288	339
DeKalb	9,597	+289	188
Cobb	8,223	+251	263
Hall	4,358	+116	66
Clayton	3,331	+95	85
Muscogee	3,321	+125	64
Chatham	3,264	+158	40
Dougherty	2,290	+47	158
Lowndes	2,180	+87	19
Whitfield	2,179	+109	23
Richmond	2,156	+60	63
Bibb	2,152	+75	44
Henry	2,098	+71	34
Cherokee	2,086	+72	48
Troup	1,857	+16	43
Glynn	1,801	+67	12
Douglas	1,692	+60	41
Forsyth	1,355	+43	16
Colquitt	1,339	+8	20
Carroll	1,325	+65	42
Clarke	1,205	+65	15
Houston	1,190	+29	33
Columbia	1,186	+63	14
Unknown	1,628		6

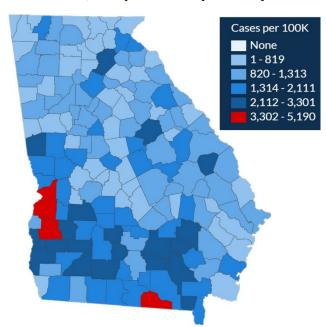
Based on patient county of residence when known *Change in cases from last report

Number in red indicates increase in cases

Cumulative Cases

	Positives	Fatalities
Georgia	139,872	3,168
U.S.	3,672,947	139,532
World	14,119,763	597,861

COVID-19 Confirmed Case Rate per 100,000 persons by County



^{*}Current Confirmed COVID-19 Hospitalizations: 2,929

Hot Topic

How to Wear Cloth Face Coverings

Cloth face coverings are an additional step to help slow the spread of COVID-19 when combined with every day preventive actions and social distancing in public settings.

Who should NOT use cloth face coverings: children under age 2, or anyone who has trouble breathing, is unconscious, incapacitated or otherwise unable to remove the mask without assistance.

Cloth face coverings are NOT surgical masks or N95 respirators. Currently, surgical masks and N95 respirators are critical supplies that should be reserved for healthcare workers and other first responders. Visit cdc.gov/coronavirus/2019-ncov/prevent-getting-sick/how-to-wear-cloth-face-coverings.html.


Fatality Statistics					
Average Age	73.5 years old				
Age Range	17 to 90+ years old				
Male	1,621				
Female	1,544				
Unknown	3				

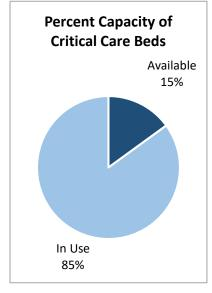
References

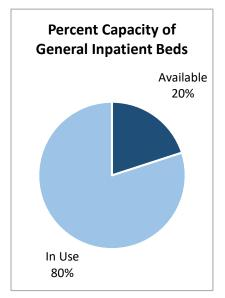
www.DoINeedaCOVID19Test.com www.dph.georgia.gov www.gema.ga.gov www.cdc.gov www.coronavirus.gov

^{***}Does not include persons under investigation for COVID-19

*** Pulled from DPH's 2:50 p.m. Status Report







Adult Ventilator Statistics					
Capacity	2,791				
In Use	1,130 (40%)				
Availability	1,661 (60%)				

	ا	ER Beds		Critic	al Care E	Beds	Genera	ıl Inpatien	t Beds
	Сар	Use	Avail	Сар	Use	Avail	Сар	Use	Avail
Region A	133	42	91	46	34	12	464	268	196
Region B	185	38	147	147	123	24	806	683	123
Region C	224	107	117	174	128	46	832	709	123
Region D	1,007	742	265	1,196	1,015	181	4,711	3,897	814
Region E	142	59	83	70	58	12	633	534	99
Region F	304	211	93	230	216	14	1,459	1,267	192
Region G	231	95	136	190	142	48	1,291	956	335
Region H	89	27	62	40	36	4	267	160	107
Region I	142	95	47	99	95	4	680	583	97
Region J	326	140	186	264	254	10	1,081	768	313
Region K	161	77	84	137	101	36	751	573	178
Region L	108	36	72	73	65	8	508	354	154
Region M	84	26	58	74	50	24	325	205	120
Region N	251	163	88	223	208	15	1,187	1,011	176
TOTALS	3,387	1,858	1,529	2,963	2,525	438	14,995	11,968	3,027





Published July 19, 2020 3:20 pm

Changes are in RED

Situation Report #122

Most Impacted Counties

	•		
Counties	Cases	*Change	Fatalities
Gwinnett	13,444	+210	198
Fulton	13,117	+245	339
DeKalb	9,732	+135	188
Cobb	8,370	+147	264
Hall	4,394	+36	66
Clayton	3,411	+80	85
Chatham	3,392	+128	40
Muscogee	3,382	+61	64
Dougherty	2,305	+15	158
Whitfield	2,246	+67	23
Lowndes	2,211	+31	19
Richmond	2,208	+52	63
Bibb	2,201	+49	44
Henry	2,163	+65	34
Cherokee	2,110	+24	49
Troup	1,866	+9	43
Glynn	1,834	+33	12
Douglas	1,733	+41	41
Forsyth	1,372	+17	16
Colquitt	1,360	+21	20
Carroll	1,359	+34	42
Clarke	1,238	+33	15
Houston	1,217	+27	33
Columbia	1,205	+19	14
Unknown	1,754		6

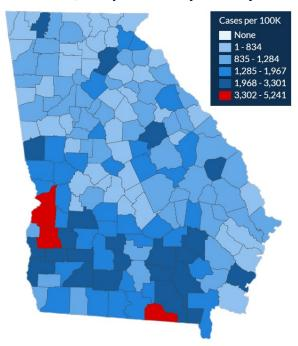
Based on patient county of residence when known *Change in cases from last report

Number in red indicates increase in cases

Cumulative Cases

	Positives	Fatalities
Georgia	143,123	3,173
U.S.	3,739,726	140,294
World	14,355,705	603,285

COVID-19 Confirmed Case Rate per 100,000 persons by County



^{*}Current Confirmed COVID-19 Hospitalizations: 3,036

Hot Topic

How to Wear Cloth Face Coverings

Cloth face coverings are an additional step to help slow the spread of COVID-19 when combined with every day preventive actions and social distancing in public settings.

Who should NOT use cloth face coverings: children under age 2, or anyone who has trouble breathing, is unconscious, incapacitated or otherwise unable to remove the mask without assistance.

Cloth face coverings are NOT surgical masks or N95 respirators. Currently, surgical masks and N95 respirators are critical supplies that should be reserved for healthcare workers and other first responders. Visit cdc.gov/coronavirus/2019-ncov/prevent-getting-sick/how-to-wear-cloth-face-coverings.html.

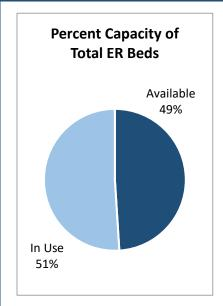
Fatality Statistics				
Average Age 73.5 years old				
Age Range	17 to 90+ years old			
Male	1,622			
Female	1,548			
Unknown	3			

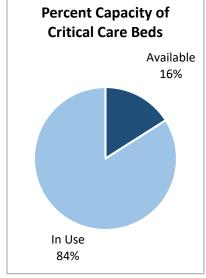
References

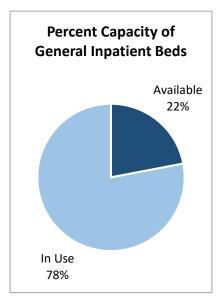
www.DoINeedaCOVID19Test.com www.dph.georgia.gov www.gema.ga.gov www.cdc.gov www.coronavirus.gov

^{***}Does not include persons under investigation for COVID-19

*** Pulled from DPH's 2:50 p.m. Status Report







Adult Ventilator Statistics			
Capacity	2,803		
In Use	1,109 (40%)		
Availability	1,694 (60%)		

	ا	ER Beds		Critic	al Care E	Beds	Genera	l Inpatien	t Beds
	Сар	Use	Avail	Сар	Use	Avail	Сар	Use	Avail
Region A	133	41	92	46	32	14	464	252	212
Region B	185	38	147	147	129	18	806	652	154
Region C	224	91	133	174	124	50	847	704	143
Region D	994	659	335	1,193	1,004	189	4,707	3,817	890
Region E	142	58	84	70	65	5	633	529	104
Region F	304	211	93	228	215	13	1,468	1,249	219
Region G	231	117	114	190	141	49	1,291	950	341
Region H	89	31	58	40	36	4	276	168	108
Region I	142	92	50	103	91	12	660	548	112
Region J	326	144	182	264	245	19	1,081	797	284
Region K	161	62	99	137	94	43	751	540	211
Region L	108	30	78	73	63	10	508	325	183
Region M	84	35	49	74	47	27	325	201	124
Region N	251	113	138	221	210	11	1,161	1,017	144
TOTALS	3,374	1,722	1,652	2,960	2,496	464	14,978	11,749	3,229





Published July 20, 2020 3:32 pm

Changes are in RED

Situation Report #123

Most Impacted Counties

	-		
Counties	Cases	*Change	Fatalities
Gwinnett	13,614	+170	199
Fulton	13,379	+262	340
DeKalb	9,800	+68	188
Cobb	8,510	+140	264
Hall	4,420	+26	66
Chatham	3,483	+91	40
Clayton	3,455	+44	85
Muscogee	3,435	+53	64
Dougherty	2,317	+12	158
Richmond	2,305	+97	63
Whitfield	2,298	+52	23
Bibb	2,248	+47	44
Lowndes	2,248	+37	19
Henry	2,213	+50	34
Cherokee	2,125	+15	49
Troup	1,874	+8	43
Glynn	1,858	+24	12
Douglas	1,750	+17	41
Forsyth	1,383	+11	16
Carroll	1,373	+14	42
Colquitt	1,360	0	20
Clarke	1,255	+17	15
Columbia	1,242	+37	14
Houston	1,239	+22	33
Unknown	1,821		6

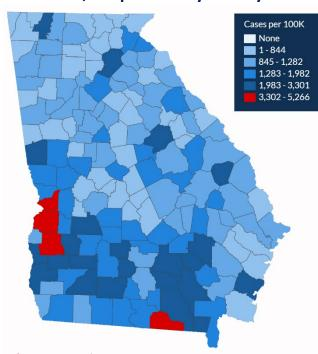
Based on patient county of residence when known *Change in cases from last report

Number in red indicates increase in cases

Cumulative Cases

	Positives	Fatalities
Georgia	145,575	3,176
U.S.	3,800,442	140,787
World	14,598,455	608,386

COVID-19 Confirmed Case Rate per 100,000 persons by County



*Current Confirmed COVID-19 Hospitalizations: 3,183

Hot Topic

How to Wear Cloth Face Coverings

Cloth face coverings are an additional step to help slow the spread of COVID-19 when combined with every day preventive actions and social distancing in public settings.

Who should NOT use cloth face coverings: children under age 2, or anyone who has trouble breathing, is unconscious, incapacitated or otherwise unable to remove the mask without assistance.

Cloth face coverings are NOT surgical masks or N95 respirators. Currently, surgical masks and N95 respirators are critical supplies that should be reserved for healthcare workers and other first responders. Visit cdc.gov/coronavirus/2019-ncov/prevent-getting-sick/how-to-wear-cloth-face-coverings.html.

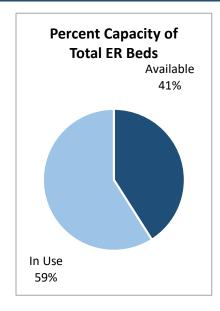
Fatality Statistics				
Average Age 73.5 years old				
Age Range	17 to 90+ years old			
Male	1,624			
Female	1,549			
Unknown	3			

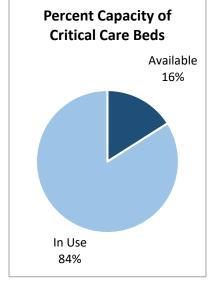
References

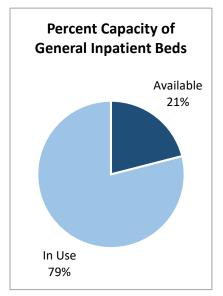
www.DolNeedaCOVID19Test.com www.dph.georgia.gov www.gema.ga.gov www.cdc.gov www.coronavirus.gov

^{***}Does not include persons under investigation for COVID-19

*** Pulled from DPH's 2:50 p.m. Status Report








Adult Ventilator Statistics			
Capacity	2,805		
In Use	1,137 (41%)		
Availability	1,668 (59%)		

	ER Beds		Critic	al Care E	Beds	General Inpatient Beds			
	Сар	Use	Avail	Сар	Use	Avail	Сар	Use	Avail
Region A	133	43	90	46	34	12	464	246	218
Region B	185	43	142	147	127	20	806	659	147
Region C	224	123	101	174	129	45	847	740	107
Region D	996	749	247	1,193	990	203	4,707	3,767	940
Region E	142	65	77	70	63	7	633	510	123
Region F	304	230	74	228	216	12	1,478	1,261	217
Region G	231	162	69	190	141	49	1,291	1,027	264
Region H	89	35	54	40	34	6	280	177	103
Region I	142	102	40	103	95	8	660	561	99
Region J	326	174	152	264	248	16	1,081	795	286
Region K	161	59	102	140	93	47	791	573	218
Region L	108	48	60	73	63	10	508	338	170
Region M	84	37	47	60	54	6	325	203	122
Region N	251	124	127	231	204	27	1,176	1,014	162
TOTALS	3,376	1,994	1,382	2,959	2,491	468	15,047	11,871	3,176





Published July 21, 2020 3:37 pm

Changes are in RED

Situation Report #124

Most Impacted Counties

Counties	Cases	*Change	Fatalities
Gwinnett	13,878	+264	204
Fulton	13,779	+400	348
DeKalb	9,950	+150	190
Cobb	8,759	+249	267
Hall	4,528	+108	68
Chatham	3,603	+120	41
Clayton	3,542	+87	86
Muscogee	3,520	+85	67
Richmond	2,390	+85	69
Whitfield	2,347	+49	23
Dougherty	2,343	+26	158
Bibb	2,328	+80	44
Lowndes	2,285	+37	22
Henry	2,260	+47	35
Cherokee	2,202	+77	50
Troup	1,939	+65	45
Glynn	1,914	+56	12
Douglas	1,805	+55	41
Forsyth	1,414	+31	16
Carroll	1,392	+19	42
Colquitt	1,361	+1	20
Columbia	1,300	+58	15
Clarke	1,286	+31	15
Houston	1,255	+16	34
Unknown	1,680		7

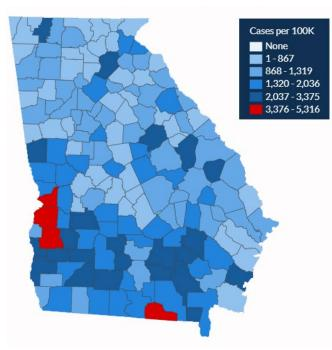
Based on patient county of residence when known *Change in cases from last report

Number in red indicates increase in cases

Cumulative Cases

	Positives	Fatalities
Georgia	148,988	3,254
U.S.	3,858,686	141,426
World	14,774,887	611,599

COVID-19 Confirmed Case Rate per 100,000 persons by County



*Current Confirmed COVID-19 Hospitalizations: 3,155

Hot Topic

Governor Kemp Calls on Georgians to Do "Four Things for Four Weeks" to Stop COVID-19

Governor Brian Kemp and Georgia Department of Public Health (DPH) Commissioner, Dr. Kathleen Toomey, are calling on all Georgians to implement "Four Things for Four Weeks" into their daily routines to flatten the curve and slow the spread of COVID-19.

- 1) Wear a mask when out in public or when you cannot keep distance inside.
- 2) Practice physical distancing six feet from those you don't live with.
- Wash your hands for 20 seconds several times throughout the day with soap and warm water.
- 4) Follow the Executive Order and heed the guidance provided by public health officials.

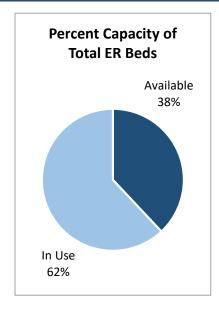
Fatality Statistics				
Average Age	73.5 years old			
Age Range	17 to 90+ years old			
Male	1,663			
Female	1,586			
Unknown	5			

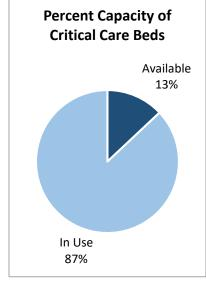
References

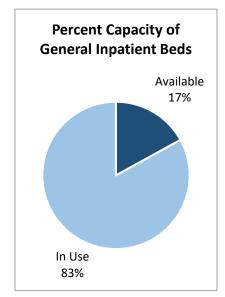
www.DoINeedaCOVID19Test.com www.dph.georgia.gov www.gema.ga.gov www.cdc.gov www.coronavirus.gov

^{***}Does not include persons under investigation for COVID-19

*** Pulled from DPH's 2:50 p.m. Status Report







Adult Ventilator Statistics			
Capacity	2,814		
In Use	1,182 (42%)		
Availability	1,632 (58%)		

	ER Beds			Critical Care Beds			General Inpatient Beds		
	Сар	Use	Avail	Сар	Use	Avail	Сар	Use	Avail
Region A	133	36	97	46	34	12	464	261	203
Region B	185	106	79	147	122	25	825	696	129
Region C	224	116	108	158	136	22	847	758	89
Region D	987	738	249	1,195	1,028	167	4,726	3,996	730
Region E	142	54	88	70	61	9	633	565	68
Region F	304	237	67	227	214	13	1,470	1,302	168
Region G	231	133	98	190	147	43	1,291	983	308
Region H	89	54	35	40	37	3	282	198	84
Region I	142	108	34	103	93	10	684	588	96
Region J	326	179	147	264	241	23	1,081	830	251
Region K	161	55	106	141	102	39	791	584	207
Region L	108	51	57	73	66	7	508	382	126
Region M	84	39	45	60	47	13	293	227	66
Region N	251	188	63	221	211	10	1,163	1,063	100
TOTALS	3,367	2,094	1,273	2,935	2,539	396	15,058	12,433	2,625





Published July 22, 2020 3:42 pm

Changes are in RED

Situation Report #125

Most Impacted Counties

Counties	Cases	*Change	Fatalities
Fulton	14,169	+390	350
Gwinnett	14,099	+221	209
DeKalb	10,203	+253	196
Cobb	8,966	+207	274
Hall	4,620	+92	69
Chatham	3,723	+120	43
Clayton	3,630	+88	88
Muscogee	3,550	+30	71
Richmond	2,437	+47	73
Whitfield	2,410	+63	23
Bibb	2,390	+62	47
Dougherty	2,365	+22	158
Lowndes	2,344	+59	23
Henry	2,301	+41	36
Cherokee	2,267	+65	50
Troup	1,957	+18	49
Glynn	1,948	+34	12
Douglas	1,853	+48	43
Forsyth	1,454	+40	16
Carroll	1,414	+22	42
Colquitt	1,377	+16	20
Columbia	1,323	+23	17
Clarke	1,306	+20	15
Houston	1,297	+42	36
Unknown	1,917		8

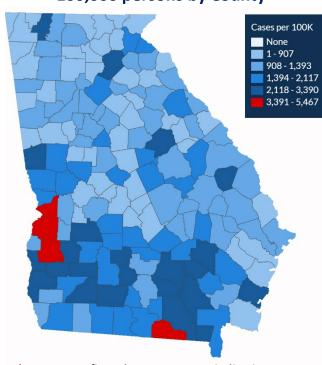
Based on patient county of residence when known *Change in cases from last report

Number in red indicates increase in cases

Cumulative Cases

	Positives	Fatalities
Georgia	152,302	3,335
U.S.	3,931,359	142,459
World	15,023,398	618,061

COVID-19 Confirmed Case Rate per 100,000 persons by County



^{*}Current Confirmed COVID-19 Hospitalizations: 3,179

Hot Topic

Governor Kemp Calls on Georgians to Do "Four Things for Four Weeks" to Stop COVID-19

Governor Brian Kemp and Georgia Department of Public Health (DPH) Commissioner, Dr. Kathleen Toomey, are calling on all Georgians to implement "Four Things for Four Weeks" into their daily routines to flatten the curve and slow the spread of COVID-19.

- 1) Wear a mask when out in public or when you cannot keep distance inside.
- 2) Practice physical distancing six feet from those you don't live with.
- 3) Wash your hands for 20 seconds several times throughout the day with soap and warm water.
- 4) Follow the Executive Order and heed the guidance provided by public health officials.

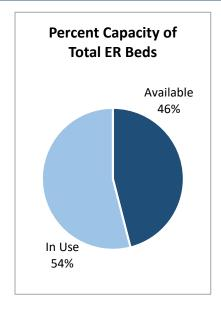
Fatality Statistics						
Average Age 73.4 years old						
Age Range	17 to 90+ years old					
Male	1,704					
Female	1,626					
Unknown	5					

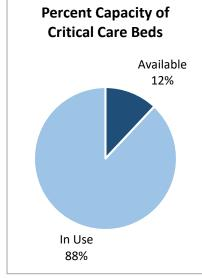
References

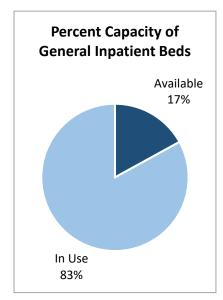
www.DoINeedaCOVID19Test.com www.dph.georgia.gov www.gema.ga.gov www.cdc.gov www.coronavirus.gov

^{***}Does not include persons under investigation for COVID-19

*** Pulled from DPH's 2:50 p.m. Status Report







Adult Ventilator Statistics						
Capacity	2,806					
In Use	1,190 (42%)					
Availability	1,616 (58%)					

	ER Beds			Critic	Critical Care Beds		General Inpatient Beds		
	Сар	Use	Avail	Сар	Use	Avail	Сар	Use	Avail
Region A	133	33	100	46	39	7	464	272	192
Region B	185	70	115	147	132	15	825	690	135
Region C	224	105	119	158	135	23	807	761	46
Region D	995	760	235	1,199	1,045	154	4,713	4,006	707
Region E	142	37	105	70	62	8	633	556	77
Region F	304	161	143	227	213	14	1,472	1,332	140
Region G	231	119	112	190	153	37	1,291	1,012	279
Region H	89	32	57	40	37	3	274	177	97
Region I	142	98	44	101	93	8	686	609	77
Region J	326	152	174	264	234	30	1,081	824	257
Region K	161	58	103	140	102	38	803	589	214
Region L	108	26	82	73	68	5	508	379	129
Region M	84	27	57	58	50	8	293	217	76
Region N	251	151	100	217	213	4	1,196	1,063	133
TOTALS	3,375	1,829	1,546	2,930	2,576	354	15,046	12,487	2,559





Published July 23, 2020 3:38 pm

Changes are in RED

Situation Report #126

Most Impacted Counties

Counties Cases *Change Fatalities Fulton 14,673 +504 356 Gwinnett 14,442 +343 209 DeKalb 10,480 +277 199 Cobb 9,380 +414 276 Hall 4,706 +86 69 Chatham 3,928 +205 44 Clayton 3,737 +107 89 Muscogee 3,642 +92 72 Richmond 2,524 +87 73 Bibb 2,507 +117 49 Lowndes 2,495 +151 23 Whitfield 2,479 +69 23 Dougherty 2,411 +46 159 Henry 2,389 +88 37 Cherokee 2,312 +45 50 Glynn 2,008 +60 13 Troup 1,999 +42 50 Douglas 1,914 +61				
Gwinnett 14,442 +343 209 DeKalb 10,480 +277 199 Cobb 9,380 +414 276 Hall 4,706 +86 69 Chatham 3,928 +205 44 Clayton 3,737 +107 89 Muscogee 3,642 +92 72 Richmond 2,524 +87 73 Bibb 2,507 +117 49 Lowndes 2,495 +151 23 Whitfield 2,479 +69 23 Dougherty 2,411 +46 159 Henry 2,389 +88 37 Cherokee 2,312 +45 50 Glynn 2,008 +60 13 Troup 1,999 +42 50 Douglas 1,914 +61 44 Forsyth 1,499 +45 16 Carroll 1,452 +38 42 Colquitt 1,368 +71 36 Columbia<	Counties	Cases	*Change	Fatalities
DeKalb 10,480 +277 199 Cobb 9,380 +414 276 Hall 4,706 +86 69 Chatham 3,928 +205 44 Clayton 3,737 +107 89 Muscogee 3,642 +92 72 Richmond 2,524 +87 73 Bibb 2,507 +117 49 Lowndes 2,495 +151 23 Whitfield 2,479 +69 23 Dougherty 2,411 +46 159 Henry 2,389 +88 37 Cherokee 2,312 +45 50 Glynn 2,008 +60 13 Troup 1,999 +42 50 Douglas 1,914 +61 44 Forsyth 1,499 +45 16 Carroll 1,452 +38 42 Colquitt 1,368 +71 36	Fulton	14,673	+504	356
Cobb 9,380 +414 276 Hall 4,706 +86 69 Chatham 3,928 +205 44 Clayton 3,737 +107 89 Muscogee 3,642 +92 72 Richmond 2,524 +87 73 Bibb 2,507 +117 49 Lowndes 2,495 +151 23 Whitfield 2,479 +69 23 Dougherty 2,411 +46 159 Henry 2,389 +88 37 Cherokee 2,312 +45 50 Glynn 2,008 +60 13 Troup 1,999 +42 50 Douglas 1,914 +61 44 Forsyth 1,499 +45 16 Carroll 1,452 +38 42 Colquitt 1,368 +71 36 Houston 1,368 +71 36 Columbia 1,361 +38 17 Clarke	Gwinnett	14,442	+343	209
Hall 4,706 +86 69 Chatham 3,928 +205 44 Clayton 3,737 +107 89 Muscogee 3,642 +92 72 Richmond 2,524 +87 73 Bibb 2,507 +117 49 Lowndes 2,495 +151 23 Whitfield 2,479 +69 23 Dougherty 2,411 +46 159 Henry 2,389 +88 37 Cherokee 2,312 +45 50 Glynn 2,008 +60 13 Troup 1,999 +42 50 Douglas 1,914 +61 44 Forsyth 1,499 +45 16 Carroll 1,452 +38 42 Colquitt 1,383 +6 20 Houston 1,368 +71 36 Columbia 1,361 +38 17 Clarke 1,356 +50 15	DeKalb	10,480	+277	199
Chatham 3,928 +205 44 Clayton 3,737 +107 89 Muscogee 3,642 +92 72 Richmond 2,524 +87 73 Bibb 2,507 +117 49 Lowndes 2,495 +151 23 Whitfield 2,479 +69 23 Dougherty 2,411 +46 159 Henry 2,389 +88 37 Cherokee 2,312 +45 50 Glynn 2,008 +60 13 Troup 1,999 +42 50 Douglas 1,914 +61 44 Forsyth 1,499 +45 16 Carroll 1,452 +38 42 Colquitt 1,383 +6 20 Houston 1,368 +71 36 Columbia 1,361 +38 17 Clarke 1,356 +50 15	Cobb	9,380	+414	276
Clayton 3,737 +107 89 Muscogee 3,642 +92 72 Richmond 2,524 +87 73 Bibb 2,507 +117 49 Lowndes 2,495 +151 23 Whitfield 2,479 +69 23 Dougherty 2,411 +46 159 Henry 2,389 +88 37 Cherokee 2,312 +45 50 Glynn 2,008 +60 13 Troup 1,999 +42 50 Douglas 1,914 +61 44 Forsyth 1,499 +45 16 Carroll 1,452 +38 42 Colquitt 1,383 +6 20 Houston 1,368 +71 36 Columbia 1,361 +38 17 Clarke 1,356 +50 15	Hall	4,706	+86	69
Muscogee 3,642 +92 72 Richmond 2,524 +87 73 Bibb 2,507 +117 49 Lowndes 2,495 +151 23 Whitfield 2,479 +69 23 Dougherty 2,411 +46 159 Henry 2,389 +88 37 Cherokee 2,312 +45 50 Glynn 2,008 +60 13 Troup 1,999 +42 50 Douglas 1,914 +61 44 Forsyth 1,499 +45 16 Carroll 1,452 +38 42 Colquitt 1,383 +6 20 Houston 1,368 +71 36 Columbia 1,361 +38 17 Clarke 1,356 +50 15	Chatham	3,928	+205	44
Richmond 2,524 +87 73 Bibb 2,507 +117 49 Lowndes 2,495 +151 23 Whitfield 2,479 +69 23 Dougherty 2,411 +46 159 Henry 2,389 +88 37 Cherokee 2,312 +45 50 Glynn 2,008 +60 13 Troup 1,999 +42 50 Douglas 1,914 +61 44 Forsyth 1,499 +45 16 Carroll 1,452 +38 42 Colquitt 1,383 +6 20 Houston 1,368 +71 36 Columbia 1,361 +38 17 Clarke 1,356 +50 15	Clayton	3,737	+107	89
Bibb 2,507 +117 49 Lowndes 2,495 +151 23 Whitfield 2,479 +69 23 Dougherty 2,411 +46 159 Henry 2,389 +88 37 Cherokee 2,312 +45 50 Glynn 2,008 +60 13 Troup 1,999 +42 50 Douglas 1,914 +61 44 Forsyth 1,499 +45 16 Carroll 1,452 +38 42 Colquitt 1,383 +6 20 Houston 1,368 +71 36 Columbia 1,361 +38 17 Clarke 1,356 +50 15	Muscogee	3,642	+92	72
Lowndes 2,495 +151 23 Whitfield 2,479 +69 23 Dougherty 2,411 +46 159 Henry 2,389 +88 37 Cherokee 2,312 +45 50 Glynn 2,008 +60 13 Troup 1,999 +42 50 Douglas 1,914 +61 44 Forsyth 1,499 +45 16 Carroll 1,452 +38 42 Colquitt 1,383 +6 20 Houston 1,368 +71 36 Columbia 1,361 +38 17 Clarke 1,356 +50 15	Richmond	2,524	+87	73
Whitfield 2,479 +69 23 Dougherty 2,411 +46 159 Henry 2,389 +88 37 Cherokee 2,312 +45 50 Glynn 2,008 +60 13 Troup 1,999 +42 50 Douglas 1,914 +61 44 Forsyth 1,499 +45 16 Carroll 1,452 +38 42 Colquitt 1,383 +6 20 Houston 1,368 +71 36 Columbia 1,361 +38 17 Clarke 1,356 +50 15	Bibb	2,507	+117	49
Dougherty 2,411 +46 159 Henry 2,389 +88 37 Cherokee 2,312 +45 50 Glynn 2,008 +60 13 Troup 1,999 +42 50 Douglas 1,914 +61 44 Forsyth 1,499 +45 16 Carroll 1,452 +38 42 Colquitt 1,383 +6 20 Houston 1,368 +71 36 Columbia 1,361 +38 17 Clarke 1,356 +50 15	Lowndes	2,495	+151	23
Henry 2,389 +88 37 Cherokee 2,312 +45 50 Glynn 2,008 +60 13 Troup 1,999 +42 50 Douglas 1,914 +61 44 Forsyth 1,499 +45 16 Carroll 1,452 +38 42 Colquitt 1,383 +6 20 Houston 1,368 +71 36 Columbia 1,361 +38 17 Clarke 1,356 +50 15	Whitfield	2,479	+69	23
Cherokee 2,312 +45 50 Glynn 2,008 +60 13 Troup 1,999 +42 50 Douglas 1,914 +61 44 Forsyth 1,499 +45 16 Carroll 1,452 +38 42 Colquitt 1,383 +6 20 Houston 1,368 +71 36 Columbia 1,361 +38 17 Clarke 1,356 +50 15	Dougherty	2,411	+46	159
Glynn 2,008 +60 13 Troup 1,999 +42 50 Douglas 1,914 +61 44 Forsyth 1,499 +45 16 Carroll 1,452 +38 42 Colquitt 1,383 +6 20 Houston 1,368 +71 36 Columbia 1,361 +38 17 Clarke 1,356 +50 15	Henry	2,389	+88	37
Troup 1,999 +42 50 Douglas 1,914 +61 44 Forsyth 1,499 +45 16 Carroll 1,452 +38 42 Colquitt 1,383 +6 20 Houston 1,368 +71 36 Columbia 1,361 +38 17 Clarke 1,356 +50 15	Cherokee	2,312	+45	50
Douglas 1,914 +61 44 Forsyth 1,499 +45 16 Carroll 1,452 +38 42 Colquitt 1,383 +6 20 Houston 1,368 +71 36 Columbia 1,361 +38 17 Clarke 1,356 +50 15	Glynn	2,008	+60	13
Forsyth 1,499 +45 16 Carroll 1,452 +38 42 Colquitt 1,383 +6 20 Houston 1,368 +71 36 Columbia 1,361 +38 17 Clarke 1,356 +50 15	Troup	1,999	+42	50
Carroll 1,452 +38 42 Colquitt 1,383 +6 20 Houston 1,368 +71 36 Columbia 1,361 +38 17 Clarke 1,356 +50 15	Douglas	1,914	+61	44
Colquitt 1,383 +6 20 Houston 1,368 +71 36 Columbia 1,361 +38 17 Clarke 1,356 +50 15	Forsyth	1,499	+45	16
Houston 1,368 +71 36 Columbia 1,361 +38 17 Clarke 1,356 +50 15	Carroll	1,452	+38	42
Columbia 1,361 +38 17 Clarke 1,356 +50 15	Colquitt	1,383	+6	20
Clarke 1,356 +50 15	Houston	1,368	+71	36
	Columbia	1,361	+38	17
Unknown 2,223 4	Clarke	1,356	+50	15
	Unknown	2,223		4

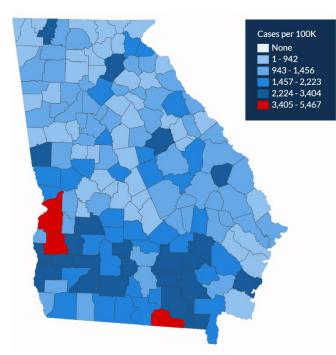
Based on patient county of residence when known *Change in cases from last report

Number in red indicates increase in cases

Cumulative Cases

	Positives	Fatalities
Georgia	156,588	3,360
U.S.	3,998,259	143,701
World	15,317,997	625,852

COVID-19 Confirmed Case Rate per 100,000 persons by County



^{*}Current Confirmed COVID-19 Hospitalizations: 3,157

Hot Topic

Governor Kemp Calls on Georgians to Do "Four Things for Four Weeks" to Stop COVID-19

Governor Brian Kemp and Georgia Department of Public Health (DPH) Commissioner, Dr. Kathleen Toomey, are calling on all Georgians to implement "Four Things for Four Weeks" into their daily routines to flatten the curve and slow the spread of COVID-19.

- 1) Wear a mask when out in public or when you cannot keep distance inside.
- 2) Practice physical distancing six feet from those you don't live with.
- Wash your hands for 20 seconds several times throughout the day with soap and warm water.
- 4) Follow the Executive Order and heed the guidance provided by public health officials.

Fatality Statistics						
Average Age	73.4 years old					
Age Range	17 to 90+ years old					
Male	1,715					
Female	1,642					
Unknown	3					

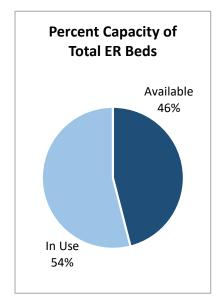
References

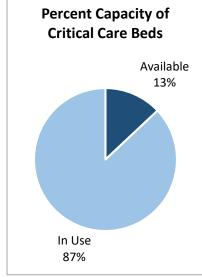
www.DolNeedaCOVID19Test.com www.dph.georgia.gov www.gema.ga.gov www.cdc.gov www.coronavirus.gov

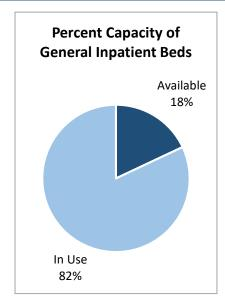
COVID-19 Hotline (844) 442-2681

^{**}Does not include persons under investigation for COVID-19

*** Pulled from DPH's 2:50 p.m. Status Report







Adult Ventilator Statistics						
Capacity	2,805					
In Use	1,209 (43%)					
Availability	1,596 (57%)					

	1	ER Beds		Critic	al Care E	Beds	Genera	l Inpatien	t Beds
	Сар	Use	Avail	Сар	Use	Avail	Сар	Use	Avail
Region A	133	21	112	49	38	11	464	253	211
Region B	185	69	116	147	131	16	792	677	115
Region C	224	107	117	158	140	18	807	759	48
Region D	984	711	273	1,202	1,054	148	4,713	3,981	732
Region E	142	53	89	70	65	5	633	555	78
Region F	304	166	138	228	216	12	1,492	1,313	179
Region G	231	156	75	190	142	48	1,291	1,027	264
Region H	89	32	57	40	37	3	276	163	113
Region I	142	86	56	106	86	20	686	583	103
Region J	326	121	205	264	223	41	1,075	831	244
Region K	161	59	102	140	93	47	788	594	194
Region L	108	45	63	73	69	4	508	367	141
Region M	84	36	48	58	49	9	293	207	86
Region N	283	160	123	211	200	11	1,217	1,050	167
TOTALS	3,396	1,822	1,574	2,936	2,543	393	15,035	12,360	2,675





Published July 24, 2020 3:30 pm

Changes are in RED

Situation Report #127

Most Impacted Counties

Counties	Cases	*Change	Fatalities
Fulton	15,221	+548	365
Gwinnett	14,801	+359	213
DeKalb	10,767	+287	204
Cobb	9,717	+337	282
Hall	4,789	+83	70
Chatham	4,068	+140	44
Clayton	3,838	+101	90
Muscogee	3,700	+58	74
Bibb	2,614	+107	51
Richmond	2,579	+55	74
Lowndes	2,563	+68	23
Whitfield	2,539	+60	22
Henry	2,479	+90	38
Dougherty	2,428	+17	160
Cherokee	2,364	+52	51
Glynn	2,049	+41	19
Troup	2,027	+28	52
Douglas	1,970	+56	45
Forsyth	1,556	+57	16
Carroll	1,478	+26	42
Houston	1,430	+62	36
Clarke	1,396	+40	15
Columbia	1,395	+34	18
Colquitt	1,391	+8	21
Unknown	2,109		6

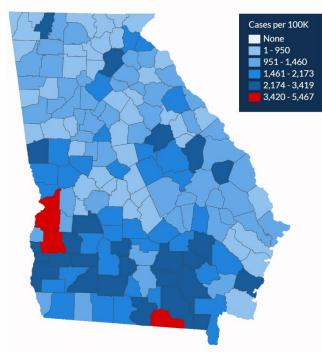
Based on patient county of residence when known *Change in cases from last report

Number in red indicates increase in cases

Cumulative Cases

	Positives	Fatalities
Georgia	161,401	3,442
U.S.	4,073,243	144,780
World	15,594,551	635,086

COVID-19 Confirmed Case Rate per 100,000 persons by County



^{*}Current Confirmed COVID-19 Hospitalizations: 3,135

Hot Topic

Governor Kemp Calls on Georgians to Do "Four Things for Four Weeks" to Stop COVID-19

Governor Brian Kemp and Georgia Department of Public Health (DPH) Commissioner, Dr. Kathleen Toomey, are calling on all Georgians to implement "Four Things for Four Weeks" into their daily routines to flatten the curve and slow the spread of COVID-19.

- 1) Wear a mask when out in public or when you cannot keep distance inside.
- Practice physical distancing six feet from those you don't live with.
- Wash your hands for 20 seconds several times throughout the day with soap and warm water.
- 4) Follow the Executive Order and heed the guidance provided by public health officials.

Fatality Statistics							
Average Age 73.5 years old							
Age Range	17 to 90+ years old						
Male	1,764						
Female	1,674						
Unknown	4						

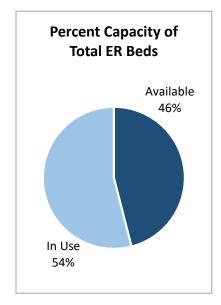
References

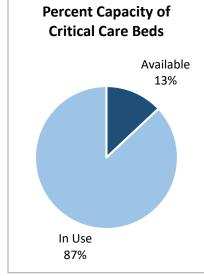
www.DoINeedaCOVID19Test.com www.dph.georgia.gov www.gema.ga.gov www.cdc.gov www.coronavirus.gov

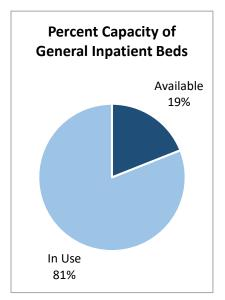
COVID-19 Hotline (844) 442-2681

^{**}Does not include persons under investigation for COVID-19

*** Pulled from DPH's 2:50 p.m. Status Report







Adult Ventilator Statistics						
Capacity	2,811					
In Use	1,254 (45%)					
Availability	1,557 (55%)					

		ER Beds		Critic	al Care E	Beds	Genera	l Inpatien	t Beds
	Сар	Use	Avail	Сар	Use	Avail	Сар	Use	Avail
Region A	133	45	88	49	40	9	464	239	225
Region B	185	66	119	147	122	25	792	579	213
Region C	224	92	132	158	140	18	807	745	62
Region D	981	653	328	1,202	1,051	151	4,714	3,953	761
Region E	142	55	87	70	70	0	633	542	91
Region F	306	196	110	226	212	14	1,486	1,303	183
Region G	231	167	64	190	145	45	1,291	1,057	234
Region H	89	33	56	40	37	3	272	174	98
Region I	142	81	61	106	89	17	686	604	82
Region J	326	152	174	272	242	30	1,075	793	282
Region K	161	51	110	142	91	51	788	575	213
Region L	108	45	63	73	69	4	508	366	142
Region M	84	33	51	58	52	6	293	217	76
Region N	283	148	135	218	210	8	1,214	1,080	134
TOTALS	3,395	1,817	1,578	2,951	2,570	381	15,023	12,227	2,796





Published July 25, 2020 4:15 pm

Changes are in RED

Situation Report #128

Most Impacted Counties

		* 01	
Counties	Cases	*Change	Fatalities
Fulton	15,649	+428	372
Gwinnett	15,134	+333	216
DeKalb	11,025	+258	206
Cobb	10,009	+292	287
Hall	4,845	+56	71
Chatham	4,154	+86	48
Clayton	3,948	+110	92
Muscogee	3,781	+81	75
Richmond	2,660	+81	74
Bibb	2,721	+107	52
Lowndes	2,608	+45	25
Whitfield	2,571	+32	22
Henry	2,547	+68	38
Dougherty	2,451	+23	162
Cherokee	2,419	+55	52
Glynn	2,083	+34	19
Troup	2,069	+42	52
Douglas	2,027	+57	46
Forsyth	1,597	+41	16
Carroll	1,511	+33	42
Houston	1,466	+36	40
Clarke	1,439	+43	15
Columbia	1,439	+44	18
Colquitt	1,405	+14	21
Unknown	2,057		7

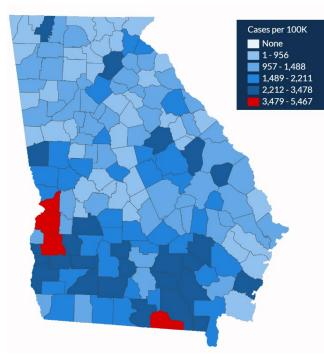
Based on patient county of residence when known *Change in cases from last report

Number in red indicates increase in cases

Cumulative Cases

	Positives	Fatalities
Georgia	165,188	3,495
U.S.	4,150,299	146,082
World	15,881,427	641,273

COVID-19 Confirmed Case Rate per 100,000 persons by County



^{*}Current Confirmed COVID-19 Hospitalizations: 3,094

Hot Topic

Governor Kemp Calls on Georgians to Do "Four Things for Four Weeks" to Stop COVID-19

Governor Brian Kemp and Georgia Department of Public Health (DPH) Commissioner, Dr. Kathleen Toomey, are calling on all Georgians to implement "Four Things for Four Weeks" into their daily routines to flatten the curve and slow the spread of COVID-19.

- 1) Wear a mask when out in public or when you cannot keep distance inside.
- 2) Practice physical distancing six feet from those you don't live with.
- 3) Wash your hands for 20 seconds several times throughout the day with soap and warm water.
- 4) Follow the Executive Order and heed the guidance provided by public health officials.

Fatality Statistics			
Average Age 73.5 years old			
Age Range	17 to 90+ years old		
Male	1,791		
Female	1,701		
Unknown	3		

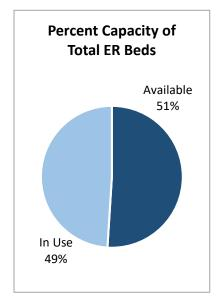
References

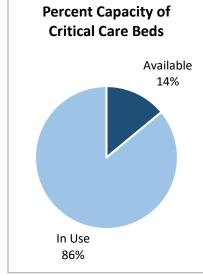
www.DoINeedaCOVID19Test.com www.dph.georgia.gov www.gema.ga.gov www.cdc.gov www.coronavirus.gov

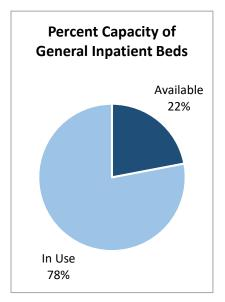
COVID-19 Hotline (844) 442-2681

^{***}Does not include persons under investigation for COVID-19

*** Pulled from DPH's 2:50 p.m. Status Report







Adult Ventilator Statistics			
Capacity	2,818		
In Use	1,253 (44%)		
Availability	1,565 (56%)		

	ER Beds		ER Beds Critical Care Beds		Beds	General Inpatient Beds			
	Сар	Use	Avail	Сар	Use	Avail	Сар	Use	Avail
Region A	133	37	96	49	40	9	464	224	240
Region B	185	21	164	147	125	22	792	586	206
Region C	224	97	127	158	126	32	807	673	134
Region D	973	631	342	1,187	1,016	171	4,710	3,774	936
Region E	142	83	59	70	59	11	633	490	143
Region F	306	202	104	226	211	15	1,477	1,264	213
Region G	231	129	102	190	148	42	1,291	985	306
Region H	89	22	67	40	38	2	272	167	105
Region I	142	78	64	106	83	23	686	592	94
Region J	326	125	201	272	248	24	1,065	753	312
Region K	161	50	111	132	94	38	775	551	224
Region L	108	32	76	73	68	5	508	368	140
Region M	84	27	57	58	53	5	293	203	90
Region N	283	130	153	216	209	7	1,196	1,068	128
TOTALS	3,387	1,664	1,723	2,924	2,518	406	14,969	11,698	3,271





Published July 26, 2020 4:00 pm

Changes are in RED

Situation Report #129

Most Impacted Counties

Counties	Cases	*Change	Fatalities
Fulton	15,843	+194	372
Gwinnett	15,315	+181	216
DeKalb	11,159	+134	207
Cobb	10,120	+111	287
Hall	4,860	+15	71
Chatham	4,261	+107	48
Clayton	4,002	+54	92
Muscogee	3,840	+59	75
Richmond	2,815	+155	74
Bibb	2,689	-32	53
Lowndes	2,645	+37	25
Whitfield	2,643	+72	22
Henry	2,591	+44	38
Dougherty	2,459	+8	162
Cherokee	2,453	+34	52
Glynn	2,097	+14	20
Troup	2,085	+16	52
Douglas	2,057	+30	46
Forsyth	1,617	+20	16
Carroll	1,542	+31	42
Columbia	1,495	+56	18
Houston	1,476	+10	40
Clarke	1,449	+10	15
Colquitt	1,419	+14	21
Unknown	2,099		6

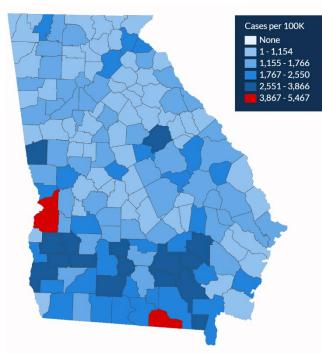
Based on patient county of residence when known *Change in cases from last report

Number in red indicates increase in cases

Cumulative Cases

	Positives	Fatalities
Georgia	167,953	3,498
U.S.	4,212,057	146,732
World	16,128,334	646,812

COVID-19 Confirmed Case Rate per 100,000 persons by County



^{*}Current Confirmed COVID-19 Hospitalizations: 3,079

Hot Topic

Governor Kemp Calls on Georgians to Do "Four Things for Four Weeks" to Stop COVID-19

Governor Brian Kemp and Georgia Department of Public Health (DPH) Commissioner, Dr. Kathleen Toomey, are calling on all Georgians to implement "Four Things for Four Weeks" into their daily routines to flatten the curve and slow the spread of COVID-19.

- 1) Wear a mask when out in public or when you cannot keep distance inside.
- 2) Practice physical distancing six feet from those you don't live with.
- 3) Wash your hands for 20 seconds several times throughout the day with soap and warm water.
- 4) Follow the Executive Order and heed the guidance provided by public health officials.

Fatality Statistics				
Average Age	73.5 years old			
Age Range	17 to 90+ years old			
Male	1,793			
Female	1,702			
Unknown	3			

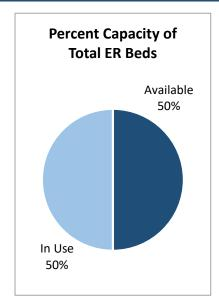
References

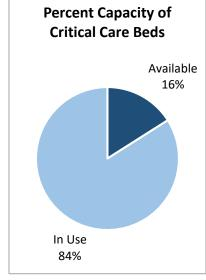
www.DolNeedaCOVID19Test.com www.dph.georgia.gov www.gema.ga.gov www.cdc.gov www.coronavirus.gov

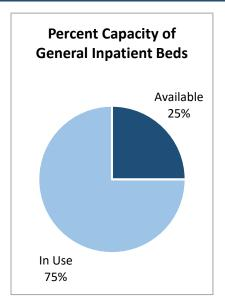
COVID-19 Hotline (844) 442-2681

^{***}Does not include persons under investigation for COVID-19

*** Pulled from DPH's 2:50 p.m. Status Report







Adult Ventilator Statistics			
Capacity	2,806		
In Use	1,198 (43%)		
Availability	1,608 (57%)		

		ER Beds		Critic	al Care E	Beds	Genera	l Inpatien	t Beds
	Сар	Use	Avail	Сар	Use	Avail	Сар	Use	Avail
Region A	133	68	65	49	39	10	464	226	238
Region B	185	50	135	147	125	22	780	563	217
Region C	224	97	127	158	134	24	807	653	154
Region D	979	573	406	1,193	986	207	4,703	3,597	1,106
Region E	142	85	57	70	60	10	633	477	156
Region F	306	204	102	229	212	17	1,489	1,221	268
Region G	231	109	122	190	151	39	1,291	932	359
Region H	89	29	60	40	38	2	277	175	102
Region I	142	78	64	109	85	24	676	572	104
Region J	326	140	186	272	241	31	1,065	706	359
Region K	161	41	120	133	97	36	769	552	217
Region L	108	35	73	73	67	6	508	348	160
Region M	84	30	54	72	53	19	293	201	92
Region N	283	155	128	219	206	13	1,208	993	215
TOTALS	3,393	1,694	1,699	2,954	2,494	460	14,963	11,216	3,747





Published July 27, 2020 3:32 pm

Changes are in RED

Situation Report #130

Most Impacted Counties

Counties	Cases	*Change	Fatalities
Fulton	16,073	+230	371
Gwinnett	15,534	+219	216
DeKalb	11,281	+122	207
Cobb	10,240	+120	288
Hall	4,924	+64	71
Chatham	4,382	+121	48
Clayton	4,063	+61	92
Muscogee	3,893	+53	75
Richmond	2,903	+88	74
Bibb	2,731	+42	53
Whitfield	2,726	+83	23
Lowndes	2,668	+23	25
Henry	2,630	+39	38
Cherokee	2,481	+28	52
Dougherty	2,476	+17	162
Glynn	2,127	+30	22
Troup	2,090	+5	52
Douglas	2,078	+21	46
Forsyth	1,641	+24	16
Carroll	1,587	+45	42
Columbia	1,548	+53	18
Houston	1,497	+21	41
Clarke	1,475	+26	15
Colquitt	1,426	+7	21
Unknown	2,202		6

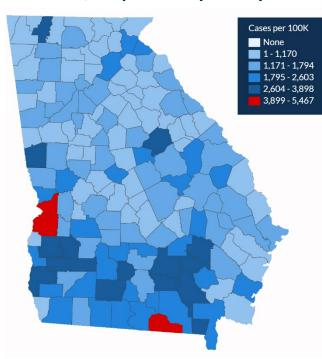
Based on patient county of residence when known *Change in cases from last report

Number in red indicates increase in cases

Cumulative Cases

	Positives	Fatalities
Georgia	170,843	3,509
U.S.	4,266,116	147,209
World	16,330,977	650,097

COVID-19 Confirmed Case Rate per 100,000 persons by County



^{*}Current Confirmed COVID-19 Hospitalizations: 3,181

Hot Topic

Governor Kemp Calls on Georgians to Do "Four Things for Four Weeks" to Stop COVID-19

Governor Brian Kemp and Georgia Department of Public Health (DPH) Commissioner, Dr. Kathleen Toomey, are calling on all Georgians to implement "Four Things for Four Weeks" into their daily routines to flatten the curve and slow the spread of COVID-19.

- 1) Wear a mask when out in public or when you cannot keep distance inside.
- 2) Practice physical distancing six feet from those you don't live with.
- 3) Wash your hands for 20 seconds several times throughout the day with soap and warm water.
- 4) Follow the Executive Order and heed the guidance provided by public health officials.

Fatality Statistics				
Average Age	73.4 years old			
Age Range	17 to 90+ years old			
Male	1,799			
Female	1,707			
Unknown	3			

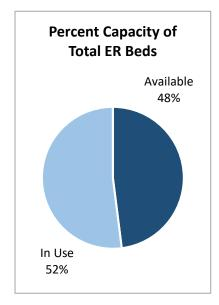
References

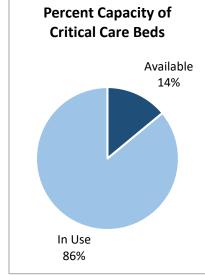
www.DolNeedaCOVID19Test.com www.dph.georgia.gov www.gema.ga.gov www.cdc.gov www.coronavirus.gov

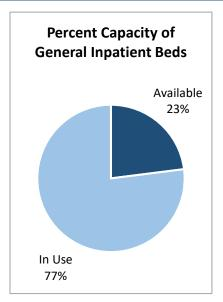
COVID-19 Hotline (844) 442-2681

^{***}Does not include persons under investigation for COVID-19

*** Pulled from DPH's 2:50 p.m. Status Report







Adult Ventilator Statistics			
Capacity	2,867		
In Use	1,251 (44%)		
Availability	1,616 (56%)		

	ER Beds			Critic	Critical Care Beds		General Inpatient Beds		
	Сар	Use	Avail	Сар	Use	Avail	Сар	Use	Avail
Region A	133	66	67	49	40	9	464	223	241
Region B	185	38	147	147	123	24	780	628	152
Region C	224	86	138	158	146	12	807	702	105
Region D	1,007	655	352	1,193	993	200	4,703	3,530	1,173
Region E	142	64	78	70	70	0	633	497	136
Region F	306	198	108	230	207	23	1,483	1,280	203
Region G	231	110	121	190	159	31	1,291	943	348
Region H	89	46	43	40	36	4	263	177	86
Region I	142	65	77	109	94	15	658	578	80
Region J	326	172	154	272	247	25	1,065	802	263
Region K	161	58	103	133	95	38	771	558	213
Region L	108	39	69	73	71	2	508	347	161
Region M	84	48	36	72	51	21	293	179	114
Region N	283	144	139	219	206	13	1,175	975	200
TOTALS	3,421	1,789	1,632	2,955	2,538	417	14,894	11,419	3,475





Published July 28, 2020 3:40 pm

Changes are in RED

Situation Report #131

Most Impacted Counties

	•		
Counties	Cases	*Change	Fatalities
Fulton	16,482	+409	373
Gwinnett	15,915	+381	217
DeKalb	11,494	+213	208
Cobb	10,453	+213	292
Hall	5,017	+93	71
Chatham	4,505	+123	55
Clayton	4,151	+88	94
Muscogee	3,976	+83	76
Richmond	3,073	+170	75
Whitfield	2,812	+72	24
Bibb	2,798	+81	56
Henry	2,696	+57	39
Lowndes	2,687	+28	27
Cherokee	2,579	+98	52
Dougherty	2,493	+17	166
Glynn	2,183	+56	23
Douglas	2,109	+31	46
Troup	2,117	+27	53
Forsyth	1,691	+50	17
Carroll	1,619	+32	42
Columbia	1,615	+67	18
Houston	1,533	+36	42
Clarke	1,507	+32	15
Colquitt	1,430	+4	21
Unknown	2,334		7

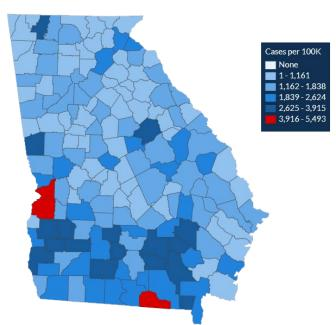
Based on patient county of residence when known *Change in cases from last report

Number in red indicates increase in cases

Cumulative Cases

	Positives	Fatalities
Georgia	175,052	3,563
U.S.	4,309,230	148,298
World	16,540,137	655,300

COVID-19 Confirmed Case Rate per 100,000 persons by County



^{*}Current Confirmed COVID-19 Hospitalizations: 3,157

Hot Topic

Governor Kemp Calls on Georgians to Do "Four Things for Four Weeks" to Stop COVID-19

Governor Brian Kemp and Georgia Department of Public Health (DPH) Commissioner, Dr. Kathleen Toomey, are calling on all Georgians to implement "Four Things for Four Weeks" into their daily routines to flatten the curve and slow the spread of COVID-19.

- 1) Wear a mask when out in public or when you cannot keep distance inside.
- 2) Practice physical distancing six feet from those you don't live with.
- Wash your hands for 20 seconds several times throughout the day with soap and warm water.
- 4) Follow the Executive Order and heed the guidance provided by public health officials.

Fatality Statistics						
Average Age 73.4 years old						
Age Range	17 to 90+ years old					
Male	1,829					
Female	1,731					
Unknown	3					

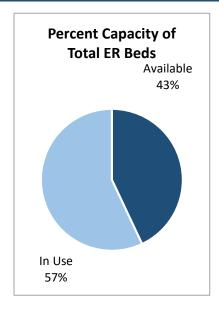
References

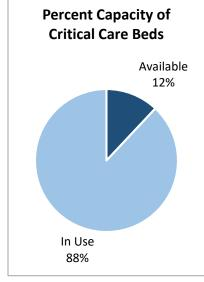
www.DoINeedaCOVID19Test.com www.dph.georgia.gov www.gema.ga.gov www.cdc.gov www.coronavirus.gov

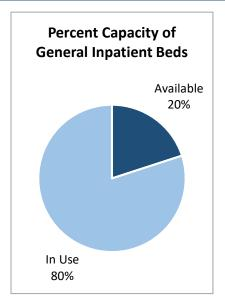
COVID-19 Hotline (844) 442-2681

^{***}Does not include persons under investigation for COVID-19

*** Pulled from DPH's 2:50 p.m. Status Report







Adult Ventilator Statistics								
Capacity	2,848							
In Use	1,270 (45%)							
Availability	1,578 (55%)							

	ER Beds			Critic	Critical Care Beds			General Inpatient Beds		
	Сар	Use	Avail	Сар	Use	Avail	Сар	Use	Avail	
Region A	133	46	87	49	42	7	464	229	235	
Region B	185	36	149	147	131	16	806	657	149	
Region C	224	87	137	158	144	14	807	724	83	
Region D	1,007	739	268	1,196	1,012	184	4,702	3,769	933	
Region E	142	73	69	70	69	1	633	553	80	
Region F	306	210	96	230	214	16	1,481	1,336	145	
Region G	231	134	97	190	156	34	1,291	999	292	
Region H	89	39	50	40	39	1	271	201	70	
Region I	142	74	68	105	92	13	671	576	95	
Region J	326	194	132	272	243	29	1,065	847	218	
Region K	161	55	106	129	94	35	771	564	207	
Region L	108	47	61	73	68	5	508	361	147	
Region M	84	34	50	72	58	14	293	186	107	
Region N	283	173	110	226	220	6	1,202	1,039	163	
TOTALS	3,421	1,941	1,480	2,957	2,588	369	14,965	12,041	2,924	





Published July 29, 2020 4:10 pm

Changes are in RED

Situation Report #132

Most Impacted Counties

inge Fatalities
85 381
40 223
85 213
00 297
48 72
55 57
7 95
80
27 77
52 58
24
39
.8 27
.4 53
0 167
.6 25
.9 46
.3 53
9 18
4 19
4 42
9 42
0 16
2 29
6

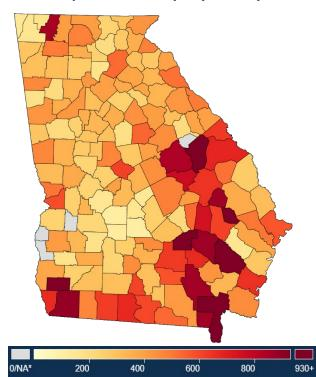
Based on patient county of residence when known *Change in cases from last report

Number in red indicates increase in cases

Cumulative Cases

	Positives	Fatalities
Georgia	178,323	3,642
U.S.	4,390,491	149,961
World	16,824,259	662,222

COVID-19 Reported Cases per 100,000 People Last 14 Days by County



*Current Confirmed COVID-19 Hospitalizations: 3,188

Hot Topic

Situation Report Map Change

Following changes made to the Georgia DPH Daily Status Report Dashboard, the map on this report has been changed from a map of cumulative confirmed cases per 100,000 people to a map of reported cases per 100,000 people in the last 14 days. This change will provide Georgians with more information regarding recent trends in their area. The cumulative confirmed cases per 100,000 people map is still available on the Georgia DPH's Daily Status Report Dashboard.

Fatality Statistics							
Average Age	73.4 years old						
Age Range	17 to 90+ years old						
Male	1,875						
Female	1,764						
Unknown	3						

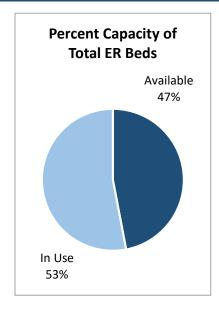
References

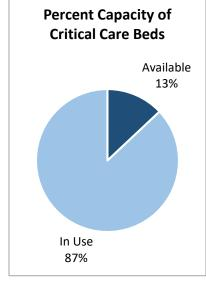
www.DolNeedaCOVID19Test.com www.dph.georgia.gov www.gema.ga.gov www.cdc.gov www.coronavirus.gov

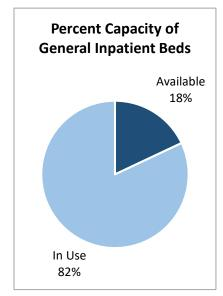
COVID-19 Hotline

^{**}Does not include persons under investigation for COVID-19

*** Pulled from DPH's 2:50 p.m. Status Report







Adult Ventilator Statistics							
Capacity	2,851						
In Use	1,215 (43%)						
Availability	1,636 (57%)						

	ER Beds			Critic	Critical Care Beds			General Inpatient Beds		
	Сар	Use	Avail	Сар	Use	Avail	Сар	Use	Avail	
Region A	133	41	92	49	42	7	464	251	213	
Region B	185	54	131	158	139	19	786	683	103	
Region C	224	88	136	158	150	8	807	741	66	
Region D	1,007	666	341	1,196	1,017	179	4,733	3,845	888	
Region E	142	57	85	70	65	5	633	560	73	
Region F	306	193	113	232	216	16	1,475	1,337	138	
Region G	231	112	119	178	148	30	1,291	1,013	278	
Region H	89	59	30	40	39	1	276	208	68	
Region I	142	74	68	103	92	11	660	583	77	
Region J	326	166	160	274	233	41	1,065	826	239	
Region K	161	48	113	133	96	37	771	570	201	
Region L	108	32	76	73	69	4	508	390	118	
Region M	84	36	48	72	59	13	289	206	83	
Region N	283	177	106	229	219	10	1,204	1,050	154	
TOTALS	3,421	1,803	1,618	2,965	2,584	381	14,962	12,263	2,699	





Published July 30, 2020 4:10 pm

Changes are in RED

Situation Report #133

Most Impacted Counties

Counties	Cases	*Change	Fatalities
Fulton	17,286	+419	383
Gwinnett	16,711	+456	228
DeKalb	11,916	+237	213
Cobb	10,920	+267	297
Hall	5,272	+107	72
Chatham	4,707	+117	66
Clayton	4,339	+91	95
Muscogee	4,137	+93	80
Richmond	3,334	+134	77
Bibb	2,997	+103	58
Whitfield	2,961	+80	24
Henry	2,841	+90	39
Lowndes	2,825	+81	26
Cherokee	2,687	+64	53
Dougherty	2,554	+31	167
Glynn	2,236	+27	26
Douglas	2,203	+45	47
Troup	2,140	+10	54
Forsyth	1,796	+66	19
Columbia	1,739	+50	19
Carroll	1,675	+22	43
Houston	1,627	+55	44
Clarke	1,591	+34	16
Newton	1,503	+48	29
Unknown	2,279		7

Based on patient county of residence when known

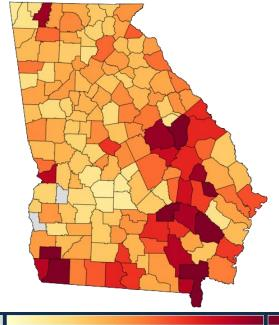
Number in red indicates increase in cases

Cumulative Cases

	Positives	Fatalities
Georgia	182,286	3,671
U.S.	4,464,906	151,496
World	17,116,702	668,949

COVID-19 Reported Cases per 100,000 People Last 14 Days by County

Rates may not be accurate when case counts are <5 and are not presented.





*Current Confirmed COVID-19 Hospitalizations: 3,200

*** Pulled from DPH's 2:50 p.m. Status Report

Hot Topic

GEMA/HS donates additional PPE supplies to USG

The University System of Georgia (USG) this week is receiving additional personal protective equipment (PPE) and other supplies from the GEMA/HS which will be provided to its 26 institutions ahead of next month's return to on-campus instruction.

These supplies continue to help ensure all of Georgia's 26 public universities and colleges are well stocked for the coming academic year. Last week, USG announced the system had already sent a total of 835,400 masks and 1,161 cases of disinfecting wipes to campuses across the state. Including the supplies being delivered this week, the total number of masks being provided to USG campuses currently totals more than 1.8 million.

Fatality Statistics				
Average Age	73.4 years old			
Age Range	17 to 90+ years old			
Male	1,894			
Female	1,775			
Unknown	2			

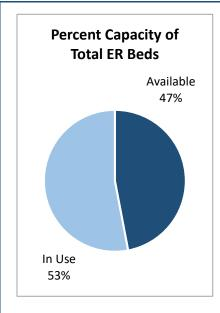
References

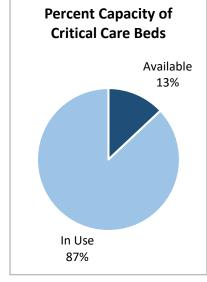
www.DoINeedaCOVID19Test.com www.dph.georgia.gov www.gema.ga.gov www.cdc.gov www.coronavirus.gov

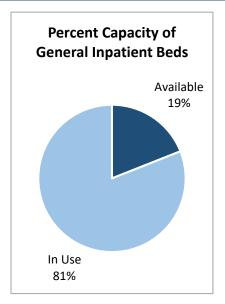
COVID-19 Hotline

^{*}Change in cases from last report

^{**}Does not include persons under investigation for COVID-19








Adult Ventilat	Adult Ventilator Statistics				
Capacity	2,853				
In Use	1,250 (44%)				
Availability	1,603 (56%)				

	ا	ER Beds		Critic	al Care E	Beds	Genera	l Inpatien	t Beds
'	Сар	Use	Avail	Сар	Use	Avail	Сар	Use	Avail
Region A	133	36	97	49	41	8	464	238	226
Region B	185	44	141	158	141	17	804	596	208
Region C	224	124	100	158	144	14	798	758	40
Region D	1,007	641	366	1,198	1,010	188	4,705	3,863	842
Region E	142	55	87	75	74	1	633	555	78
Region F	306	191	115	233	217	16	1,497	1,362	135
Region G	231	141	90	178	152	26	1,291	987	304
Region H	89	55	34	40	39	1	276	209	67
Region I	142	75	67	103	88	15	652	561	91
Region J	326	174	152	274	240	34	1,065	838	227
Region K	161	48	113	133	98	35	766	580	186
Region L	108	41	67	73	69	4	508	386	122
Region M	84	42	42	72	65	7	311	192	119
Region N	283	145	138	228	221	7	1,208	1,074	134
TOTALS	3,421	1,814	1,607	2,972	2,599	373	15,005	12,206	2,799





Published July 31, 2020 3:35 pm

Changes are in RED

Situation Report #134

Most Impacted Counties

Counties	Cases	*Change	Fatalities
Fulton	17,646	+360	389
Gwinnett	17,130	+419	238
DeKalb	12,127	+211	222
Cobb	11,206	+286	297
Hall	5,372	+100	77
Chatham	4,808	+101	67
Clayton	4,413	+74	97
Muscogee	4,201	+64	81
Richmond	3,482	+148	79
Whitfield	3,061	+100	25
Bibb	3,052	+55	59
Henry	2,895	+54	40
Lowndes	2,894	+69	31
Cherokee	2,743	+56	54
Dougherty	2,571	+17	168
Glynn	2,250	+14	28
Douglas	2,245	+42	48
Troup	2,158	+18	58
Forsyth	1,858	+62	19
Columbia	1,793	+54	19
Houston	1,714	+87	46
Carroll	1,687	+12	46
Clarke	1,665	+74	17
Bartow	1,545	+50	55
Unknown	2,311		6
	-	+50	

Based on patient county of residence when known *Change in cases from last report

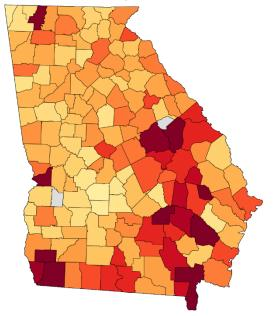
Number in red indicates increase in cases

Cumulative Cases

	Positives	Fatalities
Georgia	186,352	3,752
U.S.	4,536,240	152,878
World	17,401,496	674,038

COVID-19 Reported Cases per 100,000 People Last 14 Days by County

Rates may not be accurate when case counts are <5 and are not presented.





*Current Confirmed COVID-19 Hospitalizations: 3,155

*** Pulled from DPH's 2:50 p.m. Status Report

Hot Topic

Georgia World Congress Center Surge Beds to Re-Open, State Partners with Grady to Coordinate COVID-19 Patients Statewide

Governor Brian Kemp announced that the Georgia World Congress Center (GWCC) is scheduled to reopen and begin receiving COVID-19 patients on Monday, August 3rd. With a total capacity of 120 beds, the facility will house an initial surge of 60 beds and increase based on need.

Grady Memorial Hospital will serve as the lead hospital for clinical oversight for the 120 bed facility. Furthermore, to ensure hospitals and healthcare providers can quickly identify hospital bed capacity for COVID-19 patients statewide, the state is partnering with Grady Health System to expand and renew the existing Regional Coordinating Center (RCC) as the Georgia Coordinating Center (GCC).

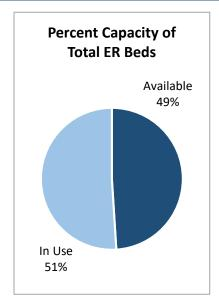
Fatality Statistics				
Average Age	73.3 years old			
Age Range	17 to 90+ years old			
Male	1,940			
Female	1,809			
Unknown	3			

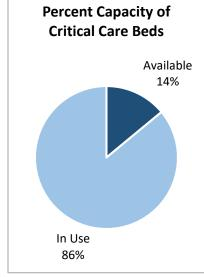
References

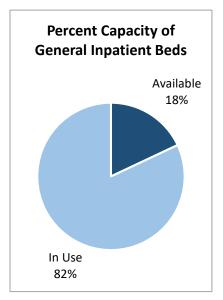
www.DolNeedaCOVID19Test.com www.dph.georgia.gov www.gema.ga.gov www.cdc.gov www.coronavirus.gov

COVID-19 Hotline

^{**}Does not include persons under investigation for COVID-19







Adult Ventilator Statistics				
Capacity	2,850			
In Use	1,214 (43%)			
Availability	1,636 (57%)			

	ا	ER Beds		Critic	al Care E	Beds	Genera	l Inpatien	t Beds
	Сар	Use	Avail	Сар	Use	Avail	Сар	Use	Avail
Region A	133	32	101	49	40	9	464	248	216
Region B	185	32	153	158	132	26	804	668	136
Region C	224	114	110	158	142	16	798	755	43
Region D	1,007	649	358	1,195	984	211	4,701	3,833	868
Region E	142	44	98	70	65	5	666	547	119
Region F	306	218	88	232	220	12	1,494	1,363	131
Region G	231	122	109	178	157	21	1,291	1,006	285
Region H	89	34	55	40	37	3	276	208	68
Region I	142	77	65	103	92	11	652	578	74
Region J	326	140	186	274	243	31	1,061	855	206
Region K	161	63	98	133	97	36	766	582	184
Region L	108	36	72	73	68	5	508	369	139
Region M	84	47	37	72	62	10	311	190	121
Region N	283	135	148	226	212	14	1,195	1,048	147
TOTALS	3,421	1,743	1,678	2,961	2,551	410	14,987	12,250	2,737





Published August 1, 2020 5:10 pm

Changes are in RED

Situation Report #135

Most Impacted Counties

Counties	Cases	*Change	Fatalities
Fulton	17,858	+212	398
Gwinnett	17,511	+381	240
DeKalb	12,348	+221	225
Cobb	11,436	+230	298
Hall	5,482	+110	79
Chatham	4,911	+103	67
Clayton	4,468	+55	100
Muscogee	4,259	+58	82
Richmond	3,588	+106	83
Whitfield	3,135	+74	26
Bibb	3,107	+55	61
Henry	2,954	+59	41
Lowndes	2,931	+37	32
Cherokee	2,791	+48	56
Dougherty	2,589	+18	168
Glynn	2,281	+31	29
Douglas	2,279	+34	49
Troup	2,159	+1	63
Forsyth	1,898	+40	19
Columbia	1,848	+55	19
Houston	1,746	+32	49
Carroll	1,701	+14	47
Clarke	1,694	+29	17
Bartow	1,583	+38	59
Unknown	2,377		6

Based on patient county of residence when known

*Change in cases from last report

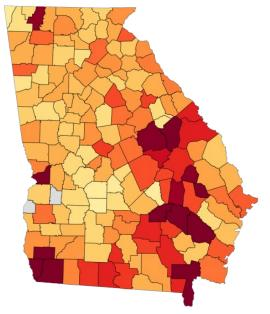
Number in red indicates increase in cases

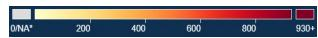
Cumulative Cases

	Positives	Fatalities
Georgia	190,012	3,825
U.S.	4,603,170	153,989
World	17,639,185	680,575

COVID-19 Reported Cases per 100,000 People Last 14 Days by County

Rates may not be accurate when case counts are <5 and are not presented.





*Current Confirmed COVID-19 Hospitalizations: 3,095

*** Pulled from DPH's 2:50 p.m. Status Report

Hot Topic

Governor Kemp Extends Public Health State of Emergency, Renews COVID-19 Restrictions

Governor Brian P. Kemp signed two executive orders extending the Public Health State of Emergency and existing COVID-19 safety measures on July 31.

Executive Order 07.31.20.01 extends the Public Health State of Emergency through 11:59 p.m. on September 10. The Public Health State of Emergency allows for enhanced coordination across government and the private sector for supply procurement, comprehensive testing, and healthcare capacity. The order runs through 11:59 p.m. on August 15.

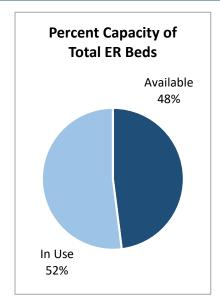
Fatality Statistics				
Average Age	73.3 years old			
Age Range	17 to 90+ years old			
Male	1,976			
Female	1,846			
Unknown	3			

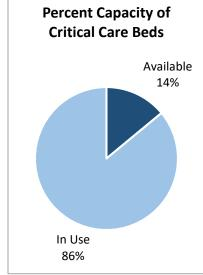
References

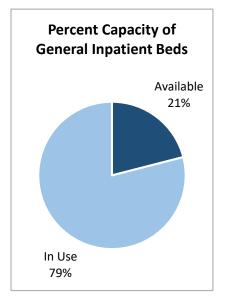
www.DoINeedaCOVID19Test.com www.dph.georgia.gov www.gema.ga.gov www.cdc.gov www.coronavirus.gov

COVID-19 Hotline

^{**}Does not include persons under investigation for COVID-19







Adult Ventilator Statistics						
Capacity	2,860					
In Use	1,181 (41%)					
Availability	1,679 (59%)					

	ER Beds			Critic	Critical Care Beds			General Inpatient Beds		
	Сар	Use	Avail	Сар	Use	Avail	Сар	Use	Avail	
Region A	133	51	82	50	41	9	464	278	186	
Region B	185	54	131	158	126	32	804	614	190	
Region C	224	125	99	158	141	17	798	764	34	
Region D	1,007	592	415	1,200	1,000	200	4,707	3,746	961	
Region E	142	86	56	70	60	10	666	509	157	
Region F	306	203	103	229	215	14	1,484	1,271	213	
Region G	231	136	95	178	155	23	1,279	947	332	
Region H	89	47	42	40	37	3	276	198	78	
Region I	142	75	67	103	95	8	652	585	67	
Region J	326	128	198	274	238	36	1,061	773	288	
Region K	161	47	114	129	93	36	784	572	212	
Region L	108	32	76	73	69	4	508	350	158	
Region M	84	39	45	72	60	12	311	199	112	
Region N	283	156	127	226	215	11	1,187	1,026	161	
TOTALS	3,421	1,771	1,650	2,960	2,545	415	14,981	11,832	3,149	





Published August 2, 2020 5:10 pm

Changes are in RED

Situation Report #136

Most Impacted Counties

Counties	Cases	*Change	Fatalities
Fulton	18079	+221	398
Gwinnett	17781	+270	240
DeKalb	12476	+128	225
Cobb	11690	+254	298
Hall	5523	+41	79
Chatham	4960	+49	67
Clayton	4518	+50	101
Muscogee	4307	+48	82
Richmond	3719	+131	83
Whitfield	3204	+69	27
Bibb	3150	+43	61
Henry	2987	+33	42
Lowndes	2971	+40	32
Cherokee	2853	+62	56
Dougherty	2602	+13	168
Douglas	2317	+38	49
Glynn	2311	+30	34
Troup	2169	+10	63
Forsyth	1926	+28	20
Columbia	1919	+71	19
Houston	1785	+39	49
Carroll	1737	+36	47
Clarke	1717	+23	17
Bartow	1607	+24	60
Unknown	2,471		6

Based on patient county of residence when known *Change in cases from last report

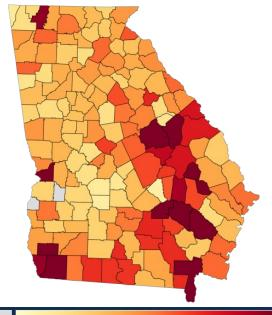
Number in red indicates increase in cases

Cumulative Cases

	Positives	Fatalities
Georgia	193,177	3,840
U.S.	4,657,207	154,779
World	17,864,492	679,838

COVID-19 Reported Cases per 100,000 People Last 14 Days by County

Rates may not be accurate when case counts are <5 and are not presented.





*Current Confirmed COVID-19 Hospitalizations: 3,069

*** Pulled from DPH's 2:50 p.m. Status Report

Hot Topic

Governor Kemp Extends Public Health State of Emergency, Renews COVID-19 Restrictions

Governor Brian P. Kemp signed two executive orders extending the Public Health State of Emergency and existing COVID-19 safety measures on July 31.

Executive Order 07.31.20.01 extends the Public Health State of Emergency through 11:59 p.m. on September 10. The Public Health State of Emergency allows for enhanced coordination across government and the private sector for supply procurement, comprehensive testing, and healthcare capacity. The order runs through 11:59 p.m. on August 15.

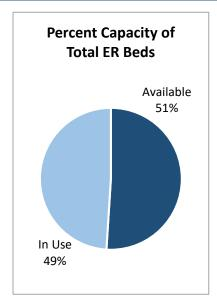
Fatality Statistics						
Average Age 73.3 years old						
Age Range	17 to 90+ years old					
Male	1,987					
Female	1,850					
Unknown	3					

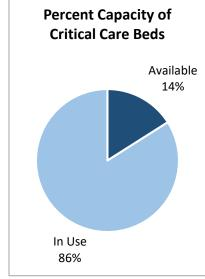
References

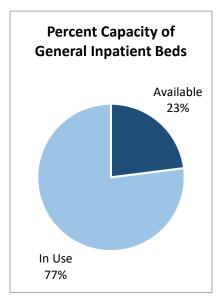
www.DoINeedaCOVID19Test.com www.dph.georgia.gov www.gema.ga.gov www.cdc.gov www.coronavirus.gov

COVID-19 Hotline

^{**}Does not include persons under investigation for COVID-19







Adult Ventilator Statistics						
Capacity	2,855					
In Use	1,197 (42%)					
Availability	1,658 (58%)					

	ER Beds			Critic	Critical Care Beds			General Inpatient Beds		
	Сар	Use	Avail	Сар	Use	Avail	Сар	Use	Avail	
Region A	133	32	101	50	38	12	464	215	249	
Region B	185	76	109	158	121	37	804	641	163	
Region C	224	97	127	158	138	20	798	736	62	
Region D	1,007	585	422	1,205	985	220	4,702	3,633	1,069	
Region E	142	55	87	70	61	9	666	477	189	
Region F	306	182	124	229	214	15	1,480	1,333	147	
Region G	231	135	96	178	141	37	1,279	940	339	
Region H	89	41	48	40	37	3	270	207	63	
Region I	142	77	65	103	87	16	660	543	117	
Region J	326	134	192	274	234	40	1,061	810	251	
Region K	161	58	103	129	93	36	784	552	232	
Region L	108	39	69	73	63	10	508	345	163	
Region M	84	42	42	72	57	15	311	191	120	
Region N	283	121	162	221	214	7	1,177	972	205	
TOTALS	3,421	1,674	1,747	2,960	2,483	477	14,964	11,595	3,369	





Published August 3, 2020 3:38 pm

Changes are in RED

Situation Report #137

Most Impacted Counties

Counties	Cases	*Change	Fatalities
Fulton	18,224	+145	398
Gwinnett	17,927	+146	240
DeKalb	12,604	+128	225
Cobb	11,844	+154	298
Hall	5,547	+24	79
Chatham	5,051	+91	67
Clayton	4,557	+39	101
Muscogee	4,368	+61	82
Richmond	3,786	+67	83
Whitfield	3,232	+28	27
Bibb	3,214	+64	61
Henry	3,019	+32	42
Lowndes	2,985	+14	32
Cherokee	2,885	+32	56
Dougherty	2,621	+19	169
Douglas	2,331	+14	49
Glynn	2,330	+19	34
Troup	2,175	+6	63
Columbia	1,969	+50	19
Forsyth	1,942	+16	20
Houston	1,802	+17	49
Carroll	1,756	+19	47
Clarke	1,741	+24	17
Bartow	1,618	+11	60
Unknown	2,549		6

Based on patient county of residence when known *Change in cases from last report

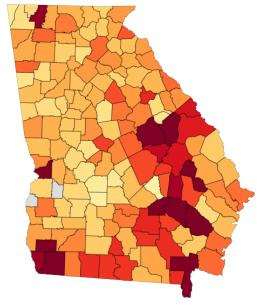
Number in red indicates increase in cases

Cumulative Cases

	Positives	Fatalities
Georgia	195,435	3,842
U.S.	4,687,828	155,062
World	18,147,574	690,573

COVID-19 Reported Cases per 100,000 People Last 14 Days by County

Rates may not be accurate when case counts are <5 and are not presented.





^{*}Current Confirmed COVID-19 Hospitalizations: 3,111

*** Pulled from DPH's 2:50 p.m. Status Report

Hot Topic

Governor Kemp Extends Public Health State of Emergency, Renews COVID-19 Restrictions

Governor Brian P. Kemp signed two executive orders extending the Public Health State of Emergency and existing COVID-19 safety measures on July 31.

Executive Order 07.31.20.01 extends the Public Health State of Emergency through 11:59 p.m. on September 10. The Public Health State of Emergency allows for enhanced coordination across government and the private sector for supply procurement, comprehensive testing, and healthcare capacity. The order runs through 11:59 p.m. on August 15.

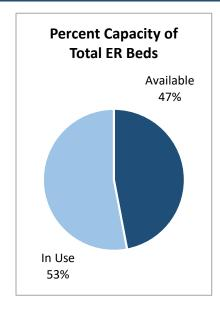
Fatality Statistics						
Average Age 73.3 years old						
Age Range	17 to 90+ years old					
Male	1,988					
Female	1,852					
Unknown	2					

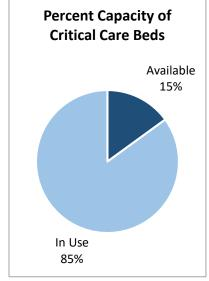
References


www.DoINeedaCOVID19Test.com www.dph.georgia.gov www.gema.ga.gov www.cdc.gov www.coronavirus.gov

COVID-19 Hotline

^{**}Does not include persons under investigation for COVID-19







Adult Ventilator Statistics						
Capacity	2,863					
In Use	1,192 (42%)					
Availability	1,671 (58%)					

	ER Beds			Critical Care Beds			General Inpatient Beds		
	Сар	Use	Avail	Сар	Use	Avail	Сар	Use	Avail
Region A	133	40	93	50	39	11	464	261	203
Region B	185	44	141	158	125	33	804	636	168
Region C	224	114	110	158	136	22	798	725	73
Region D	1,007	625	382	1,203	990	213	4,699	3,629	1,070
Region E	142	68	74	70	63	7	668	476	192
Region F	306	182	124	231	209	22	1,487	1,339	148
Region G	231	139	92	178	145	33	1,254	959	295
Region H	89	49	40	40	38	2	278	220	58
Region I	142	73	69	103	83	20	669	545	124
Region J	326	184	142	274	239	35	1,061	791	270
Region K	161	68	93	102	94	8	781	551	230
Region L	108	40	68	73	63	10	508	358	150
Region M	84	29	55	58	53	5	311	210	101
Region N	283	165	118	227	222	5	1,178	970	208
TOTALS	3,421	1,820	1,601	2,925	2,499	426	14,960	11,670	3,290





Published August 4, 2020 4:18 pm

Changes are in RED

Situation Report #138

Most Impacted Counties

Counties	Cases	*Change	Fatalities
Fulton	18,566	+342	406
Gwinnett	18,201	+274	240
DeKalb	12,760	+156	229
Cobb	12,135	+291	304
Hall	5,657	+110	86
Chatham	5,210	+159	66
Clayton	4,626	+69	102
Muscogee	4,390	+22	83
Richmond	3,840	+54	84
Whitfield	3,272	+40	27
Bibb	3,265	+51	62
Henry	3,055	+36	44
Lowndes	3,007	+22	34
Cherokee	2,976	+91	57
Dougherty	2,631	+10	169
Douglas	2,400	+69	50
Glynn	2,359	+29	38
Troup	2,193	+18	64
Columbia	2,008	+39	21
Forsyth	1,984	+42	22
Houston	1,817	+15	51
Clarke	1,794	+53	17
Carroll	1,760	+4	47
Bartow	1,675	+57	61
Unknown	2,534		6

Based on patient county of residence when known *Change in cases from last report

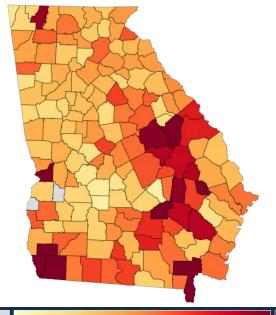
Number in red indicates increase in cases

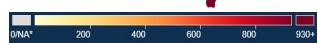
Cumulative Cases

	Positives	Fatalities
Georgia	197,948	3,921
U.S.	4,742,277	156,133
World	18,364,694	695,848

COVID-19 Reported Cases per 100,000 People Last 14 Days by County

Rates may not be accurate when case counts are <5 and are not presented.





^{*}Current Confirmed COVID-19 Hospitalizations: 3,094

*** Pulled from DPH's 2:50 p.m. Status Report

Hot Topic

Governor Kemp Extends Public Health State of Emergency, Renews COVID-19 Restrictions

Governor Brian P. Kemp signed two executive orders extending the Public Health State of Emergency and existing COVID-19 safety measures on July 31.

Executive Order 07.31.20.01 extends the Public Health State of Emergency through 11:59 p.m. on September 10. The Public Health State of Emergency allows for enhanced coordination across government and the private sector for supply procurement, comprehensive testing, and healthcare capacity. The order runs through 11:59 p.m. on August 15.

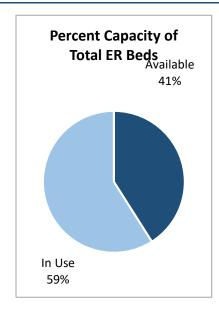
Fatality Statistics					
Average Age	73.3 years old				
Age Range	17 to 90+ years old				
Male	2,023				
Female	1,895				
Unknown	3				

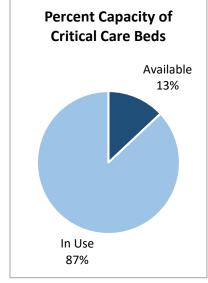
References

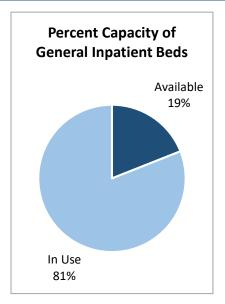
www.DoINeedaCOVID19Test.com www.dph.georgia.gov www.gema.ga.gov www.cdc.gov www.coronavirus.gov

COVID-19 Hotline

^{**}Does not include persons under investigation for COVID-19







Adult Ventilator Statistics					
Capacity	2,863				
In Use	1,217 (43%)				
Availability	1,646 (57%)				

		ER Beds		Critic	al Care E	Beds	Genera	ıl Inpatien	t Beds
	Сар	Use	Avail	Сар	Use	Avail	Сар	Use	Avail
Region A	133	47	86	49	42	7	464	291	173
Region B	185	33	152	158	125	33	787	631	156
Region C	224	120	104	158	141	17	799	755	44
Region D	1,007	920	87	1,209	1,022	187	4,783	3,729	1,054
Region E	142	57	85	70	69	1	667	519	148
Region F	306	172	134	229	209	20	1,479	1,392	87
Region G	231	138	93	178	140	38	1,254	987	267
Region H	89	50	39	40	37	3	278	230	48
Region I	142	51	91	100	99	1	668	539	129
Region J	330	173	157	274	243	31	1,061	872	189
Region K	161	66	95	102	95	7	781	582	199
Region L	108	40	68	73	70	3	508	396	112
Region M	84	40	44	72	60	12	311	203	108
Region N	283	130	153	228	213	15	1,183	1,018	165
TOTALS	3,425	2,037	1,388	2,940	2,565	375	15,023	12,144	2,879





Published August 5, 2020 3:40 pm

Changes are in RED

Situation Report #139

Most Impacted Counties

	rt iiiipat	ica cou	
Counties	Cases	*Change	Fatalities
Fulton	18,996	+430	407
Gwinnett	18,550	+349	241
DeKalb	12,998	+238	231
Cobb	12,489	+354	310
Hall	5,759	+102	86
Chatham	5,360	+150	73
Clayton	4,716	+90	102
Muscogee	4,455	+65	89
Richmond	3,921	+81	87
Bibb	3,353	+88	65
Whitfield	3,313	+41	28
Henry	3,138	+83	44
Cherokee	3,085	+109	57
Lowndes	3,032	+25	34
Dougherty	2,652	+21	169
Douglas	2,464	+64	50
Glynn	2,392	+33	42
Troup	2,213	+20	66
Columbia	2,050	+42	21
Forsyth	2,035	+51	22
Clarke	1,863	+69	17
Houston	1,847	+30	50
Carroll	1,779	+19	47
Bartow	1,735	+60	61
Unknown	2,545		10

Based on patient county of residence when known

*Change in cases from last report

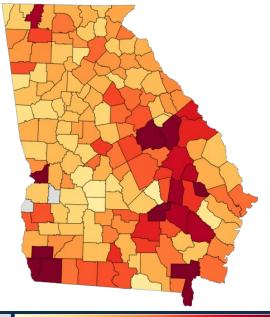
Number in red indicates increase in cases

Cumulative Cases

	Positives	Fatalities
Georgia	201,713	3,984
U.S.	4,793,950	157,416
World	18,614,542	702,330

COVID-19 Reported Cases per 100,000 People Last 14 Days by County

Rates may not be accurate when case counts are <5 and are not presented.





^{*}Current Confirmed COVID-19 Hospitalizations: 3,077

*** Pulled from DPH's 2:50 p.m. Status Report

Hot Topic

Governor Kemp Extends Public Health State of Emergency, Renews COVID-19 Restrictions

Governor Brian P. Kemp signed two executive orders extending the Public Health State of Emergency and existing COVID-19 safety measures on July 31.

Executive Order 07.31.20.01 extends the Public Health State of Emergency through 11:59 p.m. on September 10. The Public Health State of Emergency allows for enhanced coordination across government and the private sector for supply procurement, comprehensive testing, and healthcare capacity. The order runs through 11:59 p.m. on August 15.


Fatality Statistics					
Average Age	73.3 years old				
Age Range	17 to 90+ years old				
Male	2,059				
Female	1,920				
Unknown	5				

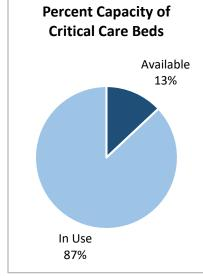
References

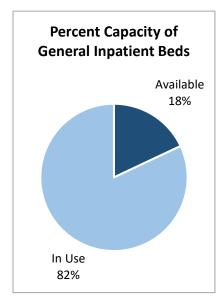
www.DoINeedaCOVID19Test.com www.dph.georgia.gov www.gema.ga.gov www.cdc.gov www.coronavirus.gov

COVID-19 Hotline

^{**}Does not include persons under investigation for COVID-19







Adult Ventilator Statistics					
Capacity	2,872				
In Use	1,255 (44%)				
Availability	1,617 (56%)				

		ER Beds		Critic	al Care E	Beds	Genera	l Inpatien	t Beds
	Сар	Use	Avail	Сар	Use	Avail	Сар	Use	Avail
Region A	133	42	91	49	41	8	464	294	170
Region B	185	45	140	158	129	29	781	636	145
Region C	224	128	96	158	130	28	799	760	39
Region D	1,007	711	296	1,208	1,041	167	4,787	3,828	959
Region E	142	49	93	70	68	2	667	570	97
Region F	306	155	151	229	215	14	1,477	1,411	66
Region G	231	118	113	178	144	34	1,254	995	259
Region H	89	46	43	40	39	1	277	234	43
Region I	142	54	88	94	77	17	675	553	122
Region J	330	172	158	274	234	40	1,061	872	189
Region K	161	58	103	103	92	11	780	573	207
Region L	108	39	69	73	71	2	508	410	98
Region M	84	31	53	72	60	12	312	200	112
Region N	283	136	147	229	218	11	1,225	1,036	189
TOTALS	3,425	1,784	1,641	2,935	2,559	376	15,067	12,372	2,695





Published August 6, 2020 3:31 pm

Changes are in RED

Situation Report #140

Most Impacted Counties

most impasted countries							
Counties	Cases	*Change	Fatalities				
Fulton	19,230	+234	410				
Gwinnett	18,854	+304	244				
DeKalb	13,237	+239	234				
Cobb	12,718	+229	313				
Hall	5,847	+88	88				
Chatham	5,441	+81	74				
Clayton	4,790	+74	103				
Muscogee	4,514	+59	90				
Richmond	3,984	+63	87				
Bibb	3,395	+42	66				
Whitfield	3,358	+45	28				
Henry	3,184	+46	44				
Cherokee	3,155	+70	58				
Lowndes	3,077	+45	37				
Dougherty	2,661	+9	170				
Douglas	2,493	+29	50				
Glynn	2,422	+30	42				
Troup	2,238	+25	67				
Columbia	2,088	+38	21				
Forsyth	2,084	+49	22				
Clarke	1,894	+31	18				
Houston	1,871	+24	51				
Carroll	1,811	+32	47				
Bartow	1,772	+37	61				
Unknown	2,472		9				

Based on patient county of residence when known *Change in cases from last report

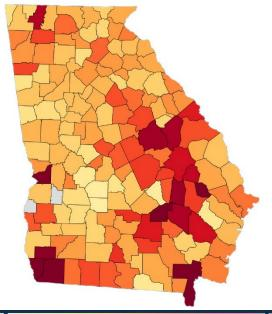
Number in red indicates increase in cases

Cumulative Cases

	Positives	Fatalities
Georgia	204,895	4,026
U.S.	4,852,749	159,407
World	18,895,712	710,110

COVID-19 Reported Cases per 100,000 People Last 14 Days by County

Rates may not be accurate when case counts are <5 and are not presented.





^{*}Current Confirmed COVID-19 Hospitalizations: 3,006

*** Pulled from DPH's 2:50 p.m. Status Report

Hot Topic

Governor Kemp Extends Public Health State of Emergency, Renews COVID-19 Restrictions

Governor Brian P. Kemp signed two executive orders extending the Public Health State of Emergency and existing COVID-19 safety measures on July 31.

Executive Order 07.31.20.01 extends the Public Health State of Emergency through 11:59 p.m. on September 10. The Public Health State of Emergency allows for enhanced coordination across government and the private sector for supply procurement, comprehensive testing, and healthcare capacity. The order runs through 11:59 p.m. on August 15.

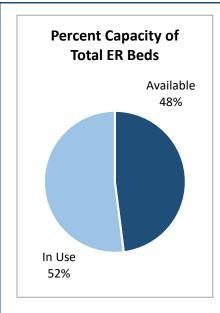
Fatality Statistics			
Average Age	73.2 years old		
Age Range	7 to 90+ years old		
Male	2,081		
Female	1,940		
Unknown	5		

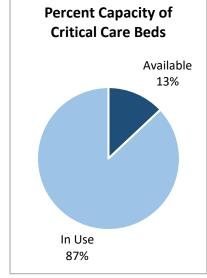
References

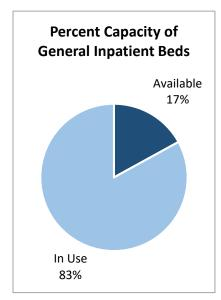
www.DoINeedaCOVID19Test.com www.dph.georgia.gov www.gema.ga.gov www.cdc.gov www.coronavirus.gov

COVID-19 Hotline

^{**}Does not include persons under investigation for COVID-19







Adult Ventilator Statistics			
Capacity	2,872		
In Use	1,249 (43%)		
Availability	1,623 (57%)		

	ER Beds		ER Beds Critical Care Beds		Beds	General Inpatient Beds			
	Сар	Use	Avail	Сар	Use	Avail	Сар	Use	Avail
Region A	133	32	101	49	41	8	464	264	200
Region B	185	32	153	158	134	24	776	616	160
Region C	224	104	120	158	145	13	799	772	27
Region D	1,007	691	316	1,217	1,044	173	4,788	3,972	816
Region E	142	70	72	70	65	5	667	560	107
Region F	306	166	140	231	214	17	1,478	1,410	68
Region G	231	107	124	178	140	38	1,254	1,018	236
Region H	89	48	41	40	38	2	277	228	49
Region I	142	59	83	94	82	12	683	545	138
Region J	330	189	141	274	230	44	1,061	876	185
Region K	161	44	117	107	92	15	780	560	220
Region L	108	37	71	73	69	4	508	400	108
Region M	90	45	45	73	61	12	331	178	153
Region N	283	152	131	219	212	7	1,212	1,063	149
TOTALS	3,431	1,776	1,655	2,941	2,567	374	15,078	12,462	2,616





Published August 7, 2020 5:00 pm

Changes are in RED

Situation Report #141

Most Impacted Counties

Counties	Cases	*Change	Fatalities
Fulton	19647	+417	420
Gwinnett	19187	+333	254
DeKalb	13509	+272	237
Cobb	13049	+331	317
Hall	5947	+100	92
Chatham	5526	+85	74
Clayton	4879	+89	105
Muscogee	4595	+81	94
Richmond	4121	+137	88
Bibb	3473	+78	67
Whitfield	3419	+61	29
Cherokee	3269	+114	61
Henry	3252	+68	47
Lowndes	3114	+37	40
Dougherty	2661	0	170
Douglas	2549	+56	50
Glynn	2450	+28	47
Troup	2257	+19	69
Forsyth	2143	+59	22
Columbia	2134	+46	22
Clarke	1968	+74	18
Houston	1898	+27	54
Carroll	1842	+31	49
Bartow	1816	+44	61
Unknown	2,472	+32	9

Based on patient county of residence when known *Change in cases from last report

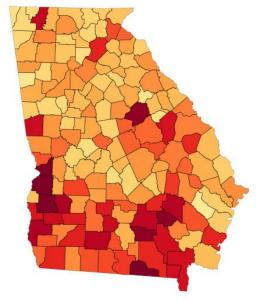
Number in red indicates increase in cases

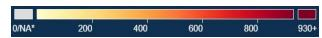
Cumulative Cases

	Positives	Fatalities
Georgia	209,004	4,117
U.S.	4,918,927	160,737
World	19,193,661	716,735

COVID-19 Reported Cases per 100,000 People Last 14 Days by County

Rates may not be accurate when case counts are <5 and are not presented.





^{*}Current Confirmed COVID-19 Hospitalizations: 2,981

*** Pulled from DPH's 2:50 p.m. Status Report

Mega-Testing Site

The Georgia Department of Public Health (DPH) in partnership with Governor Brian Kemp, U.S. Surgeon General Jerome Adams, GEMA/HS and Hartsfield-Jackson Atlanta International Airport announces the opening of a COVID-19 megatesting site. The mega-testing site which has the capacity to test 5,000 people a day is located at: 1800 Sullivan Road, College Park, Georgia, 30337. Monday-Friday, 9 a.m.- 5 p.m. from August 10-August 26 Testing is available to all Georgians regardless of symptoms, however appointments and online registrations are recommended.

To register online and to make an appointment, go to <u>doineedacovid19test.com</u> (Note: appointments limited to 500 on first day only).

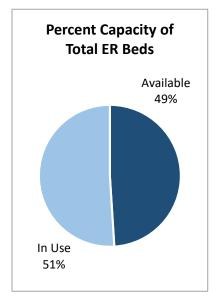
Fatality Statistics			
Average Age	73.2 years old		
Age Range	7 to 90+ years old		
Male	2,133		
Female	1,979		
Unknown	5		

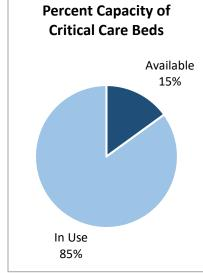
References

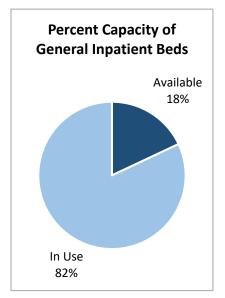
www.DoINeedaCOVID19Test.com www.dph.georgia.gov www.gema.ga.gov www.cdc.gov www.coronavirus.gov

COVID-19 Hotline

^{**}Does not include persons under investigation for COVID-19







Adult Ventilator Statistics			
Capacity	2,878		
In Use	1,218 (42%)		
Availability	1,660 (58%)		

	ER Beds		ER Beds Critical Care Beds		Beds	General Inpatient Beds			
	Сар	Use	Avail	Сар	Use	Avail	Сар	Use	Avail
Region A	133	44	89	49	37	12	464	274	190
Region B	185	93	92	158	130	28	776	557	219
Region C	224	96	128	158	143	15	799	778	21
Region D	1,007	637	370	1,225	992	233	4,800	3,992	808
Region E	142	57	85	70	66	4	667	585	82
Region F	306	225	81	233	212	21	1,487	1,387	100
Region G	231	96	135	178	142	36	1,254	1,004	250
Region H	89	29	60	40	40	0	277	232	45
Region I	142	56	86	94	82	12	675	533	142
Region J	330	140	190	274	221	53	1,061	882	179
Region K	161	75	86	107	91	16	782	550	232
Region L	108	41	67	73	69	4	508	406	102
Region M	90	28	62	73	61	12	331	174	157
Region N	283	137	146	222	212	10	1,189	1,056	133
TOTALS	3,431	1,754	1,677	2,954	2,485	456	15,078	12,348	2,660





Published August 8, 2020 5:00 pm

Changes are in RED

Situation Report #142

Most Impacted Counties

Counties	Cases	*Change	Fatalities
Fulton	20,049	+402	430
Gwinnett	19,548	+361	260
DeKalb	13,752	+243	237
Cobb	13,336	+287	319
Hall	6,035	+88	91
Chatham	5,665	+139	75
Clayton	4,952	+73	110
Muscogee	4,685	+90	96
Richmond	4,218	+97	90
Bibb	3,554	+81	68
Whitfield	3,496	+77	29
Cherokee	3,398	+129	63
Henry	3,320	+68	47
Lowndes	3,156	+42	44
Dougherty	2,684	+23	170
Douglas	2,602	+53	51
Glynn	2,487	+37	47
Troup	2,280	+23	69
Forsyth	2,224	+81	22
Columbia	2,188	+54	23
Clarke	2,027	+59	18
Houston	1,948	+50	58
Carroll	1,862	+20	49
Bartow	1,853	+37	62
Unknown	2,504		9

Based on patient county of residence when known *Change in cases from last report

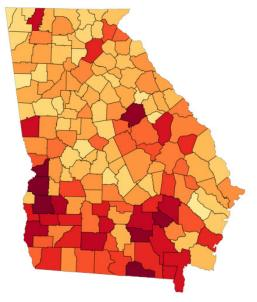
Number in red indicates increase in cases

Cumulative Cases

	Positives	Fatalities
Georgia	213,427	4,186
U.S.	4,971,190	161,906
World	19,474,377	722,937

COVID-19 Reported Cases per 100,000 People Last 14 Days by County

Rates may not be accurate when case counts are <5 and are not presented.





^{*}Current Confirmed COVID-19 Hospitalizations: 2,878

*** Pulled from DPH's 2:50 p.m. Status Report

Mega-Testing Site

The Georgia Department of Public Health (DPH) in partnership with Governor Brian Kemp, U.S. Surgeon General Jerome Adams, GEMA/HS and Hartsfield-Jackson Atlanta International Airport announces the opening of a COVID-19 megatesting site. The mega-testing site which has the capacity to test 5,000 people a day is located at: 1800 Sullivan Road, College Park, Georgia, 30337. Monday-Friday, 9 a.m.- 5 p.m. from August 10-August 26 Testing is available to all Georgians regardless of symptoms, however appointments and online registrations are recommended.

To register online and to make an appointment, go to <u>doineedacovid19test.com</u> (Note: appointments limited to 500 on first day only).


Fatality Statistics			
Average Age	73.1 years old		
Age Range	7 to 90+ years old		
Male	2,165		
Female	2,016		
Unknown	5		

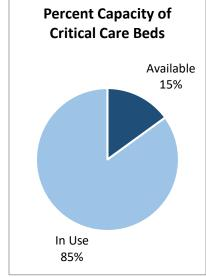
References

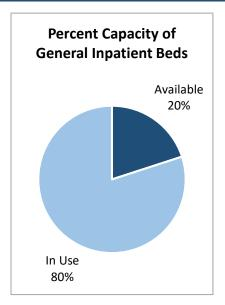
www.DoINeedaCOVID19Test.com www.dph.georgia.gov www.gema.ga.gov www.cdc.gov www.coronavirus.gov

COVID-19 Hotline

^{**}Does not include persons under investigation for COVID-19

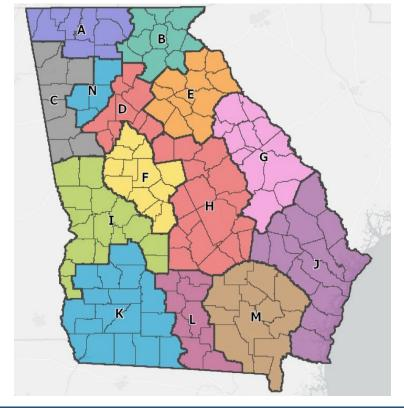






Adult Ventilator Statistics			
Capacity	2,875		
In Use	1,211 (42%)		
Availability	1,664 (58%)		

	ER Beds			Critical Care Beds			General Inpatient Beds		
	Сар	Use	Avail	Сар	Use	Avail	Сар	Use	Avail
Region A	133	34	99	49	40	9	464	255	209
Region B	185	32	153	158	133	25	776	624	152
Region C	224	144	80	158	137	21	794	703	91
Region D	1,007	593	414	1,215	1,001	214	4,775	3,859	916
Region E	142	52	90	70	63	7	667	575	92
Region F	306	184	122	231	211	20	1,487	1,356	131
Region G	231	105	126	178	140	38	1,254	996	258
Region H	89	20	69	40	40	0	277	202	75
Region I	142	56	86	94	79	15	669	516	153
Region J	330	160	170	274	238	36	1,061	852	209
Region K	161	91	70	108	93	15	770	538	232
Region L	108	49	59	73	68	5	508	382	126
Region M	90	33	57	73	61	12	331	171	160
Region N	283	126	157	220	210	10	1,223	1,068	155
TOTALS	3,431	1,679	1,752	2,941	2,514	427	15,056	12,097	2,959





Published August 9, 2020 5:00 pm

Changes are in RED

Situation Report #143

Most Impacted Counties

Counties	Cases	*Change	Fatalities
Fulton	20276	+227	430
Gwinnett	19808	+260	260
DeKalb	13923	+171	237
Cobb	13564	+228	319
Hall	6080	+45	91
Chatham	5703	+38	75
Clayton	5006	+54	110
Muscogee	4748	+63	96
Richmond	4355	+137	90
Bibb	3616	+62	68
Whitfield	3527	+31	30
Cherokee	3462	+64	63
Henry	3364	+44	47
Lowndes	3178	+22	44
Dougherty	2694	+10	170
Douglas	2635	+33	51
Glynn	2533	+46	47
Troup	2290	+10	69
Forsyth	2270	+46	22
Columbia	2241	+53	23
Clarke	2047	+20	18
Houston	1976	+28	59
Carroll	1881	+19	49
Bartow	1868	+15	62
Unknown	2763	+204	9

Based on patient county of residence when known

*Change in cases from last report

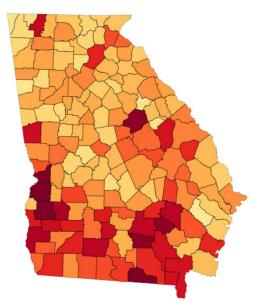
Number in red indicates increase in cases

Cumulative Cases

	Positives	Fatalities
Georgia	216,596	4,199
U.S.	4,971,190	161,906
World	19,474,377	722,937

COVID-19 Reported Cases per 100,000 People Last 14 Days by County

Rates may not be accurate when case counts are <5 and are not presented.





^{*}Current Confirmed COVID-19 Hospitalizations: 2,878

*** Pulled from DPH's 2:50 p.m. Status Report

Mega-Testing Site

The Georgia Department of Public Health (DPH) in partnership with Governor Brian Kemp, U.S. Surgeon General Jerome Adams, GEMA/HS and Hartsfield-Jackson Atlanta International Airport announces the opening of a COVID-19 megatesting site. The mega-testing site which has the capacity to test 5,000 people a day is located at: 1800 Sullivan Road, College Park, Georgia, 30337. Monday-Friday, 9 a.m.- 5 p.m. from August 10-August 26 Testing is available to all Georgians regardless of symptoms, however appointments and online registrations are recommended.

To register online and to make an appointment, go to <u>doineedacovid19test.com</u> (Note: appointments limited to 500 on first day only).

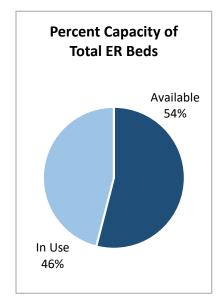
Fatality Statistics						
Average Age	73.1 years old					
Age Range	7 to 90+ years old					
Male	2,172					
Female	2,022					
Unknown	5					

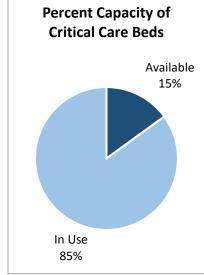
References

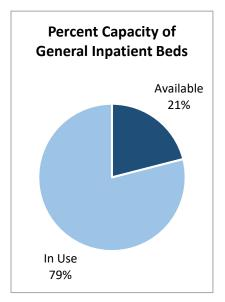
www.DoINeedaCOVID19Test.com www.dph.georgia.gov www.gema.ga.gov www.cdc.gov www.coronavirus.gov

COVID-19 Hotline

^{**}Does not include persons under investigation for COVID-19

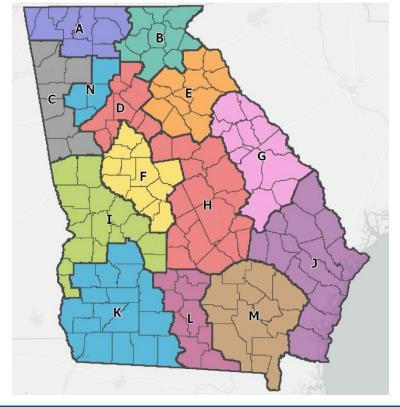






Adult Ventilator Statistics					
Capacity	2,871				
In Use	1,202 (42%)				
Availability	1,669 (58%)				

	ER Beds			Critical Care Beds			General Inpatient Beds		
	Сар	Use	Avail	Сар	Use	Avail	Сар	Use	Avail
Region A	133	34	99	49	40	9	464	255	209
Region B	185	32	153	158	133	25	776	624	152
Region C	224	83	141	158	132	26	798	687	111
Region D	1,007	580	427	1,217	991	226	4,775	3,962	1,083
Region E	142	48	94	70	63	7	667	559	108
Region F	306	178	128	229	209	20	1,488	1,298	190
Region G	231	100	131	178	140	38	1,254	975	279
Region H	89	17	72	40	39	1	277	191	86
Region I	142	46	96	94	81	13	665	511	154
Region J	330	150	180	274	235	39	1,061	917	144
Region K	161	92	69	108	94	14	769	526	243
Region L	108	41	67	73	68	5	598	362	146
Region M	90	31	59	73	57	16	331	175	156
Region N	283	158	125	224	211	13	1,201	1,005	196
TOTALS	3,431	1,590	1,841	2,945	2,493	452	15,304	12,047	3,257





Published August 10, 2020 3:36 pm

Changes are in RED

Situation Report #144

Most Impacted Counties

	rt iiiipat	ica cou	
Counties	Cases	*Change	Fatalities
Fulton	20,468	+192	433
Gwinnett	19,971	+163	262
DeKalb	14,047	+124	238
Cobb	13,729	+165	320
Hall	6,114	+34	91
Chatham	5,764	+61	75
Clayton	5,059	+53	110
Muscogee	4,780	+32	98
Richmond	4,412	+57	90
Bibb	3,645	+29	68
Whitfield	3,549	+22	32
Cherokee	3,535	+73	64
Henry	3,411	+47	47
Lowndes	3,193	+15	44
Dougherty	2,732	+38	171
Douglas	2,678	+43	51
Glynn	2,557	+24	47
Troup	2,298	+8	69
Forsyth	2,293	+23	22
Columbia	2,284	+43	24
Clarke	2,081	+34	18
Houston	1,992	+16	60
Carroll	1,894	+13	50
Bartow	1,885	+17	63
Unknown	2,856		9

Based on patient county of residence when known *Change in cases from last report

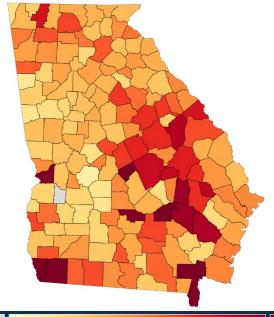
Number in red indicates increase in cases

Cumulative Cases

	Positives	Fatalities
Georgia	219,025	4,229
U.S.	5,063,770	163,156
World	19,936,547	732,467

COVID-19 Reported Cases per 100,000 People Last 14 Days by County

Rates may not be accurate when case counts are <5 and are not presented.





^{*}Current Confirmed COVID-19 Hospitalizations: 2,871

*** Pulled from DPH's 2:50 p.m. Status Report

Mega-Testing Site

The Georgia Department of Public Health (DPH) in partnership with Governor Brian Kemp, U.S. Surgeon General Jerome Adams, GEMA/HS and Hartsfield-Jackson Atlanta International Airport announces the opening of a COVID-19 megatesting site. The mega-testing site which has the capacity to test 5,000 people a day is located at: 1800 Sullivan Road, College Park, Georgia, 30337. Monday-Friday, 9 a.m.- 5 p.m. from August 10-August 26 Testing is available to all Georgians regardless of symptoms, however appointments and online registrations are recommended.

To register online and to make an appointment, go to <u>doineedacovid19test.com</u> (Note: appointments limited to 500 on first day only).

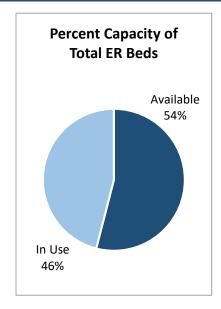
Fatality Statistics					
Average Age	73.2 years old				
Age Range	7 to 90+ years old				
Male	2,189				
Female	2,035				
Unknown	5				

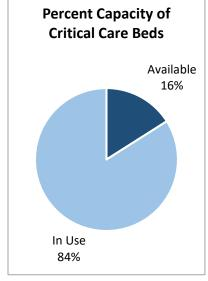
References

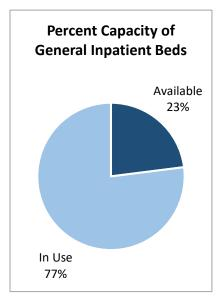
www.DoINeedaCOVID19Test.com www.dph.georgia.gov www.gema.ga.gov www.cdc.gov www.coronavirus.gov

COVID-19 Hotline

^{**}Does not include persons under investigation for COVID-19








Adult Ventilator Statistics					
Capacity	2,861				
In Use	1,246 (44%)				
Availability	1,615 (56%)				

		ER Beds		Critic	al Care B	eds	Genera	l Inpatient	Beds
	Сар	Use	Avail	Сар	Use	Avail	Сар	Use	Avail
Region A	133	40	93	49	39	10	464	246	218
Region B	185	59	126	158	136	22	776	580	196
Region C	224	99	125	178	134	44	798	705	93
Region D	1,007	536	471	1,224	987	237	4,770	3,670	1,100
Region E	142	69	73	70	60	10	668	552	116
Region F	306	169	137	233	213	20	1,480	1,321	159
Region G	231	123	108	178	137	41	1,254	952	302
Region H	89	39	50	40	36	4	277	191	86
Region I	142	58	84	94	77	17	763	500	263
Region J	330	125	205	274	238	36	1,061	805	256
Region K	161	74	87	110	96	14	755	534	221
Region L	108	37	71	73	69	4	508	364	144
Region M	90	36	54	73	59	14	331	172	159
Region N	283	115	168	219	209	10	1,186	1,013	173
TOTALS	3,431	1,579	1,852	2,973	2,490	483	15,091	11,605	3,486





Published August 11, 2020 3:36 pm

Changes are in RED

Situation Report #145

Most Impacted Counties

Wiost impacted countries							
Counties	Cases	*Change	Fatalities				
Fulton	20,874	+406	445				
Gwinnett	20,382	+411	272				
DeKalb	14,292	+245	242				
Cobb	14,006	+277	323				
Hall	6,206	+92	99				
Chatham	5,914	+150	76				
Clayton	5,154	+95	111				
Muscogee	4,826	+46	102				
Richmond	4,509	+97	94				
Bibb	3,715	+70	71				
Cherokee	3,609	+74	64				
Whitfield	3,575	+26	32				
Henry	3,457	+46	49				
Lowndes	3,229	+36	45				
Dougherty	2,754	+22	172				
Douglas	2,728	+50	54				
Glynn	2,593	+36	52				
Forsyth	2,357	+64	24				
Columbia	2,346	+62	25				
Troup	2,312	+14	72				
Clarke	2,117	+36	19				
Houston	2,023	+31	62				
Bartow	1,914	+29	64				
Carroll	1,905	+11	51				
Unknown	2,665		12				

Based on patient county of residence when known *Change in cases from last report

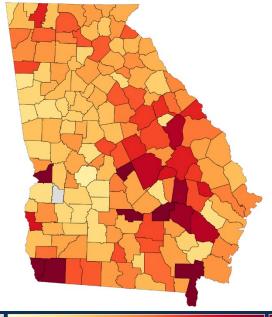
Number in red indicates increase in cases

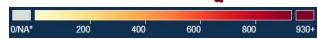
Cumulative Cases

	Positives	Fatalities
Georgia	222,588	4,351
U.S.	5,116,791	164,101
World	20,158,258	737,986

COVID-19 Reported Cases per 100,000 People Last 14 Days by County

Rates may not be accurate when case counts are <5 and are not presented.





*Current Confirmed COVID-19 Hospitalizations: 2,881

*** Pulled from DPH's 2:50 p.m. Status Report

Mega-Testing Site

The Georgia Department of Public Health (DPH) in partnership with Governor Brian Kemp, U.S. Surgeon General Jerome Adams, GEMA/HS and Hartsfield-Jackson Atlanta International Airport announces the opening of a COVID-19 megatesting site. The mega-testing site which has the capacity to test 5,000 people a day is located at: 1800 Sullivan Road, College Park, Georgia, 30337. Monday-Friday, 9 a.m.- 5 p.m. from August 10-August 26 Testing is available to all Georgians regardless of symptoms, however appointments and online registrations are recommended.

To register online and to make an appointment, go to <u>doineedacovid19test.com</u> (Note: appointments limited to 500 on first day only).

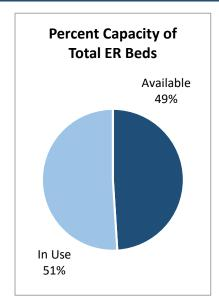
Fatality Statistics					
Average Age	73.2 years old				
Age Range	7 to 90+ years old				
Male	2,260				
Female	2,086				
Unknown	5				


References

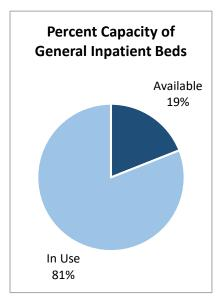
www.DoINeedaCOVID19Test.com www.dph.georgia.gov www.gema.ga.gov www.cdc.gov www.coronavirus.gov

COVID-19 Hotline

^{**}Does not include persons under investigation for COVID-19

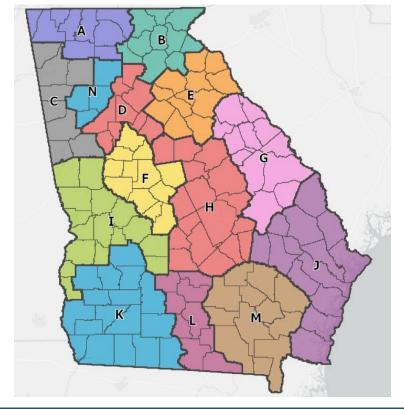






Adult Ventilator Statistics					
Capacity	2,858				
In Use	1,234 (43%)				
Availability	1,624 (57%)				

		ER Beds		Critic	al Care B	eds	Genera	I Inpatient	Beds
	Сар	Use	Avail	Сар	Use	Avail	Сар	Use	Avail
Region A	133	38	95	49	40	9	464	269	195
Region B	185	84	101	158	138	20	816	655	161
Region C	224	90	134	178	143	35	798	728	70
Region D	1,007	598	409	1,224	1,025	199	4,775	3,854	921
Region E	142	51	91	70	64	6	667	597	70
Region F	306	177	129	233	216	17	1,489	1,352	137
Region G	231	110	121	178	137	41	1,254	985	269
Region H	89	33	56	40	35	5	277	202	75
Region I	142	53	89	92	90	2	665	545	120
Region J	330	169	161	274	247	27	1,061	833	228
Region K	161	76	85	111	102	9	753	572	181
Region L	108	48	60	73	70	3	508	365	143
Region M	90	37	53	73	56	17	332	200	132
Region N	283	169	114	230	212	18	1,211	1,039	172
TOTALS	3,431	1,733	1,698	2,983	2,575	408	15,070	12,196	2,874





Published August 12, 2020 3:34 pm

Changes are in RED

Situation Report #146

Most Impacted Counties

- Most Impacted Counties							
Counties	Cases	*Change	Fatalities				
Fulton	21,140	+266	455				
Gwinnett	20,685	+303	275				
DeKalb	14,485	+193	247				
Cobb	14,279	+273	326				
Hall	6,298	+92	104				
Chatham	5,990	+76	87				
Clayton	5,245	+91	114				
Muscogee	4,879	+53	104				
Richmond	4,672	+163	95				
Bibb	3,795	+80	73				
Cherokee	3,707	+98	65				
Whitfield	3,621	+46	32				
Henry	3,513	+56	54				
Lowndes	3,273	+44	48				
Dougherty	2,774	+20	172				
Douglas	2,773	+45	54				
Glynn	2,625	+32	53				
Columbia	2,443	+97	27				
Forsyth	2,416	+59	26				
Troup	2,335	+23	71				
Clarke	2,150	+33	19				
Houston	2,048	+25	62				
Bartow	1,953	+39	64				
Carroll	1,910	+5	52				
Unknown	2,730		8				

Based on patient county of residence when known *Change in cases from last report

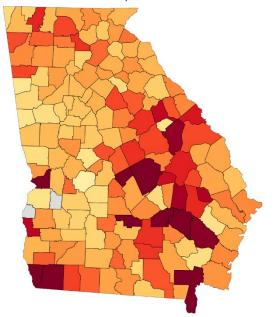
Number in red indicates increase in cases

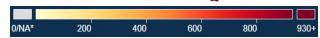
Cumulative Cases

	Positives	Fatalities
Georgia	226,153	4,456
U.S.	5,171,343	165,328
World	20,428,562	744,733

COVID-19 Reported Cases per 100,000 People Last 14 Days by County

Rates may not be accurate when case counts are <5 and are not presented.





^{*}Current Confirmed COVID-19 Hospitalizations: 2,865

*** Pulled from DPH's 2:50 p.m. Status Report

Mega-Testing Site

The Georgia Department of Public Health (DPH) in partnership with Governor Brian Kemp, U.S. Surgeon General Jerome Adams, GEMA/HS and Hartsfield-Jackson Atlanta International Airport announces the opening of a COVID-19 megatesting site. The mega-testing site which has the capacity to test 5,000 people a day is located at: 1800 Sullivan Road, College Park, Georgia, 30337. Monday-Friday, 9 a.m.- 5 p.m. from August 10-August 26 Testing is available to all Georgians regardless of symptoms, however appointments and online registrations are recommended.

To register online and to make an appointment, go to <u>doineedacovid19test.com</u>. There is no charge for testing.

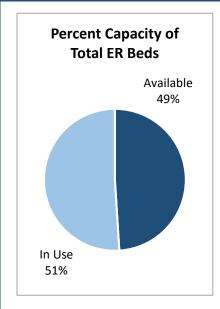
Fatality Statistics			
Average Age	73.2 years old		
Age Range	7 to 90+ years old		
Male	2,314		
Female	2,134		
Unknown	8		

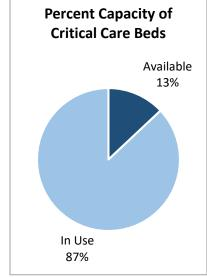
References

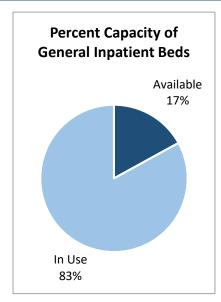
www.DoINeedaCOVID19Test.com www.dph.georgia.gov www.gema.ga.gov www.cdc.gov www.coronavirus.gov

COVID-19 Hotline

^{**}Does not include persons under investigation for COVID-19

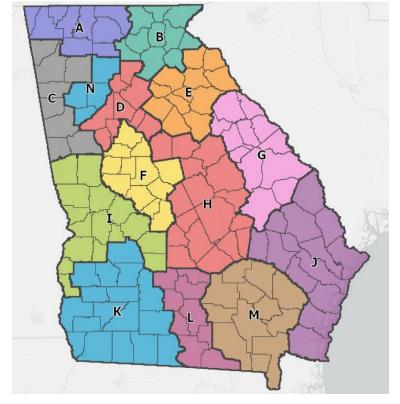






Adult Ventilator Statistics			
Capacity	2,871		
In Use	1,272 (44%)		
Availability	1,599 (56%)		

	ER Beds		Critic	Critical Care Beds		General Inpatient Beds		Beds	
	Сар	Use	Avail	Сар	Use	Avail	Сар	Use	Avail
Region A	133	37	96	49	42	7	464	252	212
Region B	185	90	95	158	124	34	816	671	145
Region C	224	129	95	178	150	28	798	746	52
Region D	1,007	633	374	1,224	1,028	196	4,777	3,987	790
Region E	142	59	83	70	63	7	668	594	74
Region F	306	176	130	233	212	21	1,468	1,387	81
Region G	231	106	125	178	132	46	1,254	983	271
Region H	89	32	57	40	38	2	277	190	87
Region I	142	73	69	94	93	1	665	535	130
Region J	330	162	168	274	252	22	1,061	886	175
Region K	161	62	99	109	99	10	753	582	171
Region L	108	39	69	73	71	2	508	372	136
Region M	90	31	59	73	59	14	332	195	137
Region N	283	122	161	231	221	10	1,214	1,079	135
TOTALS	3,431	1,751	1,680	2,984	2,584	400	15,055	12,459	2,596





Published August 13, 2020 3:34 pm

Changes are in RED

Situation Report #147

Most Impacted Counties

	, mpac	ica cou	
Counties	Cases	*Change	Fatalities
Fulton	21,373	+233	462
Gwinnett	20,900	+215	282
DeKalb	14,563	+78	251
Cobb	14,463	+184	332
Hall	6,339	+41	103
Chatham	6,040	+50	90
Clayton	5,301	+56	115
Muscogee	4,930	+51	105
Richmond	4,718	+46	95
Bibb	3,835	+40	75
Cherokee	3,796	+89	66
Whitfield	3,654	+33	34
Henry	3,537	+24	56
Lowndes	3,257	-16	50
Douglas	2,812	+39	56
Dougherty	2,776	+2	172
Glynn	2,672	+47	53
Columbia	2,456	+13	28
Forsyth	2,455	+39	26
Troup	2,354	+19	73
Clarke	2,166	+16	19
Houston	2,079	+31	62
Bartow	1,968	+15	64
Carroll	1,933	+23	52
Unknown	2,783		8

Based on patient county of residence when known *Change in cases from last report

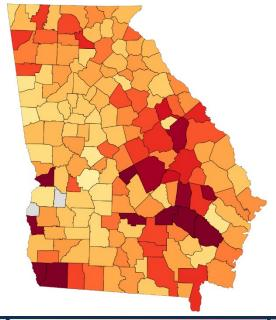
Number in red indicates increase in cases

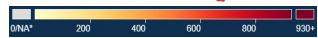
Cumulative Cases

	Positives	Fatalities
Georgia	228,668	4,538
U.S.	5,223,131	166,623
World	20,716,498	751,269

COVID-19 Reported Cases per 100,000 People Last 14 Days by County

Rates may not be accurate when case counts are <5 and are not presented.





^{*}Current Confirmed COVID-19 Hospitalizations: 2,807

*** Pulled from DPH's 2:50 p.m. Status Report

Mega-Testing Site

The Georgia Department of Public Health (DPH) in partnership with Governor Brian Kemp, U.S. Surgeon General Jerome Adams, GEMA/HS and Hartsfield-Jackson Atlanta International Airport announces the opening of a COVID-19 megatesting site. The mega-testing site which has the capacity to test 5,000 people a day is located at: 1800 Sullivan Road, College Park, Georgia, 30337. Monday-Friday, 9 a.m.- 5 p.m. from August 10-August 26 Testing is available to all Georgians regardless of symptoms, however appointments and online registrations are recommended.

To register online and to make an appointment, go to <u>doineedacovid19test.com</u>. There is no charge for testing.

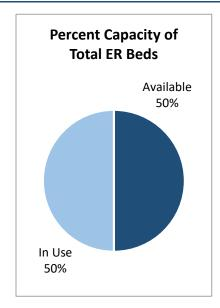
Fatality Statistics			
Average Age	73.2 years old		
Age Range	7 to 90+ years old		
Male	2,359		
Female	2,172		
Unknown	7		

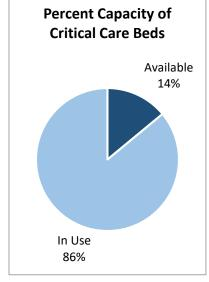
References

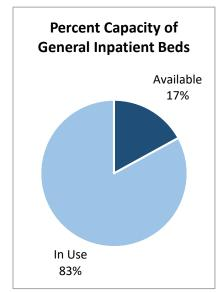
www.DoINeedaCOVID19Test.com www.dph.georgia.gov www.gema.ga.gov www.cdc.gov www.coronavirus.gov

COVID-19 Hotline

^{**}Does not include persons under investigation for COVID-19

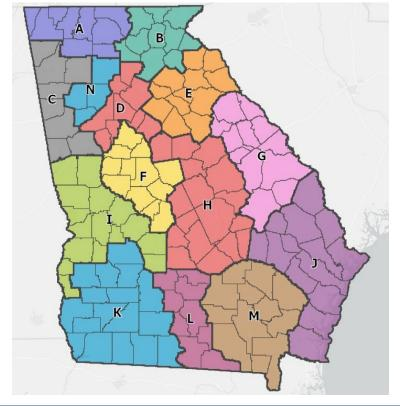






Adult Ventilator Statistics			
Capacity	2,872		
In Use	1,249 (43%)		
Availability	1,623 (57%)		

	ER Beds		Critic	al Care B	eds	Genera	I Inpatient	Beds	
	Сар	Use	Avail	Сар	Use	Avail	Сар	Use	Avail
Region A	133	37	96	49	41	8	464	264	200
Region B	185	79	106	158	129	29	816	657	159
Region C	224	110	114	178	146	32	798	728	70
Region D	1,007	603	404	1,225	999	226	4,793	4,022	771
Region E	142	79	63	70	64	6	668	571	97
Region F	306	176	130	227	210	17	1,489	1,374	115
Region G	231	131	100	178	142	36	1,254	995	259
Region H	89	25	64	40	38	2	272	202	70
Region I	142	65	77	94	91	3	647	565	82
Region J	330	144	186	274	259	15	1,061	901	160
Region K	161	66	95	110	96	14	756	596	160
Region L	108	30	78	73	71	2	508	379	129
Region M	90	33	57	73	64	9	332	191	141
Region N	283	139	144	224	217	7	1,215	1,072	143
TOTALS	3,431	1,717	1,714	2,973	2,567	406	15,073	12,517	2,556





Published August 14, 2020 3:43 pm

Changes are in RED

Situation Report #148

Most Impacted Counties

	, impac	ica cou	
Counties	Cases	*Change	Fatalities
Fulton	21,601	+228	463
Gwinnett	21,175	+275	283
DeKalb	14,746	+183	254
Cobb	14,690	+227	334
Hall	6,420	+81	104
Chatham	6,146	+106	91
Clayton	5,380	+79	115
Muscogee	4,992	+62	107
Richmond	4,829	+111	96
Bibb	3,951	+116	79
Cherokee	3,861	+65	66
Whitfield	3,678	+24	34
Henry	3,588	+51	56
Lowndes	3,237	-20	50
Douglas	2,838	+26	56
Dougherty	2,786	+10	172
Glynn	2,698	+26	55
Columbia	2,511	+55	29
Forsyth	2,507	+52	26
Troup	2,380	+26	74
Clarke	2,209	+43	21
Houston	2,133	+54	62
Bartow	1,999	+31	64
Carroll	1,997	+64	52
Unknown	2,765		7

Based on patient county of residence when known *Change in cases from last report

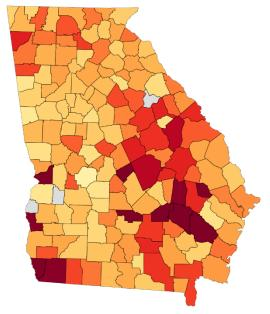
Number in red indicates increase in cases

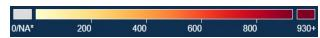
Cumulative Cases

	Positives	Fatalities
Georgia	231,895	4,573
U.S.	5,280,315	167,828
World	21,010,700	761,260

COVID-19 Reported Cases per 100,000 People Last 14 Days by County

Rates may not be accurate when case counts are <5 and are not presented.





^{*}Current Confirmed COVID-19 Hospitalizations: 2,691

*** Pulled from DPH's 2:50 p.m. Status Report

Mega-Testing Site

The Georgia Department of Public Health (DPH) in partnership with Governor Brian Kemp, U.S. Surgeon General Jerome Adams, GEMA/HS and Hartsfield-Jackson Atlanta International Airport announces the opening of a COVID-19 megatesting site. The mega-testing site which has the capacity to test 5,000 people a day is located at: 1800 Sullivan Road, College Park, Georgia, 30337. Monday-Friday, 9 a.m.- 5 p.m. from August 10-August 26 Testing is available to all Georgians regardless of symptoms, however appointments and online registrations are recommended.

To register online and to make an appointment, go to <u>doineedacovid19test.com</u>. There is no charge for testing.

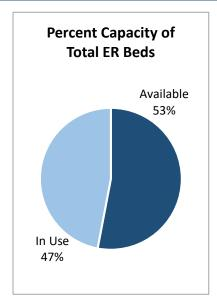
Fatality Statistics				
Average Age	73.1 years old			
Age Range	7 to 90+ years old			
Male	2,378			
Female	2,188			
Unknown	7			

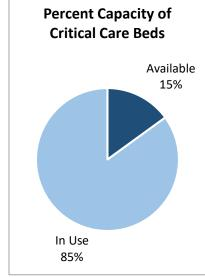
References

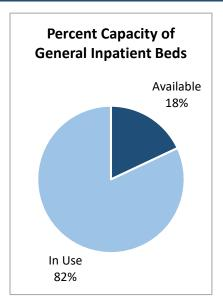
www.DoINeedaCOVID19Test.com www.dph.georgia.gov www.gema.ga.gov www.cdc.gov www.coronavirus.gov

COVID-19 Hotline

^{**}Does not include persons under investigation for COVID-19








Adult Ventilator Statistics			
Capacity	2,873		
In Use	1,272 (44%)		
Availability	1,601 (56%)		

	ER Beds			Critic	Critical Care Beds		General Inpatient Beds		
	Сар	Use	Avail	Сар	Use	Avail	Сар	Use	Avail
Region A	133	43	90	49	39	10	464	253	211
Region B	185	84	101	158	128	30	803	670	133
Region C	224	105	119	163	142	21	800	743	57
Region D	1,007	620	387	1,221	992	229	4,841	3,989	852
Region E	142	42	100	70	60	10	668	572	96
Region F	306	146	160	231	215	16	1,481	1,376	105
Region G	231	117	114	178	136	42	1,254	982	272
Region H	89	25	64	40	33	7	272	202	70
Region I	142	65	77	94	85	9	649	568	81
Region J	330	127	203	278	258	20	1,061	866	195
Region K	161	60	101	99	93	6	760	577	183
Region L	108	36	72	73	69	4	508	364	144
Region M	90	29	61	73	58	15	332	209	123
Region N	283	120	163	229	212	17	1,190	1,030	160
TOTALS	3,431	1,619	1,812	2,956	2,520	436	15,083	12,401	2,682





Published August 15, 2020 3:34 pm

Changes are in RED

Situation Report #149

Most Impacted Counties

Counties	Cases	*Change	Fatalities
Fulton	21,867	+266	472
Gwinnett	21,411	+236	287
DeKalb	14,926	+180	262
Cobb	14,826	+136	338
Hall	6,512	+92	104
Chatham	6,216	+70	95
Clayton	5,450	+70	116
Muscogee	5,029	+37	109
Richmond	4,961	+132	97
Bibb	3,997	+46	83
Cherokee	3,939	+78	67
Whitfield	3,700	+22	36
Henry	3,694	+106	58
Lowndes	3,249	+12	50
Douglas	2,859	+21	58
Dougherty	2,805	+19	173
Glynn	2,725	+27	56
Columbia	2,596	+85	34
Forsyth	2,554	+47	26
Troup	2,400	+20	76
Clarke	2,238	+29	21
Houston	2,159	+26	62
Carroll	2,035	+38	54
Bartow	2,033	+34	64
Unknown	2,758		7

Based on patient county of residence when known

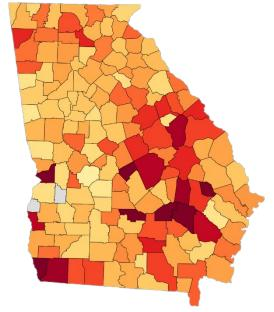
Number in red indicates increase in cases

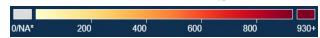
Cumulative Cases

	Positives	Fatalities
Georgia	235,168	4,669
U.S.	5,336,918	168,952
World	21,285,271	767,504

COVID-19 Reported Cases per 100,000 People Last 14 Days by County

Rates may not be accurate when case counts are <5 and are not presented.





^{*}Current Confirmed COVID-19 Hospitalizations: 2,586

*** Pulled from DPH's 2:50 p.m. Status Report

Mega-Testing Site

The Georgia Department of Public Health (DPH) in partnership with Governor Brian Kemp, U.S. Surgeon General Jerome Adams, GEMA/HS and Hartsfield-Jackson Atlanta International Airport announces the opening of a COVID-19 megatesting site. The mega-testing site which has the capacity to test 5,000 people a day is located at: 1800 Sullivan Road, College Park, Georgia, 30337. Monday-Friday, 9 a.m.- 5 p.m. from August 10-August 26 Testing is available to all Georgians regardless of symptoms, however appointments and online registrations are recommended.

To register online and to make an appointment, go to <u>doineedacovid19test.com</u>. There is no charge for testing.

Fatality Statistics						
Average Age	73.1 years old					
Age Range	7 to 90+ years old					
Male	2,427					
Female	2,235					
Unknown	7					

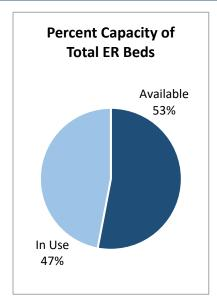
References

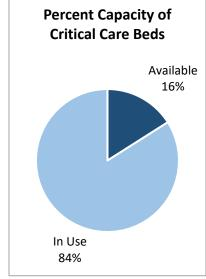
www.DoINeedaCOVID19Test.com www.dph.georgia.gov www.gema.ga.gov www.cdc.gov www.coronavirus.gov

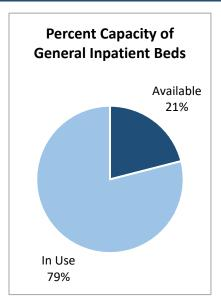
COVID-19 Hotline

^{*}Change in cases from last report

^{**}Does not include persons under investigation for COVID-19








Adult Ventilator Statistics						
Capacity	2,879					
In Use	1,240 (43%)					
Availability	1,639 (57%)					

	ER Beds			Critic	Critical Care Beds		General Inpatient Beds		
	Сар	Use	Avail	Сар	Use	Avail	Сар	Use	Avail
Region A	133	33	100	49	37	12	464	218	246
Region B	185	41	144	158	130	28	820	648	172
Region C	224	95	129	163	143	20	800	737	63
Region D	1,007	602	405	1,218	972	246	4,838	3,905	933
Region E	142	49	93	70	64	6	668	554	114
Region F	306	140	166	229	208	21	1,474	1,334	140
Region G	231	122	109	178	135	43	1,254	982	272
Region H	89	36	53	40	34	6	272	174	98
Region I	142	70	72	94	86	8	649	550	99
Region J	330	148	182	278	252	26	1,061	808	253
Region K	161	51	110	98	80	18	758	546	212
Region L	108	42	66	73	67	6	508	338	170
Region M	90	41	49	73	63	10	332	183	149
Region N	283	139	144	231	205	26	1,217	1,022	195
TOTALS	3,431	1,609	1,822	2,952	2,476	476	15,115	11,999	3,116





Published August 16, 2020 3:27 pm

Changes are in RED

Situation Report #150

Most Impacted Counties

most impacted countries									
Counties	Cases	*Change	Fatalities						
Fulton	21,993	+126	474						
Gwinnett	21,534	+123	289						
DeKalb	15,030	+104	264						
Cobb	14,893	+67	339						
Hall	6,552	+40	105						
Chatham	6,247	+31	96						
Clayton	5,522	+72	116						
Muscogee	5,066	+37	109						
Richmond	5,064	+103	97						
Bibb	4,061	+64	83						
Cherokee	3,981	+42	67						
Henry	3,735	+41	59						
Whitfield	3,720	+20	38						
Lowndes	3,256	+7	50						
Douglas	2,874	+15	58						
Dougherty	2,826	+21	173						
Glynn	2,750	+25	56						
Columbia	2,635	+39	34						
Forsyth	2,569	+15	27						
Troup	2,413	+13	77						
Clarke	2,250	+12	21						
Houston	2,218	+59	62						
Bartow	2,057	+24	64						
Carroll	2,043	+8	54						
Unknown	2,731		5						

Based on patient county of residence when known

*Change in cases from last report

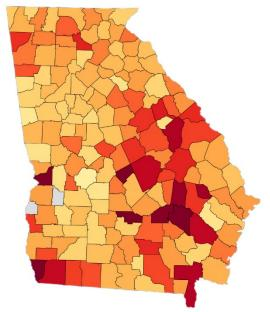
Number in red indicates increase in cases

Cumulative Cases

	Positives	Fatalities
Georgia	237,030	4,702
U.S.	5,380,693	169,754
World	21,527,747	772,370

COVID-19 Reported Cases per 100,000 People Last 14 Days by County

Rates may not be accurate when case counts are <5 and are not presented.





^{*}Current Confirmed COVID-19 Hospitalizations: 2,603

*** Pulled from DPH's 2:50 p.m. Status Report

Mega-Testing Site

The Georgia Department of Public Health (DPH) in partnership with Governor Brian Kemp, U.S. Surgeon General Jerome Adams, GEMA/HS and Hartsfield-Jackson Atlanta International Airport announces the opening of a COVID-19 megatesting site. The mega-testing site which has the capacity to test 5,000 people a day is located at: 1800 Sullivan Road, College Park, Georgia, 30337. Monday-Friday, 9 a.m.- 5 p.m. from August 10-August 26 Testing is available to all Georgians regardless of symptoms, however appointments and online registrations are recommended.

To register online and to make an appointment, go to <u>doineedacovid19test.com</u>. There is no charge for testing.

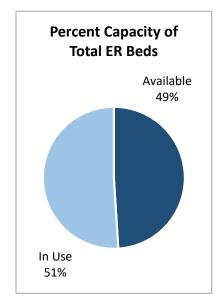
Fatality Statistics						
Average Age	73.1 years old					
Age Range	7 to 90+ years old					
Male	2,443					
Female	2,252					
Unknown	7					

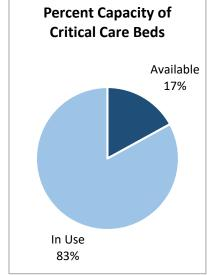
References


www.DoINeedaCOVID19Test.com www.dph.georgia.gov www.gema.ga.gov www.cdc.gov www.coronavirus.gov

COVID-19 Hotline

^{**}Does not include persons under investigation for COVID-19








Adult Ventilator Statistics						
Capacity	2,884					
In Use	1,198 (42%)					
Availability	1,686 (58%)					

	ER Beds			Critic	Critical Care Beds		General Inpatient Beds		
	Сар	Use	Avail	Сар	Use	Avail	Сар	Use	Avail
Region A	133	45	88	49	37	12	464	210	254
Region B	185	42	143	157	121	36	820	606	214
Region C	224	135	89	163	149	14	800	720	80
Region D	1,007	643	364	1,220	958	262	4,820	3,773	1,047
Region E	142	63	79	70	64	6	668	524	144
Region F	306	188	118	229	212	17	1,471	1,308	163
Region G	231	113	118	178	133	45	1,254	917	337
Region H	89	53	36	40	33	7	272	176	96
Region I	142	69	73	94	83	11	643	505	138
Region J	330	125	205	278	239	39	1,061	792	269
Region K	161	54	107	98	80	18	623	544	79
Region L	108	42	66	73	68	5	508	355	153
Region M	90	35	55	73	60	13	332	189	143
Region N	283	134	149	227	204	23	1,188	940	248
TOTALS	3,431	1,741	1,690	2,949	2,441	508	14,924	11,559	3 <i>,</i> 365





Published August 17, 2020 3:52 pm

Changes are in RED

Situation Report #151

Most Impacted Counties

inost impacted countres									
Counties	Cases	*Change	Fatalities						
Fulton	22,107	+114	476						
Gwinnett	21,655	+121	290						
DeKalb	15,101	+71	264						
Cobb	14,962	+69	340						
Hall	6,581	+29	105						
Chatham	6,317	+70	96						
Clayton	5,570	+48	116						
Richmond	5,192	+128	98						
Muscogee	5,092	+26	110						
Bibb	4,134	+73	84						
Cherokee	4,005	+24	67						
Henry	3,786	+51	59						
Whitfield	3,730	+10	40						
Lowndes	3,259	+3	50						
Douglas	2,892	+18	58						
Dougherty	2,837	+11	173						
Glynn	2,754	+4	56						
Columbia	2,695	+60	34						
Forsyth	2,586	+17	27						
Troup	2,419	+6	77						
Clarke	2,264	+14	21						
Houston	2,251	+33	62						
Bartow	2,063	+6	64						
Carroll	2,052	+9	54						
Unknown	2,761		5						

Based on patient county of residence when known *Change in cases from last report

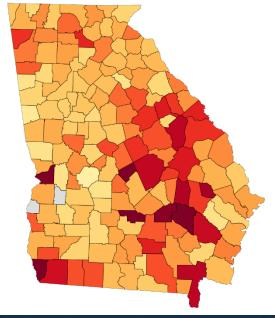
Number in red indicates increase in cases

Cumulative Cases

	Positives	Fatalities
Georgia	238,861	4,727
U.S.	5,416,639	170,194
World	21,755,069	776,469

COVID-19 Reported Cases per 100,000 People Last 14 Days by County

Rates may not be accurate when case counts are <5 and are not presented.





^{*}Current Confirmed COVID-19 Hospitalizations: 2,626

*** Pulled from DPH's 2:50 p.m. Status Report

Mega-Testing Site

The Georgia Department of Public Health (DPH) in partnership with Governor Brian Kemp, U.S. Surgeon General Jerome Adams, GEMA/HS and Hartsfield-Jackson Atlanta International Airport announces the opening of a COVID-19 megatesting site. The mega-testing site which has the capacity to test 5,000 people a day is located at: 1800 Sullivan Road, College Park, Georgia, 30337. Monday-Friday, 9 a.m. - 5 p.m. from August 10 - August 26 Testing is available to all Georgians regardless of symptoms, however appointments and online registrations are recommended.

To register online and to make an appointment, go to <u>doineedacovid19test.com</u>. There is no charge for testing.

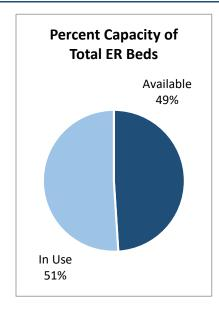
Fatality Statistics				
Average Age	73.1 years old			
Age Range	7 to 90+ years old			
Male	2,457			
Female	2,263			
Unknown	7			

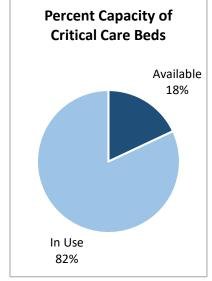
References

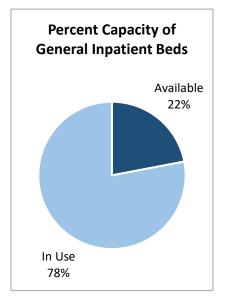
www.DoINeedaCOVID19Test.com www.dph.georgia.gov www.gema.ga.gov www.cdc.gov www.coronavirus.gov

COVID-19 Hotline

^{**}Does not include persons under investigation for COVID-19








Adult Ventilator Statistics				
Capacity	2,879			
In Use	1,193 (41%)			
Availability	1,686 (59%)			

		ER Beds		Critic	al Care B	eds	Genera	l Inpatient	Beds
	Сар	Use	Avail	Сар	Use	Avail	Сар	Use	Avail
Region A	133	36	97	49	34	15	464	238	226
Region B	185	56	129	157	126	31	820	587	233
Region C	224	128	96	163	132	31	800	757	43
Region D	1,007	626	381	1,223	947	276	4,832	3,736	1,096
Region E	142	86	56	70	61	9	668	537	131
Region F	306	208	98	232	208	24	1,476	1,332	144
Region G	229	111	118	178	136	42	1,254	908	346
Region H	89	22	67	40	37	3	266	183	83
Region I	142	58	84	94	74	20	637	519	118
Region J	330	138	192	278	248	30	1,061	821	240
Region K	161	72	89	106	93	13	622	554	68
Region L	108	48	60	73	70	3	508	363	145
Region M	90	28	62	73	56	17	332	189	143
Region N	283	123	160	225	204	21	1,183	937	246
TOTALS	3,429	1,740	1,689	2,961	2,426	535	14,923	11,661	3,262





Published August 18, 2020 3:33 pm

Changes are in RED

Situation Report #152

Most Impacted Counties

		4.01	11-1
Counties	Cases	*Change	Fatalities
Fulton	22,484	+377	477
Gwinnett	21,936	+281	293
DeKalb	15,312	+211	266
Cobb	15,086	+124	349
Hall	6,687	+106	105
Chatham	6,371	+54	101
Clayton	5,640	+70	117
Richmond	5,268	+76	102
Muscogee	5,136	+44	113
Bibb	4,262	+128	85
Cherokee	4,065	+60	68
Henry	3,819	+33	59
Whitfield	3,740	+10	42
Lowndes	3,276	+17	52
Douglas	2,911	+19	59
Dougherty	2,837	0	173
Glynn	2,766	+12	58
Columbia	2,761	+66	35
Forsyth	2,625	+39	27
Troup	2,431	+12	77
Clarke	2,305	+41	21
Houston	2,273	+22	62
Bartow	2,083	+20	65
Carroll	2,082	+30	54
Unknown	2,725		8

Based on patient county of residence when known *Change in cases from last report

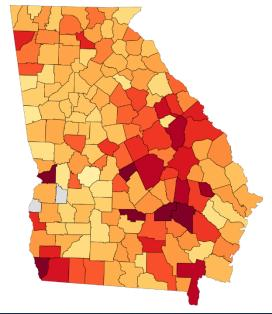
Number in red indicates increase in cases


Cumulative Cases

	Positives	Fatalities
Georgia	241,677	4,794
U.S.	5,462,976	171,120
World	21,966,115	775,904

COVID-19 Reported Cases per 100,000 People Last 14 Days by County

Rates may not be accurate when case counts are <5 and are not presented.





^{*}Current Confirmed COVID-19 Hospitalizations: 2,596

*** Pulled from DPH's 2:50 p.m. Status Report

Mega-Testing Site

The Georgia Department of Public Health (DPH) in partnership with Governor Brian Kemp, U.S. Surgeon General Jerome Adams, GEMA/HS and Hartsfield-Jackson Atlanta International Airport announces the opening of a COVID-19 megatesting site. The mega-testing site which has the capacity to test 5,000 people a day is located at: 1800 Sullivan Road, College Park, Georgia, 30337. Monday-Friday, 9 a.m. - 5 p.m. from August 10 - August 26 Testing is available to all Georgians regardless of symptoms, however appointments and online registrations are recommended.

To register online and to make an appointment, go to <u>doineedacovid19test.com</u>. There is no charge for testing.

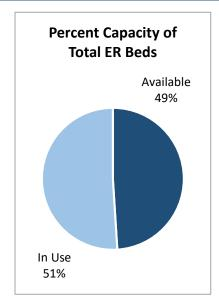
Fatality Statistics				
Average Age	73 years old			
Age Range	7 to 90+ years old			
Male	2,496			
Female	2,291			
Unknown	7			

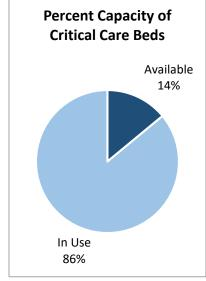
References

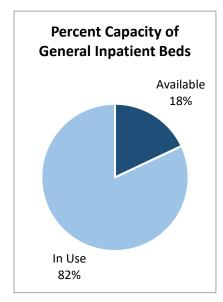
www.DoINeedaCOVID19Test.com www.dph.georgia.gov www.gema.ga.gov www.cdc.gov www.coronavirus.gov

COVID-19 Hotline

^{**}Does not include persons under investigation for COVID-19

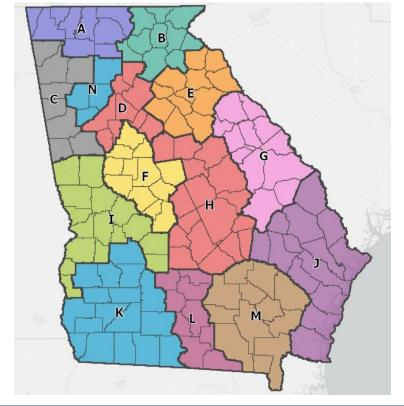






Adult Ventilator Statistics				
Capacity	2,891			
In Use	1,208 (42%)			
Availability	1,683 (58%)			

	ER Beds		Critic	al Care B	eds	Genera	I Inpatient	Beds	
	Сар	Use	Avail	Сар	Use	Avail	Сар	Use	Avail
Region A	133	30	103	49	36	13	464	243	221
Region B	185	68	117	158	132	26	787	638	149
Region C	224	105	119	163	143	20	800	750	50
Region D	1,007	646	361	1,216	1,009	207	4,835	4,005	830
Region E	142	41	101	70	65	5	668	563	105
Region F	306	184	122	232	214	18	1,490	1,376	114
Region G	229	109	120	178	134	44	1,254	959	295
Region H	89	43	46	40	37	3	265	211	54
Region I	142	110	32	94	89	5	649	552	97
Region J	330	127	203	278	252	26	1,061	866	195
Region K	161	64	97	106	102	4	619	567	52
Region L	108	57	51	73	69	4	508	384	124
Region M	90	44	46	73	59	14	332	203	129
Region N	283	131	152	233	213	20	1,224	994	230
TOTALS	3,429	1,759	1,670	2,963	2,554	409	14,956	12,311	2,645





Published August 19, 2020 4:29 pm

Changes are in RED

Situation Report #153

Most Impacted Counties

17103	, impac	ica cou	iicics
Counties	Cases	*Change	Fatalities
Fulton	22,760	+276	479
Gwinnett	22,196	+260	295
DeKalb	15,422	+110	267
Cobb	15,247	+161	352
Hall	6,764	+77	109
Chatham	6,425	+54	106
Clayton	5,712	+72	118
Richmond	5,369	+101	103
Muscogee	5,163	+27	117
Bibb	4,314	+52	86
Cherokee	4,126	+61	67
Henry	3,886	+67	59
Whitfield	3,771	+31	42
Lowndes	3,289	+13	52
Douglas	2,928	+17	60
Dougherty	2,845	+8	173
Columbia	2,804	+43	35
Glynn	2,782	+16	59
Forsyth	2,681	+56	29
Troup	2,438	+7	77
Clarke	2,341	+36	21
Houston	2,307	+34	62
Bartow	2,114	+31	65
Carroll	2,093	+11	54
Unknown	2,766		8

Based on patient county of residence when known

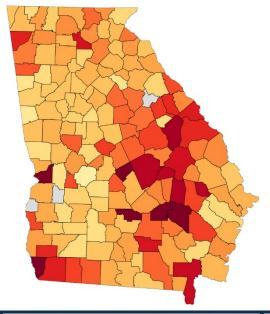
Number in red indicates increase in cases


Cumulative Cases

	Positives	Fatalities
Georgia	243,982	4,849
U.S.	5,512,166	172,564
World	22,233,473	783,2434

COVID-19 Reported Cases per 100,000 People Last 14 Days by County

Rates may not be accurate when case counts are <5 and are not presented.





^{*}Current Confirmed COVID-19 Hospitalizations: 2,573

*** Pulled from DPH's 3:50 p.m. Status Report

Mega-Testing Site

The Georgia Department of Public Health (DPH) in partnership with Governor Brian Kemp, U.S. Surgeon General Jerome Adams, GEMA/HS and Hartsfield-Jackson Atlanta International Airport announces the opening of a COVID-19 megatesting site. The mega-testing site which has the capacity to test 5,000 people a day is located at: 1800 Sullivan Road, College Park, Georgia, 30337. Monday-Friday, 9 a.m. - 5 p.m. from August 10 - August 26 Testing is available to all Georgians regardless of symptoms, however appointments and online registrations are recommended.

To register online and to make an appointment, go to <u>doineedacovid19test.com</u>. There is no charge for testing.

Fatality Statistics				
Average Age	73 years old			
Age Range	7 to 90+ years old			
Male	2,523			
Female	2,319			
Unknown	7			

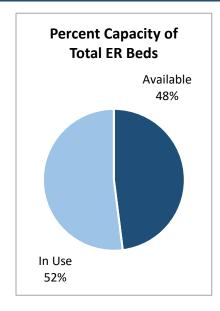
References

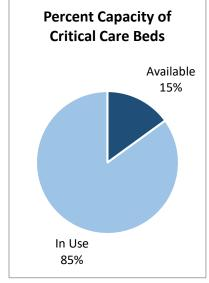
www.DoINeedaCOVID19Test.com www.dph.georgia.gov www.gema.ga.gov www.cdc.gov www.coronavirus.gov

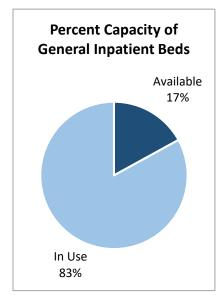
COVID-19 Hotline

^{*}Change in cases from last report

^{**}Does not include persons under investigation for COVID-19

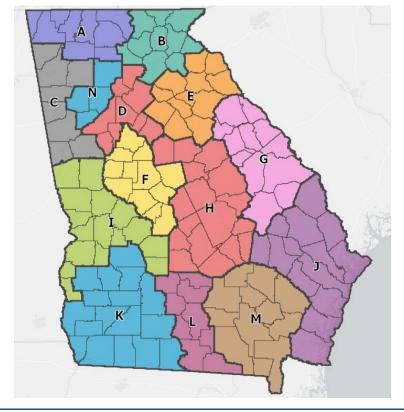






Adult Ventilator Statistics						
Capacity	2,888					
In Use	1,212 (42%)					
Availability	1,676 (58%)					

	ER Beds			Critic	al Care B	eds	General Inpatient Beds		
	Сар	Use	Avail	Сар	Use	Avail	Сар	Use	Avail
Region A	133	26	107	49	37	12	464	235	229
Region B	185	66	119	158	139	19	787	616	171
Region C	224	119	105	163	145	18	800	775	25
Region D	1,007	645	362	1,216	1,000	216	4,840	4,020	820
Region E	142	74	68	70	61	9	600	487	113
Region F	306	179	127	230	212	18	1,470	1,386	84
Region G	229	134	95	178	120	58	1,254	994	260
Region H	89	43	46	40	36	4	269	222	47
Region I	142	67	75	94	86	8	649	573	76
Region J	330	120	210	278	245	33	1,061	873	188
Region K	161	72	89	106	99	7	757	583	174
Region L	108	35	73	73	72	1	508	383	125
Region M	90	45	45	73	58	15	332	224	108
Region N	283	150	133	225	211	14	1,200	1,061	139
TOTALS	3,429	1,775	1,654	2,953	2,521	432	14,991	12,432	2,559





Published August 20, 2020 3:40 pm

Changes are in RED

Situation Report #154

Most Impacted Counties

most impacted countries							
Counties	Cases	*Change	Fatalities				
Fulton	23,068	+308	481				
Gwinnett	22,455	+259	295				
DeKalb	15,605	+183	268				
Cobb	15,449	+202	354				
Hall	6,848	+84	109				
Chatham	6,498	+73	108				
Clayton	5,827	+115	118				
Richmond	5,456	+87	105				
Muscogee	5,195	+32	117				
Bibb	4,354	+40	88				
Cherokee	4,186	+60	67				
Henry	3,948	+62	59				
Whitfield	3,790	+19	43				
Lowndes	3,306	+17	53				
Douglas	2,963	+35	60				
Columbia	2,869	+65	35				
Dougherty	2,863	+18	172				
Glynn	2,808	+26	61				
Forsyth	2,710	+29	31				
Troup	2,454	+16	77				
Clarke	2,372	+31	22				
Houston	2,333	+26	62				
Bartow	2,159	+45	65				
Carroll	2,136	+43	55				
Unknown	2,719		7				

Based on patient county of residence when known *Change in cases from last report

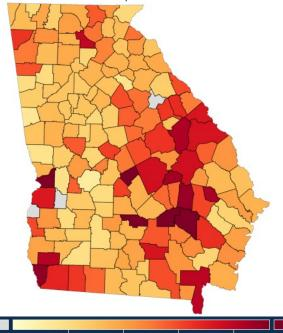
Number in red indicates increase in cases


Cumulative Cases

	Positives	Fatalities
Georgia	246,741	4,904
U.S.	5,553,164	173,699
World	22,504,386	789,623

COVID-19 Reported Cases per 100,000 People Last 14 Days by County

Rates may not be accurate when case counts are <5 and are not presented.





^{*}Current Confirmed COVID-19 Hospitalizations: 2,506

*** Pulled from DPH's 2:50 p.m. Status Report

Mega-Testing Site

The Georgia Department of Public Health (DPH) in partnership with Governor Brian Kemp, U.S. Surgeon General Jerome Adams, GEMA/HS and Hartsfield-Jackson Atlanta International Airport announces the opening of a COVID-19 megatesting site. The mega-testing site which has the capacity to test 5,000 people a day is located at: 1800 Sullivan Road, College Park, Georgia, 30337. Monday-Friday, 9 a.m. - 5 p.m. from August 10 - August 26 Testing is available to all Georgians regardless of symptoms, however appointments and online registrations are recommended.

To register online and to make an appointment, go to doineedacovid19test.com. There is no charge for testing.

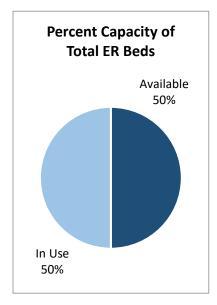
Fatality Statistics						
Average Age 73 years old						
Age Range	7 to 90+ years old					
Male	2,551					
Female	2,350					
Unknown	3					

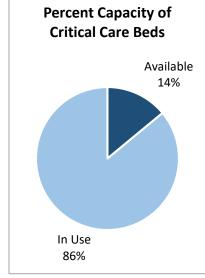
References

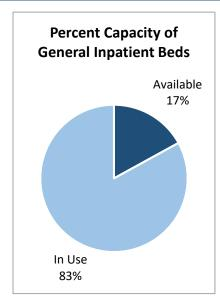
www.DoINeedaCOVID19Test.com www.dph.georgia.gov www.gema.ga.gov www.cdc.gov www.coronavirus.gov

COVID-19 Hotline

^{**}Does not include persons under investigation for COVID-19







Adult Ventilator Statistics						
Capacity	2,883					
In Use	1,179 (41%)					
Availability	1,704 (59%)					

	ER Beds			Critic	Critical Care Beds			General Inpatient Beds		
	Сар	Use	Avail	Сар	Use	Avail	Сар	Use	Avail	
Region A	133	44	89	49	38	11	464	194	270	
Region B	185	50	135	158	127	31	787	638	149	
Region C	224	99	125	163	147	16	800	769	31	
Region D	1,007	651	356	1,215	1,023	192	4,843	4,058	785	
Region E	142	64	78	70	66	4	600	531	69	
Region F	306	167	139	230	212	18	1,488	1,374	114	
Region G	229	107	122	178	131	47	1,254	1,006	248	
Region H	89	38	51	40	37	3	263	204	59	
Region I	142	61	81	94	88	6	649	575	74	
Region J	330	150	180	278	251	27	1,061	901	160	
Region K	161	84	77	106	92	14	759	586	173	
Region L	108	37	71	73	70	3	508	361	147	
Region M	90	34	56	73	58	15	332	222	110	
Region N	283	120	163	227	210	17	1,214	1,073	141	
TOTALS	3,429	1,706	1,723	2,954	2,550	404	15,022	12,492	2,530	





Published August 21, 2020 3:56 pm

Changes are in RED

Situation Report #155

Most Impacted Counties

Counties	Cases	*Change	Fatalities
Fulton	23,375	+307	486
Gwinnett	22,786	+331	302
DeKalb	15,731	+126	272
Cobb	15,687	+238	358
Hall	6,916	+68	115
Chatham	6,571	+73	110
Clayton	5,914	+87	119
Richmond	5,553	+97	110
Muscogee	5,231	+36	117
Bibb	4,393	+39	95
Cherokee	4,262	+76	69
Henry	4,006	+58	59
Whitfield	3,805	+15	43
Lowndes	3,335	+29	54
Douglas	2,992	+29	60
Columbia	2,912	+43	36
Dougherty	2,869	+6	173
Glynn	2,822	+14	61
Forsyth	2,754	+44	31
Troup	2,483	+29	78
Clarke	2,416	+44	23
Houston	2,374	+41	63
Bartow	2,189	+30	66
Carroll	2,175	+39	56
Unknown	2,689		6

Based on patient county of residence when known

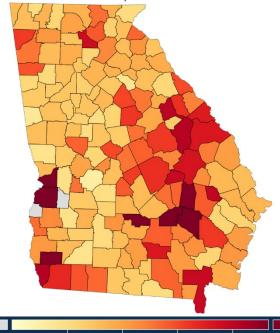
Number in red indicates increase in cases

Cumulative Cases

	Positives	Fatalities
Georgia	249,630	4,998
U.S.	5,600,107	174,761
World	22,780,595	795,383

COVID-19 Reported Cases per 100,000 People Last 14 Days by County

Rates may not be accurate when case counts are <5 and are not presented.





^{*}Current Confirmed COVID-19 Hospitalizations: 2,408

*** Pulled from DPH's 2:50 p.m. Status Report

Mega-Testing Site

The Georgia Department of Public Health (DPH) in partnership with Governor Brian Kemp, U.S. Surgeon General Jerome Adams, GEMA/HS and Hartsfield-Jackson Atlanta International Airport announces the opening of a COVID-19 megatesting site. The mega-testing site which has the capacity to test 5,000 people a day is located at: 1800 Sullivan Road, College Park, Georgia, 30337. Monday-Friday, 9 a.m. - 5 p.m. from August 10 - August 26 Testing is available to all Georgians regardless of symptoms, however appointments and online registrations are recommended.

To register online and to make an appointment, go to doineedacovid19test.com. There is no charge for testing.

Fatality Statistics						
Average Age	73 years old					
Age Range	7 to 90+ years old					
Male	2,599					
Female	2,394					
Unknown	5					

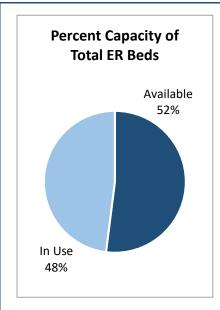
References

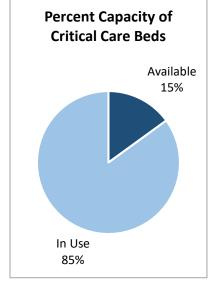
www.DoINeedaCOVID19Test.com www.dph.georgia.gov www.gema.ga.gov www.cdc.gov www.coronavirus.gov

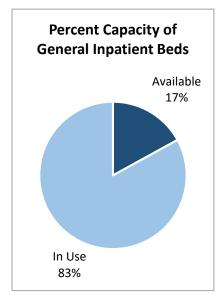
COVID-19 Hotline

^{*}Change in cases from last report

^{**}Does not include persons under investigation for COVID-19








Adult Ventilator Statistics						
Capacity	2,888					
In Use	1,179 (41%)					
Availability	1,709 (59%)					

	ER Beds			Critic	al Care B	eds	General Inpatient Beds		
	Сар	Use	Avail	Сар	Use	Avail	Сар	Use	Avail
Region A	133	31	102	49	41	8	464	215	249
Region B	185	52	133	158	130	28	787	622	165
Region C	224	86	138	163	149	14	800	753	47
Region D	1,007	577	430	1,220	992	228	4,844	4,097	747
Region E	142	56	86	70	66	4	599	511	88
Region F	306	203	103	230	210	20	1,474	1,368	106
Region G	229	111	118	178	131	47	1,254	996	258
Region H	89	28	61	40	39	1	263	187	76
Region I	142	62	80	100	89	11	651	564	87
Region J	330	156	174	278	240	38	1,061	858	203
Region K	161	52	109	114	101	13	757	582	175
Region L	108	31	77	73	67	6	508	375	133
Region M	90	60	30	73	62	11	332	220	112
Region N	283	142	141	228	213	15	1,213	1,043	170
TOTALS	3,429	1,647	1,782	2,974	2,530	444	15,007	12,391	2,616





Published August 22, 2020 3:56 pm

Changes are in RED

Situation Report #156

Most Impacted Counties

	rt iiiipat	ica cou	
Counties	Cases	*Change	Fatalities
Fulton	23,622	+247	489
Gwinnett	22,991	+205	304
DeKalb	15,860	+129	278
Cobb	15,816	+129	368
Hall	6,981	+65	116
Chatham	6,632	+61	114
Clayton	5,980	+66	121
Richmond	5,590	+37	114
Muscogee	5,265	+34	120
Bibb	4,496	+103	98
Cherokee	4,319	+57	70
Henry	4,087	+81	66
Whitfield	3,819	+14	44
Lowndes	3,342	+7	56
Douglas	3,015	+23	61
Columbia	2,936	+24	36
Dougherty	2,888	+19	174
Glynn	2,856	+34	61
Forsyth	2,797	+43	31
Troup	2,496	+13	79
Clarke	2,473	+57	24
Houston	2,415	+41	63
Bartow	2,225	+36	66
Carroll	2,193	+18	56
Unknown	2,685		4

Based on patient county of residence when known *Change in cases from last report

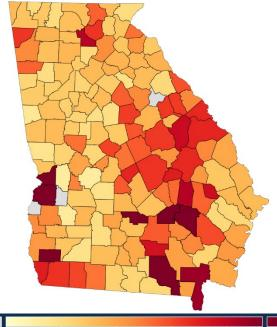
Number in red indicates increase in cases

Cumulative Cases

	Positives	Fatalities
Georgia	252,222	5,092
U.S.	5,648,235	175,843
World	23,037,518	801,060

COVID-19 Reported Cases per 100,000 People Last 14 Days by County

Rates may not be accurate when case counts are <5 and are not presented.





*Current Confirmed COVID-19 Hospitalizations: 2,361

*** Pulled from DPH's 2:50 p.m. Status Report

Mega-Testing Site

The Georgia Department of Public Health (DPH) in partnership with Governor Brian Kemp, U.S. Surgeon General Jerome Adams, GEMA/HS and Hartsfield-Jackson Atlanta International Airport announces the opening of a COVID-19 megatesting site. The mega-testing site which has the capacity to test 5,000 people a day is located at: 1800 Sullivan Road, College Park, Georgia, 30337. Monday-Friday, 9 a.m. - 5 p.m. from August 10 - August 26 Testing is available to all Georgians regardless of symptoms, however appointments and online registrations are recommended.

To register online and to make an appointment, go to <u>doineedacovid19test.com</u>. There is no charge for testing.

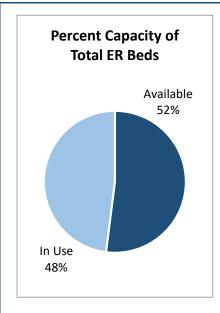
Fatality Statistics					
73 years old					
7 to 90+ years old					
2,638					
2,447					
7					


References

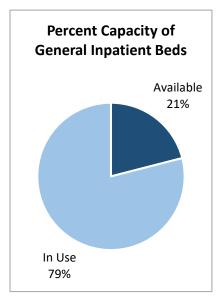
www.DoINeedaCOVID19Test.com www.dph.georgia.gov www.gema.ga.gov www.cdc.gov www.coronavirus.gov

COVID-19 Hotline

^{**}Does not include persons under investigation for COVID-19








Adult Ventilator Statistics					
Capacity	2,888				
In Use	1,137 (39%)				
Availability	1,751 (61%)				

		ER Beds		Critic	al Care B	eds	Genera	ıl Inpatient	Beds
	Сар	Use	Avail	Сар	Use	Avail	Сар	Use	Avail
Region A	133	28	105	49	40	9	464	194	270
Region B	185	40	145	158	117	41	787	583	204
Region C	224	102	122	163	154	9	800	734	66
Region D	1,007	633	374	1,208	1,000	208	4,822	3,898	924
Region E	142	69	73	70	62	8	599	482	117
Region F	306	169	137	231	208	23	1,484	1,328	156
Region G	229	110	119	178	130	48	1,254	975	279
Region H	89	25	67	40	37	3	256	169	87
Region I	142	81	61	98	83	15	644	542	102
Region J	330	154	176	278	249	29	1,061	834	227
Region K	161	42	119	114	94	20	757	533	224
Region L	108	28	80	73	66	7	508	359	149
Region M	90	48	42	73	63	10	332	211	121
Region N	283	134	149	229	200	29	1,204	1,022	182
TOTALS	3,429	1,663	1,769	2,962	2,503	459	14,972	11,864	3,108





Published August 23, 2020 3:45 pm

Changes are in RED

Situation Report #157

Most Impacted Counties

Counties	Cases	*Change	Fatalities
Fulton	23,751	+129	490
Gwinnett	23,096	+105	306
DeKalb	15,959	+99	278
Cobb	15,931	+115	369
Hall	7,004	+23	116
Chatham	6,665	+33	115
Clayton	6,042	+62	121
Richmond	5,641	+51	114
Muscogee	5,286	+21	120
Bibb	4,524	+28	98
Cherokee	4,369	+50	72
Henry	4,117	+30	66
Whitfield	3,841	+22	46
Lowndes	3,360	+18	56
Douglas	3,029	+14	62
Columbia	2,955	+19	40
Dougherty	2,904	+16	174
Glynn	2,875	+19	64
Forsyth	2,808	+11	31
Troup	2,503	+7	79
Clarke	2,491	+18	25
Houston	2,431	+16	63
Bartow	2,240	+15	66
Carroll	2,208	+15	56
Unknown	2,769		4

Based on patient county of residence when known *Change in cases from last report

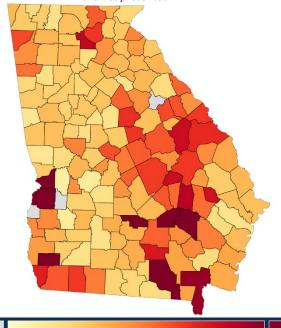
Number in red indicates increase in cases

Cumulative Cases

	Positives	Fatalities
Georgia	253,949	5,132
U.S.	5,686,305	176,583
World	23,279,446	806,122

COVID-19 Reported Cases per 100,000 People Last 14 Days by County

Rates may not be accurate when case counts are <5 and are not presented.





^{*}Current Confirmed COVID-19 Hospitalizations: 2,360

*** Pulled from DPH's 2:50 p.m. Status Report

Mega-Testing Site

The Georgia Department of Public Health (DPH) in partnership with Governor Brian Kemp, U.S. Surgeon General Jerome Adams, GEMA/HS and Hartsfield-Jackson Atlanta International Airport announces the opening of a COVID-19 megatesting site. The mega-testing site which has the capacity to test 5,000 people a day is located at: 1800 Sullivan Road, College Park, Georgia, 30337. Monday-Friday, 9 a.m. - 5 p.m. from August 10 - August 26 Testing is available to all Georgians regardless of symptoms, however appointments and online registrations are recommended.

To register online and to make an appointment, go to <u>doineedacovid19test.com</u>. There is no charge for testing.

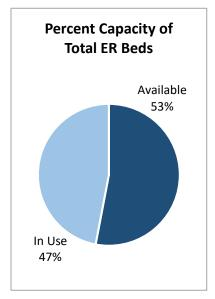
Fatality Statistics					
Average Age	73 years old				
Age Range	7 to 90+ years old				
Male	2,657				
Female	2,467				
Unknown	8				

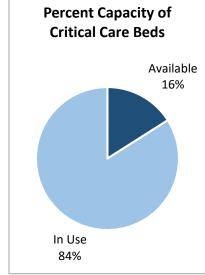
References

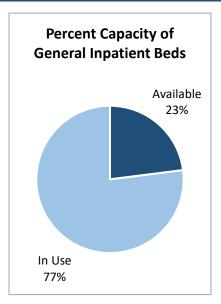
www.DoINeedaCOVID19Test.com www.dph.georgia.gov www.gema.ga.gov www.cdc.gov www.coronavirus.gov

COVID-19 Hotline

^{**}Does not include persons under investigation for COVID-19

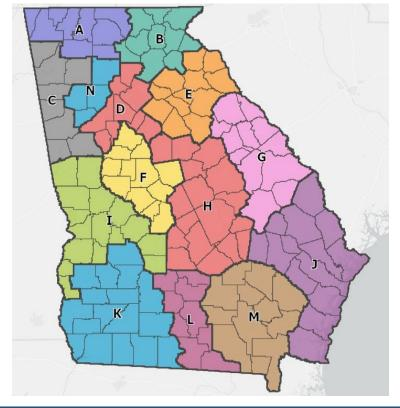






Adult Ventilator Statistics						
Capacity	2,891					
In Use	1,122 (39%)					
Availability	1,769 (61%)					

		ER Beds		Critic	al Care B	eds	Genera	l Inpatient	Beds
	Сар	Use	Avail	Сар	Use	Avail	Сар	Use	Avail
Region A	133	47	86	49	38	11	464	162	302
Region B	185	36	149	158	112	46	787	597	190
Region C	224	97	127	163	147	16	800	678	122
Region D	1,007	613	394	1,206	991	215	4,824	3,653	1,171
Region E	142	58	84	70	61	9	599	479	120
Region F	306	168	138	228	207	21	1,482	1,310	172
Region G	229	114	115	178	130	48	1,254	950	304
Region H	89	29	63	40	39	1	258	170	87
Region I	142	51	91	96	86	10	645	536	109
Region J	330	161	169	278	252	26	1,061	803	258
Region K	161	51	110	112	95	17	759	516	243
Region L	108	33	75	73	64	9	508	328	180
Region M	90	50	40	73	61	12	332	228	104
Region N	283	102	181	223	196	27	1,185	1,035	150
TOTALS	3,429	1,610	1,822	2,947	2,479	468	14,958	11,445	3,512





Published August 24, 2020 3:30 pm

Changes are in RED

Situation Report #158

Most Impacted Counties

	, mpac		
Counties	Cases	*Change	Fatalities
Fulton	23,825	+74	490
Gwinnett	23,178	+82	306
Cobb	16,055	+124	370
DeKalb	16,004	+45	280
Hall	7,020	+16	116
Chatham	6,730	+65	115
Clayton	6,087	+45	122
Richmond	5,691	+50	114
Muscogee	5,304	+18	122
Bibb	5,302	+778	98
Cherokee	4,412	+43	72
Henry	4,145	+28	67
Whitfield	3,851	+10	47
Lowndes	3,368	+8	57
Douglas	3,048	+19	62
Columbia	2,978	+23	40
Dougherty	2,922	+18	174
Glynn	2,891	+16	64
Forsyth	2,814	+6	31
Troup	2,512	+9	79
Clarke	2,511	+20	25
Houston	2,508	+77	63
Bartow	2,256	+16	67
Carroll	2,232	+24	56
Unknown	2,668		4

Based on patient county of residence when known

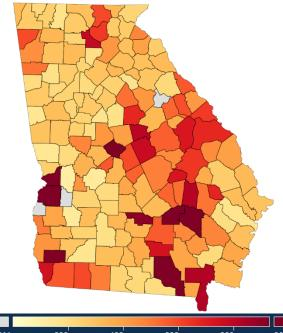
Number in red indicates increase in cases

Cumulative Cases

	Positives	Fatalities
Georgia	256,253	5,156
U.S.	5,723,181	176,991
World	23,513,905	809,999

COVID-19 Reported Cases per 100,000 People Last 14 Days by County

Rates may not be accurate when case counts are <5 and are not presented.





^{*}Current Confirmed COVID-19 Hospitalizations: 2,350

**Does not include persons under investigation for COVID-19

*** Pulled from DPH's 2:50 p.m. Status Report

COVID-19 Mega-Testing Site Schedule Extension

The COVID-19 mega-testing site initially scheduled to be in operation from August 10 - August 26, has extended its calendar through **September 11, 2020**.

The mega-testing site is located at: 1800 Sullivan Road, College Park, Georgia, 30337, and will operate Monday – Friday, 9 a.m. – 5 p.m. Testing is available to all Georgians regardless of symptoms, however, appointments and online registrations are recommended. There is **no charge** for testing.

To register online and to make an appointment, go to doineedacovid19test.com.

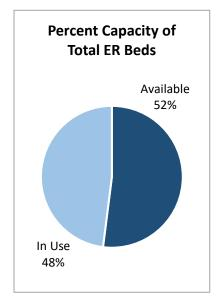
Fatality Statistics			
Average Age	73 years old		
Age Range	7 to 90+ years old		
Male	2,668		
Female	2,479		
Unknown	9		

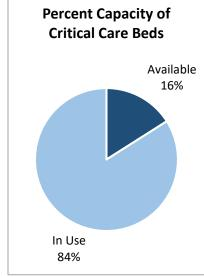
References

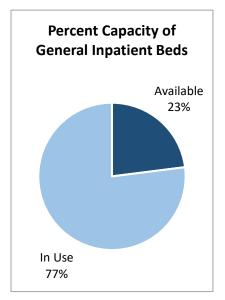
www.DoINeedaCOVID19Test.com www.dph.georgia.gov www.gema.ga.gov www.cdc.gov www.coronavirus.gov

COVID-19 Hotline

^{*}Change in cases from last report








Adult Ventilator Statistics		
Capacity	2,895	
In Use	1,118 (39%)	
Availability	1,777 (61%)	

	ER Beds		Critic	Critical Care Beds		General Inpatient Beds		Beds	
	Сар	Use	Avail	Сар	Use	Avail	Сар	Use	Avail
Region A	133	33	100	49	39	10	464	229	235
Region B	185	37	148	158	111	47	787	590	197
Region C	224	102	122	163	141	22	800	681	119
Region D	1,007	577	430	1,203	968	235	4,827	3,645	1,182
Region E	142	66	76	70	65	5	599	494	105
Region F	306	170	136	233	215	18	1,479	1,316	163
Region G	229	148	81	178	132	46	1,254	936	318
Region H	89	35	54	40	37	3	264	181	83
Region I	142	62	80	98	88	10	640	546	94
Region J	330	173	157	278	258	20	1,061	852	209
Region K	161	58	103	114	102	12	757	529	228
Region L	108	25	83	73	65	8	508	346	162
Region M	90	46	44	73	59	14	332	204	128
Region N	283	117	166	215	199	16	1,192	1,002	190
TOTALS	3,429	1,649	1,780	2,945	2,479	466	14,964	11,551	3,413





Published August 25, 2020 5:27 pm

Changes are in RED

Situation Report #159

Most Impacted Counties

Counties	Cases	*Change	Fatalities
Fulton	23,987	+162	497
Gwinnett	23,411	+233	309
Cobb	16,144	+89	373
DeKalb	16,086	+82	287
Hall	7,116	+96	118
Chatham	6,760	+30	116
Clayton	6,124	+37	128
Richmond	5,731	+40	115
Bibb	5,340	+38	106
Muscogee	5,330	+26	125
Cherokee	4,459	+47	72
Henry	4,166	+21	68
Whitfield	3,859	+8	47
Lowndes	3,379	+11	59
Douglas	3,060	+12	62
Columbia	2,995	+17	41
Dougherty	2,925	+3	176
Glynn	2,907	+16	64
Forsyth	2,884	+70	32
Clarke	2,564	+53	27
Houston	2,543	+35	64
Troup	2,516	+4	79
Bartow	2,292	+36	67
Carroll	2,216	-16	56
Unknown	2,725		4

Based on patient county of residence when known *Change in cases from last report

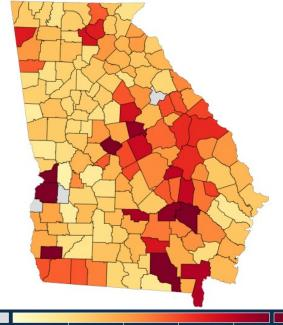
Number in red indicates increase in cases

Cumulative Cases

	Positives	Fatalities
Georgia	258,354	5,262
U.S.	5,755,002	177,773
World	23,729,008	815,029

COVID-19 Reported Cases per 100,000 People Last 14 Days by County

Rates may not be accurate when case counts are <5 and are not presented.





^{*}Current Confirmed COVID-19 Hospitalizations: 2,260

*** Pulled from DPH's 2:50 p.m. Status Report

COVID-19 Mega-Testing Site Schedule Extension

The COVID-19 mega-testing site initially scheduled to be in operation from August 10 -August 26, has extended its calendar through September 11, 2020.

The mega-testing site is located at: 1800 Sullivan Road, College Park, Georgia, 30337, and will operate Monday – Friday, 9 a.m. – 5 p.m. Testing is available to all Georgians regardless of symptoms, however, appointments and online registrations are recommended. There is **no charge** for testing.

To register online and to make an appointment, go to doineedacovid19test.com.

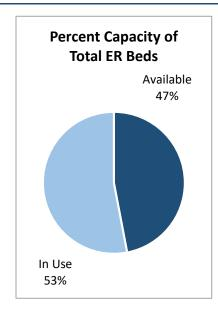
Fatality Statistics			
Average Age	73 years old		
Age Range	7 to 90+ years old		
Male	2,722		
Female	2,530		
Unknown	10		

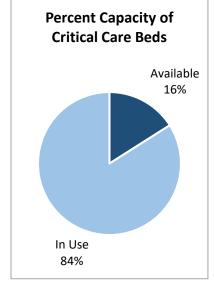
References

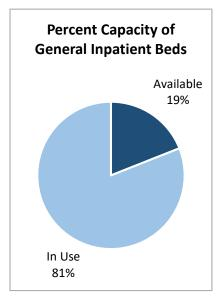
www.DoINeedaCOVID19Test.com www.dph.georgia.gov www.gema.ga.gov www.cdc.gov www.coronavirus.gov

COVID-19 Hotline

^{**}Does not include persons under investigation for COVID-19

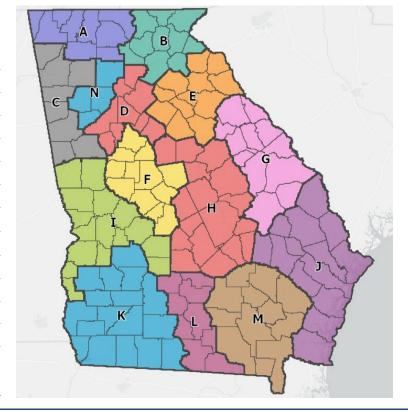






Adult Ventilator Statistics		
Capacity	2,893	
In Use	1,156 (40%)	
Availability	1,735 (60%)	

	ER Beds		Critic	Critical Care Beds		General Inpatient Beds		Beds	
	Сар	Use	Avail	Сар	Use	Avail	Сар	Use	Avail
Region A	133	45	88	49	38	11	464	245	219
Region B	185	57	128	158	122	36	790	621	169
Region C	224	149	75	163	145	18	797	713	84
Region D	1,007	723	284	1,205	964	241	4,815	3,878	937
Region E	142	42	100	70	67	3	599	517	82
Region F	306	174	132	234	217	17	1,489	1,343	146
Region G	229	113	116	178	130	48	1,254	961	293
Region H	89	38	51	40	39	1	256	194	62
Region I	142	65	77	98	87	11	652	544	108
Region J	330	154	176	278	246	32	1,065	912	153
Region K	161	71	90	113	109	4	757	523	234
Region L	108	29	79	73	69	4	508	367	141
Region M	90	50	40	73	56	17	332	207	125
Region N	283	112	171	223	192	31	1,173	1,013	160
TOTALS	3,429	1,822	1,607	2,955	2,481	474	14,951	12,038	2,913





Published August 26, 2020 3:24 pm

Changes are in RED

Situation Report #160

Most Impacted Counties

Counties	Cases	*Change	Fatalities
Fulton	24,211	+224	497
Gwinnett	23,636	+225	314
Cobb	16,369	+225	381
DeKalb	16,193	+107	287
Hall	7,266	+150	118
Chatham	6,802	+42	118
Clayton	6,283	+159	128
Richmond	5,773	+42	116
Muscogee	5,361	+31	126
Bibb	5,327	-13	110
Cherokee	4,565	+106	74
Henry	4,263	+97	69
Whitfield	3,878	+19	49
Lowndes	3,402	+23	61
Douglas	3,092	+32	62
Columbia	3,028	+33	41
Dougherty	2,939	+14	177
Forsyth	2,938	+54	31
Glynn	2,935	+28	64
Clarke	2,628	+64	26
Houston	2,567	+24	64
Troup	2,540	+24	81
Bartow	2,325	+33	67
Carroll	2,227	+11	56
Unknown	2,597		5

Based on patient county of residence when known *Change in cases from last report

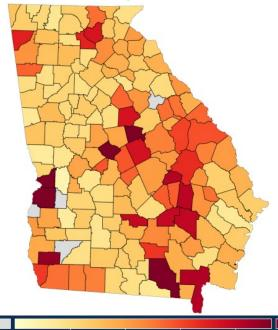
Number in red indicates increase in cases

Cumulative Cases

	Positives	Fatalities
Georgia	260,590	5,311
U.S.	5,800,472	179,150
World	23,992,899	821,559

COVID-19 Reported Cases per 100,000 People Last 14 Days by County

Rates may not be accurate when case counts are <5 and are not presented.





*Current Confirmed COVID-19 Hospitalizations: 2,227

*** Pulled from DPH's 2:50 p.m. Status Report

COVID-19 Mega-Testing Site Schedule Extension

The COVID-19 mega-testing site initially scheduled to be in operation from August 10 - August 26, has extended its calendar through **September 11, 2020**.

The mega-testing site is located at: 1800 Sullivan Road, College Park, Georgia, 30337, and will operate Monday – Friday, 9 a.m. – 5 p.m. Testing is available to all Georgians regardless of symptoms, however, appointments and online registrations are recommended. There is **no charge** for testing.

To register online and to make an appointment, go to doineedacovid19test.com.


Fatality Statistics			
Average Age	73 years old		
Age Range	7 to 90+ years old		
Male	2,745		
Female	2,558		
Unknown	8		

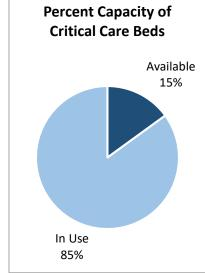
References

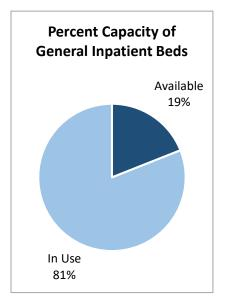
www.DoINeedaCOVID19Test.com www.dph.georgia.gov www.gema.ga.gov www.cdc.gov www.coronavirus.gov

COVID-19 Hotline

^{**}Does not include persons under investigation for COVID-19








Adult Ventilator Statistics			
Capacity	2,897		
In Use	1,158 (40%)		
Availability	1,739 (60%)		

	ER Beds			Critic	al Care B	eds	General Inpatient Beds		
	Сар	Use	Avail	Сар	Use	Avail	Сар	Use	Avail
Region A	133	41	92	49	40	9	464	254	210
Region B	185	36	149	158	119	39	790	596	194
Region C	224	110	114	163	146	17	797	748	49
Region D	1,007	669	338	1,208	1,000	208	4,823	3,941	882
Region E	142	54	88	70	62	8	599	507	92
Region F	306	181	125	234	216	18	1,476	1,315	161
Region G	229	134	95	178	128	50	1,254	1,024	230
Region H	89	33	56	40	37	3	267	180	87
Region I	142	55	87	99	87	12	654	574	80
Region J	330	176	154	278	259	19	1,065	921	144
Region K	161	67	94	117	109	8	762	531	231
Region L	108	41	67	73	68	5	508	396	112
Region M	90	48	42	73	56	17	332	202	130
Region N	283	99	184	228	195	33	1,209	1,029	180
TOTALS	3,429	1,744	1,685	2,968	2,522	446	15,000	12,218	2,782





Published August 27, 2020 4:03 pm

Changes are in RED

Situation Report #161

Most Impacted Counties

Counties Cases *Change Fatalities Fulton 24,378 +167 498 Gwinnett 23,812 +176 322 Cobb 16,536 +167 381 DeKalb 16,278 +85 293 Hall 7,365 +99 120 Chatham 6,866 +64 121 Clayton 6,344 +61 132 Richmond 5,853 +80 117 Muscogee 5,384 +23 126 Bibb 5,351 +24 113 Cherokee 4,653 +88 75 Henry 4,310 +47 71 Whitfield 3,902 +24 50 Lowndes 3,426 +24 63 Douglas 3,105 +13 62 Columbia 3,055 +27 43 Forsyth 2,975 +37 31 Glynn 2,957 +22		•		
Gwinnett 23,812 +176 322 Cobb 16,536 +167 381 DeKalb 16,278 +85 293 Hall 7,365 +99 120 Chatham 6,866 +64 121 Clayton 6,344 +61 132 Richmond 5,853 +80 117 Muscogee 5,384 +23 126 Bibb 5,351 +24 113 Cherokee 4,653 +88 75 Henry 4,310 +47 71 Whitfield 3,902 +24 50 Lowndes 3,426 +24 63 Douglas 3,105 +13 62 Columbia 3,055 +27 43 Forsyth 2,975 +37 31 Glynn 2,957 +22 65 Dougherty 2,949 +10 178 Clarke 2,691 +63 26 Houston 2,587 +20 65 Troup<	Counties	Cases	*Change	Fatalities
Cobb 16,536 +167 381 DeKalb 16,278 +85 293 Hall 7,365 +99 120 Chatham 6,866 +64 121 Clayton 6,344 +61 132 Richmond 5,853 +80 117 Muscogee 5,384 +23 126 Bibb 5,351 +24 113 Cherokee 4,653 +88 75 Henry 4,310 +47 71 Whitfield 3,902 +24 50 Lowndes 3,426 +24 63 Douglas 3,105 +13 62 Columbia 3,055 +27 43 Forsyth 2,975 +37 31 Glynn 2,957 +22 65 Dougherty 2,949 +10 178 Clarke 2,691 +63 26 Houston 2,587 +20 65 Troup 2,557 +17 82 Bartow	Fulton	24,378	+167	498
DeKalb 16,278 +85 293 Hall 7,365 +99 120 Chatham 6,866 +64 121 Clayton 6,344 +61 132 Richmond 5,853 +80 117 Muscogee 5,384 +23 126 Bibb 5,351 +24 113 Cherokee 4,653 +88 75 Henry 4,310 +47 71 Whitfield 3,902 +24 50 Lowndes 3,426 +24 63 Douglas 3,105 +13 62 Columbia 3,055 +27 43 Forsyth 2,975 +37 31 Glynn 2,957 +22 65 Dougherty 2,949 +10 178 Clarke 2,691 +63 26 Houston 2,587 +20 65 Troup 2,557 +17 82 Bartow 2,361 +36 68 Carroll	Gwinnett	23,812	+176	322
Hall 7,365 +99 120 Chatham 6,866 +64 121 Clayton 6,344 +61 132 Richmond 5,853 +80 117 Muscogee 5,384 +23 126 Bibb 5,351 +24 113 Cherokee 4,653 +88 75 Henry 4,310 +47 71 Whitfield 3,902 +24 50 Lowndes 3,426 +24 63 Douglas 3,105 +13 62 Columbia 3,055 +27 43 Forsyth 2,975 +37 31 Glynn 2,957 +22 65 Dougherty 2,949 +10 178 Clarke 2,691 +63 26 Houston 2,587 +20 65 Troup 2,557 +17 82 Bartow 2,361 +36 68 Carroll 2,260 +33 57	Cobb	16,536	+167	381
Chatham 6,866 +64 121 Clayton 6,344 +61 132 Richmond 5,853 +80 117 Muscogee 5,384 +23 126 Bibb 5,351 +24 113 Cherokee 4,653 +88 75 Henry 4,310 +47 71 Whitfield 3,902 +24 50 Lowndes 3,426 +24 63 Douglas 3,105 +13 62 Columbia 3,055 +27 43 Forsyth 2,975 +37 31 Glynn 2,957 +22 65 Dougherty 2,949 +10 178 Clarke 2,691 +63 26 Houston 2,587 +20 65 Troup 2,557 +17 82 Bartow 2,361 +36 68 Carroll 2,260 +33 57	DeKalb	16,278	+85	293
Clayton 6,344 +61 132 Richmond 5,853 +80 117 Muscogee 5,384 +23 126 Bibb 5,351 +24 113 Cherokee 4,653 +88 75 Henry 4,310 +47 71 Whitfield 3,902 +24 50 Lowndes 3,426 +24 63 Douglas 3,105 +13 62 Columbia 3,055 +27 43 Forsyth 2,975 +37 31 Glynn 2,957 +22 65 Dougherty 2,949 +10 178 Clarke 2,691 +63 26 Houston 2,587 +20 65 Troup 2,557 +17 82 Bartow 2,361 +36 68 Carroll 2,260 +33 57	Hall	7,365	+99	120
Richmond 5,853 +80 117 Muscogee 5,384 +23 126 Bibb 5,351 +24 113 Cherokee 4,653 +88 75 Henry 4,310 +47 71 Whitfield 3,902 +24 50 Lowndes 3,426 +24 63 Douglas 3,105 +13 62 Columbia 3,055 +27 43 Forsyth 2,975 +37 31 Glynn 2,957 +22 65 Dougherty 2,949 +10 178 Clarke 2,691 +63 26 Houston 2,587 +20 65 Troup 2,557 +17 82 Bartow 2,361 +36 68 Carroll 2,260 +33 57	Chatham	6,866	+64	121
Muscogee 5,384 +23 126 Bibb 5,351 +24 113 Cherokee 4,653 +88 75 Henry 4,310 +47 71 Whitfield 3,902 +24 50 Lowndes 3,426 +24 63 Douglas 3,105 +13 62 Columbia 3,055 +27 43 Forsyth 2,975 +37 31 Glynn 2,957 +22 65 Dougherty 2,949 +10 178 Clarke 2,691 +63 26 Houston 2,587 +20 65 Troup 2,557 +17 82 Bartow 2,361 +36 68 Carroll 2,260 +33 57	Clayton	6,344	+61	132
Bibb 5,351 +24 113 Cherokee 4,653 +88 75 Henry 4,310 +47 71 Whitfield 3,902 +24 50 Lowndes 3,426 +24 63 Douglas 3,105 +13 62 Columbia 3,055 +27 43 Forsyth 2,975 +37 31 Glynn 2,957 +22 65 Dougherty 2,949 +10 178 Clarke 2,691 +63 26 Houston 2,587 +20 65 Troup 2,557 +17 82 Bartow 2,361 +36 68 Carroll 2,260 +33 57	Richmond	5,853	+80	117
Cherokee 4,653 +88 75 Henry 4,310 +47 71 Whitfield 3,902 +24 50 Lowndes 3,426 +24 63 Douglas 3,105 +13 62 Columbia 3,055 +27 43 Forsyth 2,975 +37 31 Glynn 2,957 +22 65 Dougherty 2,949 +10 178 Clarke 2,691 +63 26 Houston 2,587 +20 65 Troup 2,557 +17 82 Bartow 2,361 +36 68 Carroll 2,260 +33 57	Muscogee	5,384	+23	126
Henry 4,310 +47 71 Whitfield 3,902 +24 50 Lowndes 3,426 +24 63 Douglas 3,105 +13 62 Columbia 3,055 +27 43 Forsyth 2,975 +37 31 Glynn 2,957 +22 65 Dougherty 2,949 +10 178 Clarke 2,691 +63 26 Houston 2,587 +20 65 Troup 2,557 +17 82 Bartow 2,361 +36 68 Carroll 2,260 +33 57	Bibb	5,351	+24	113
Whitfield 3,902 +24 50 Lowndes 3,426 +24 63 Douglas 3,105 +13 62 Columbia 3,055 +27 43 Forsyth 2,975 +37 31 Glynn 2,957 +22 65 Dougherty 2,949 +10 178 Clarke 2,691 +63 26 Houston 2,587 +20 65 Troup 2,557 +17 82 Bartow 2,361 +36 68 Carroll 2,260 +33 57	Cherokee	4,653	+88	75
Lowndes 3,426 +24 63 Douglas 3,105 +13 62 Columbia 3,055 +27 43 Forsyth 2,975 +37 31 Glynn 2,957 +22 65 Dougherty 2,949 +10 178 Clarke 2,691 +63 26 Houston 2,587 +20 65 Troup 2,557 +17 82 Bartow 2,361 +36 68 Carroll 2,260 +33 57	Henry	4,310	+47	71
Douglas 3,105 +13 62 Columbia 3,055 +27 43 Forsyth 2,975 +37 31 Glynn 2,957 +22 65 Dougherty 2,949 +10 178 Clarke 2,691 +63 26 Houston 2,587 +20 65 Troup 2,557 +17 82 Bartow 2,361 +36 68 Carroll 2,260 +33 57	Whitfield	3,902	+24	50
Columbia 3,055 +27 43 Forsyth 2,975 +37 31 Glynn 2,957 +22 65 Dougherty 2,949 +10 178 Clarke 2,691 +63 26 Houston 2,587 +20 65 Troup 2,557 +17 82 Bartow 2,361 +36 68 Carroll 2,260 +33 57	Lowndes	3,426	+24	63
Forsyth 2,975 +37 31 Glynn 2,957 +22 65 Dougherty 2,949 +10 178 Clarke 2,691 +63 26 Houston 2,587 +20 65 Troup 2,557 +17 82 Bartow 2,361 +36 68 Carroll 2,260 +33 57	Douglas	3,105	+13	62
Glynn 2,957 +22 65 Dougherty 2,949 +10 178 Clarke 2,691 +63 26 Houston 2,587 +20 65 Troup 2,557 +17 82 Bartow 2,361 +36 68 Carroll 2,260 +33 57	Columbia	3,055	+27	43
Dougherty 2,949 +10 178 Clarke 2,691 +63 26 Houston 2,587 +20 65 Troup 2,557 +17 82 Bartow 2,361 +36 68 Carroll 2,260 +33 57	Forsyth	2,975	+37	31
Clarke 2,691 +63 26 Houston 2,587 +20 65 Troup 2,557 +17 82 Bartow 2,361 +36 68 Carroll 2,260 +33 57	Glynn	2,957	+22	65
Houston 2,587 +20 65 Troup 2,557 +17 82 Bartow 2,361 +36 68 Carroll 2,260 +33 57	Dougherty	2,949	+10	178
Troup 2,557 +17 82 Bartow 2,361 +36 68 Carroll 2,260 +33 57	Clarke	2,691	+63	26
Bartow 2,361 +36 68 Carroll 2,260 +33 57	Houston	2,587	+20	65
Carroll 2,260 +33 57	Troup	2,557	+17	82
	Bartow	2,361	+36	68
Unknown 2,564 4	Carroll	2,260	+33	57
	Unknown	2,564		4

Based on patient county of residence when known

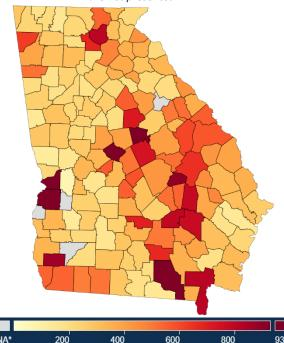
Number in red indicates increase in cases

Cumulative Cases

	Positives	Fatalities			
Georgia	263,074	5,393			
U.S.	5,854,342	180,380			
World	24,279,315	827,801			

COVID-19 Reported Cases per 100,000 People Last 14 Days by County

Rates may not be accurate when case counts are <5 and are not presented.



*Current Confirmed COVID-19 Hospitalizations: 2,129

*** Pulled from DPH's 2:50 p.m. Status Report

COVID-19 Mega-Testing Site Schedule Extension

The COVID-19 mega-testing site initially scheduled to be in operation from August 10 - August 26, has extended its calendar through **September 11, 2020**.

The mega-testing site is located at: 1800 Sullivan Road, College Park, Georgia, 30337, and will operate Monday – Friday, 9 a.m. – 5 p.m. Testing is available to all Georgians regardless of symptoms, however, appointments and online registrations are recommended. There is **no charge** for testing.

To register online and to make an appointment, go to doineedacovid19test.com.

Fatality Statistics						
Average Age	73 years old					
Age Range	7 to 90+ years old					
Male	2,780					
Female	2,605					
Unknown	8					

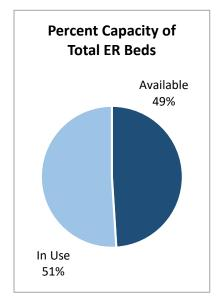
References


www.DoINeedaCOVID19Test.com www.dph.georgia.gov www.gema.ga.gov www.cdc.gov www.coronavirus.gov

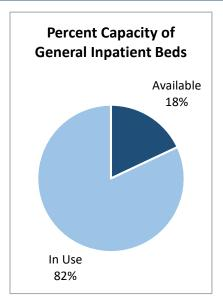
COVID-19 Hotline

^{*}Change in cases from last report

^{**}Does not include persons under investigation for COVID-19








Adult Ventilator Statistics						
Capacity	2,903					
In Use	1,133 (39%)					
Availability	1,770 (61%)					

	ER Beds			Critic	al Care B	eds	General Inpatient Beds		
	Сар	Use	Avail	Сар	Use	Avail	Сар	Use	Avail
Region A	133	35	98	49	39	10	464	232	232
Region B	185	42	143	158	121	37	797	602	195
Region C	224	121	103	163	133	30	797	722	75
Region D	1,007	636	371	1,213	985	228	4,853	3,979	874
Region E	142	36	106	70	61	9	599	522	77
Region F	306	182	124	233	217	16	1,471	1,346	125
Region G	229	133	96	178	132	46	1,254	1,039	215
Region H	89	43	46	40	37	3	255	173	82
Region I	142	68	74	94	86	8	648	587	61
Region J	330	198	132	278	246	32	1,065	906	159
Region K	161	71	90	117	107	10	769	569	200
Region L	108	26	82	73	64	9	508	399	109
Region M	90	54	36	73	52	21	332	207	125
Region N	283	105	178	225	196	29	1,234	1,040	194
TOTALS	3,429	1,750	1,679	2,964	2,476	488	15,046	12,323	2,723





Published August 28, 2020 3:39 pm

Changes are in RED

Situation Report #162

Most Impacted Counties

Counties	Conn	*Change	Fatalities
Counties	Cases	*Change	Fatalities
Fulton	24,586	+208	503
Gwinnett	23,972	+160	324
Cobb	16,630	+94	387
DeKalb	16,368	+90	296
Hall	7,475	+110	122
Chatham	6,935	+69	120
Clayton	6,366	+22	132
Richmond	5,916	+63	120
Muscogee	5,402	+18	129
Bibb	5,365	+14	115
Cherokee	4,720	+67	76
Henry	4,335	+25	73
Whitfield	3,932	+30	50
Lowndes	3,438	+12	64
Douglas	3,123	+18	62
Columbia	3,085	+30	44
Forsyth	3,015	+40	32
Glynn	2,985	+28	70
Dougherty	2,962	+13	178
Clarke	2,737	+46	26
Houston	2,600	+13	65
Troup	2,570	+13	84
Bartow	2,376	+15	69
Carroll	2,286	+26	58
Unknown	2,497		4

Based on patient county of residence when known *Change in cases from last report

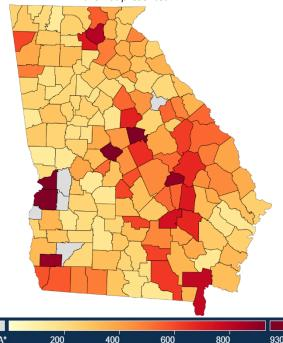
Number in red indicates increase in cases

Cumulative Cases

	Positives	Fatalities
Georgia	265,372	5,471
U.S.	5,892,779	181,265
World	24,554,491	833,318

COVID-19 Reported Cases per 100,000 People Last 14 Days by County

Rates may not be accurate when case counts are <5 and are not presented.



*Current Confirmed COVID-19 Hospitalizations: 2,081

*** Pulled from DPH's 2:50 p.m. Status Report

COVID-19 Mega-Testing Site Schedule Extension

The COVID-19 mega-testing site initially scheduled to be in operation from August 10 - August 26, has extended its calendar through **September 11, 2020**.

The mega-testing site is located at: 1800 Sullivan Road, College Park, Georgia, 30337, and will operate Monday – Friday, 9 a.m. – 5 p.m. Testing is available to all Georgians regardless of symptoms, however, appointments and online registrations are recommended. There is **no charge** for testing.

To register online and to make an appointment, go to doineedacovid19test.com.

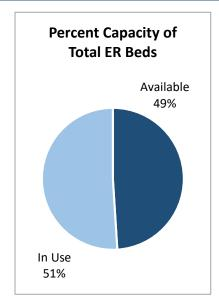
Fatality Statistics					
Average Age	73 years old				
Age Range	1 to 90+ years old				
Male	2,819				
Female	2,644				
Unknown	8				

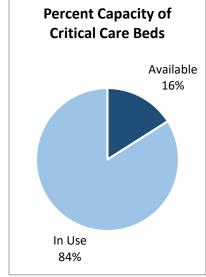
References

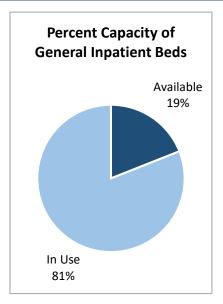
www.DoINeedaCOVID19Test.com www.dph.georgia.gov www.gema.ga.gov www.cdc.gov www.coronavirus.gov

COVID-19 Hotline

^{**}Does not include persons under investigation for COVID-19








Adult Ventilator Statistics					
Capacity	2,899				
In Use	1,118 (39%)				
Availability	1,781 (61%)				

		ER Beds		Critic	al Care B	eds	Genera	ıl Inpatient	Beds
	Сар	Use	Avail	Сар	Use	Avail	Сар	Use	Avail
Region A	133	41	92	49	40	9	464	231	233
Region B	185	60	125	158	114	44	797	610	187
Region C	224	93	131	163	137	26	797	721	76
Region D	1,007	614	393	1,214	999	215	4,858	3,972	886
Region E	142	41	101	70	61	9	599	489	110
Region F	306	172	134	234	215	19	1,477	1,312	165
Region G	229	108	121	178	127	51	1,254	993	261
Region H	89	25	64	40	40	0	264	188	76
Region I	142	60	82	98	87	11	648	567	81
Region J	330	178	152	278	263	15	1,065	895	170
Region K	161	100	60	117	108	9	769	591	178
Region L	108	27	81	73	66	7	508	376	132
Region M	90	52	38	73	48	25	332	217	115
Region N	283	162	121	223	191	32	1,196	1,035	161
TOTALS	3,429	1,733	1,696	2,968	2,496	472	15,028	12,197	2,831





Published August 29, 2020 6:35 pm

Changes are in RED

Situation Report #163

Most Impacted Counties

Carretica	Carac	*Ch	Fatalitias
Counties	Cases	*Change	Fatalities
Fulton	24,747	+161	513
Gwinnett	24,137	+165	330
Cobb	16,840	+210	390
DeKalb	16,443	+75	297
Hall	7,589	+114	125
Chatham	6,987	+52	120
Clayton	6,430	+64	137
Richmond	5,955	+39	125
Muscogee	5,422	+20	133
Bibb	5,388	+23	118
Cherokee	4,791	+71	78
Henry	4,391	+56	78
Whitfield	3,962	+30	51
Lowndes	3,459	+21	65
Douglas	3,149	+26	64
Columbia	3,100	+15	44
Forsyth	3,057	+42	33
Glynn	3,016	+31	70
Dougherty	2,969	+7	179
Clarke	2,789	+52	26
Houston	2,621	+21	65
Troup	2,584	+14	84
Bartow	2,407	+31	70
Carroll	2,295	+9	60
Unknown	2,536		4

Based on patient county of residence when known *Change in cases from last report

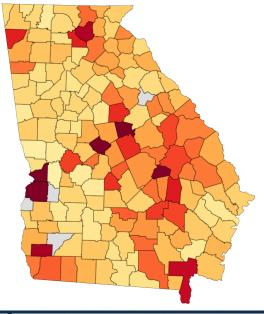
Number in red indicates increase in cases


Cumulative Cases

	Positives	Fatalities
Georgia	267,758	5,576
U.S.	5,948,816	182,653
World	24,826,930	839,068

COVID-19 Reported Cases per 100,000 People Last 14 Days by County

Rates may not be accurate when case counts are <5 and are not presented.





^{*}Current Confirmed COVID-19 Hospitalizations: 1,978

*** Pulled from DPH's 2:50 p.m. Status Report

COVID-19 Mega-Testing Site Schedule Extension

The COVID-19 mega-testing site initially scheduled to be in operation from August 10 - August 26, has extended its calendar through **September 11, 2020**.

The mega-testing site is located at: 1800 Sullivan Road, College Park, Georgia, 30337, and will operate Monday – Friday, 9 a.m. – 5 p.m. Testing is available to all Georgians regardless of symptoms, however, appointments and online registrations are recommended. There is **no charge** for testing.

To register online and to make an appointment, go to doineedacovid19test.com.

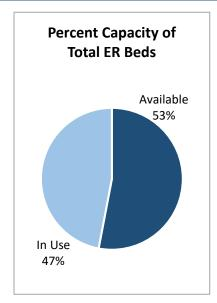
Fatality Statistics					
Average Age	73 years old				
Age Range	1 to 90+ years old				
Male	2,879				
Female	2,688				
Unknown	9				

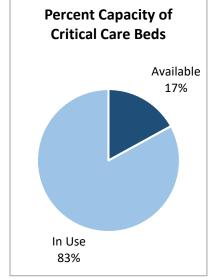
References


www.DoINeedaCOVID19Test.com www.dph.georgia.gov www.gema.ga.gov www.cdc.gov www.coronavirus.gov

COVID-19 Hotline

^{**}Does not include persons under investigation for COVID-19








Adult Ventilator Statistics					
Capacity	2,897				
In Use	1,085 (37%)				
Availability	1,812 (63%)				

		ER Beds		Critic	al Care B	eds	Genera	I Inpatient	Beds
	Сар	Use	Avail	Сар	Use	Avail	Сар	Use	Avail
Region A	133	36	97	49	37	12	464	181	283
Region B	185	36	149	158	131	27	797	628	169
Region C	225	112	113	163	143	20	797	708	89
Region D	1,007	648	359	1,204	970	234	4,855	3,769	1,086
Region E	142	77	65	70	60	10	599	430	169
Region F	306	142	164	234	213	21	1,476	1,219	257
Region G	229	118	111	178	128	50	1,254	990	264
Region H	89	45	44	40	39	1	254	182	72
Region I	142	58	84	98	84	14	651	568	83
Region J	330	123	207	278	241	37	1,065	808	257
Region K	161	57	104	117	102	15	779	572	207
Region L	108	20	88	73	66	7	508	353	155
Region M	90	44	46	73	45	28	332	209	123
Region N	283	109	174	230	200	30	1,217	983	234
TOTALS	3,430	1,625	1,805	2,965	2,459	506	15,048	11,600	3,448





Published August 30, 2020 4:30 pm

Changes are in RED

Situation Report #164

Most Impacted Counties

Counties	Cases	*Change	Fatalities
Fulton	24,801	+54	515
Gwinnett	24,182	+45	333
Cobb	16,896	+56	391
DeKalb	16,498	+55	298
Hall	7,605	+16	125
Chatham	7,012	+25	121
Clayton	6,458	+28	137
Richmond	5,965	+10	125
Muscogee	5,440	+18	134
Bibb	5,375	-13	119
Cherokee	4,817	+26	78
Henry	4,399	+8	78
Whitfield	3,971	+9	51
Lowndes	3,468	+9	65
Douglas	3,154	+5	64
Columbia	3,109	+9	44
Forsyth	3,079	+22	33
Glynn	3,032	+16	70
Dougherty	2,977	+8	179
Clarke	2,842	+53	26
Houston	2,616	-5	67
Troup	2,588	+4	84
Bartow	2,426	+19	70
Carroll	2,310	+15	61
Unknown	2,598		4

Based on patient county of residence when known *Change in cases from last report

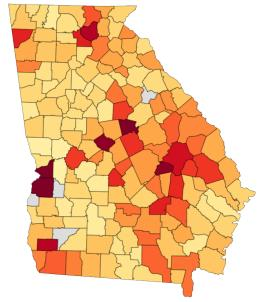
Number in red indicates increase in cases

Cumulative Cases

	Positives	Fatalities
Georgia	268,973	5,604
U.S.	5,982,692	182,789
World	25,079,330	843,842

COVID-19 Reported Cases per 100,000 People Last 14 Days by County

Rates may not be accurate when case counts are <5 and are not presented.





^{*}Current Confirmed COVID-19 Hospitalizations: 1,938

*** Pulled from DPH's 2:50 p.m. Status Report

COVID-19 Mega-Testing Site Schedule Extension

The COVID-19 mega-testing site initially scheduled to be in operation from August 10 - August 26, has extended its calendar through **September 11, 2020**.

The mega-testing site is located at: 1800 Sullivan Road, College Park, Georgia, 30337, and will operate Monday – Friday, 9 a.m. – 5 p.m. Testing is available to all Georgians regardless of symptoms, however, appointments and online registrations are recommended. There is **no charge** for testing.

To register online and to make an appointment, go to doineedacovid19test.com.

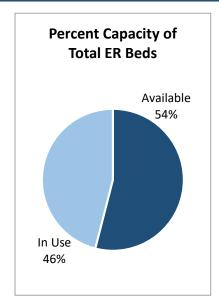
Fatality Statistics			
Average Age 73 years old			
Age Range	1 to 90+ years old		
Male	2,893		
Female	2,702		
Unknown	9		

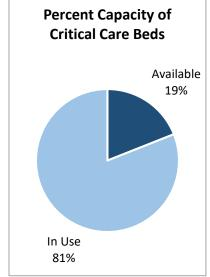
References

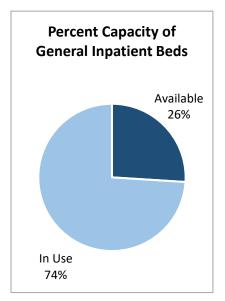
www.DoINeedaCOVID19Test.com www.dph.georgia.gov www.gema.ga.gov www.cdc.gov www.coronavirus.gov

COVID-19 Hotline

^{**}Does not include persons under investigation for COVID-19








Adult Ventilator Statistics			
Capacity	2,897		
In Use	1,066 (37%)		
Availability	1,831 (63%)		

	ER Beds		Critic	Critical Care Beds		General Inpatient Beds			
	Сар	Use	Avail	Сар	Use	Avail	Сар	Use	Avail
Region A	133	38	95	49	36	13	464	179	285
Region B	185	39	146	158	120	38	797	617	180
Region C	225	97	128	163	140	23	797	690	107
Region D	1,007	631	376	1,206	943	263	4,851	3,649	1,202
Region E	142	67	75	70	58	12	599	451	148
Region F	306	152	154	234	209	25	1,472	1,111	361
Region G	229	115	114	178	128	50	1,254	981	273
Region H	89	41	48	40	40	0	257	192	65
Region I	142	56	86	98	85	13	647	533	114
Region J	330	131	199	278	237	41	1,065	772	293
Region K	161	44	117	114	92	22	772	548	224
Region L	108	31	77	73	68	5	508	335	173
Region M	90	42	48	73	42	31	332	212	120
Region N	283	101	182	227	197	30	1,229	928	301
TOTALS	3,430	1,585	1,845	2,962	2,396	566	15,045	11,198	3,847





Published August 31, 2020 3:29 pm

Changes are in RED

Situation Report #165

Most Impacted Counties

		* 01	
Counties	Cases	*Change	Fatalities
Fulton	24,891	+90	518
Gwinnett	24,252	+70	336
Cobb	16,966	+70	391
DeKalb	16,555	+57	300
Hall	7,714	+109	125
Chatham	7,065	+53	121
Clayton	6,478	+20	138
Richmond	6,040	+75	126
Muscogee	5,466	+26	134
Bibb	5,404	+29	121
Cherokee	4,856	+39	78
Henry	4,417	+18	78
Whitfield	3,989	+18	51
Lowndes	3,492	+24	66
Douglas	3,167	+13	64
Columbia	3,142	+33	44
Forsyth	3,091	+12	33
Glynn	3,041	+9	70
Dougherty	2,985	+8	179
Clarke	2,916	+74	26
Houston	2,629	+13	67
Troup	2,589	+1	84
Bartow	2,431	+5	70
Carroll	2,320	+10	61
Unknown	2,470		4

Based on patient county of residence when known *Change in cases from last report

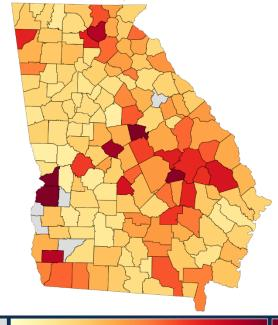
Number in red indicates increase in cases

Cumulative Cases

	Positives	Fatalities
Georgia	270,471	5,632
U.S.	6,014,013	183,312
World	25,318,901	847,797

COVID-19 Reported Cases per 100,000 People Last 14 Days by County

Rates may not be accurate when case counts are <5 and are not presented.





^{*}Current Confirmed COVID-19 Hospitalizations: 1,929

*** Pulled from DPH's 2:50 p.m. Status Report

COVID-19 Mega-Testing Site Schedule Extension

The COVID-19 mega-testing site initially scheduled to be in operation from August 10 - August 26, has extended its calendar through **September 11, 2020**.

The mega-testing site is located at: 1800 Sullivan Road, College Park, Georgia, 30337, and will operate Monday – Friday, 9 a.m. – 5 p.m. Testing is available to all Georgians regardless of symptoms, however, appointments and online registrations are recommended. There is **no charge** for testing.

To register online and to make an appointment, go to doineedacovid19test.com.

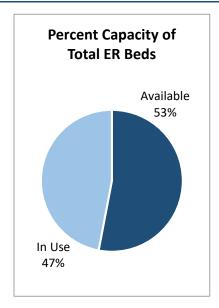
Fatality Statistics			
Average Age 73 years old			
Age Range	1 to 90+ years old		
Male	2,908		
Female	2,715		
Unknown	9		

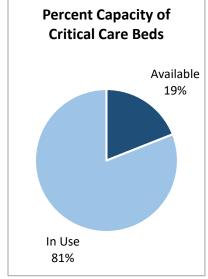
References

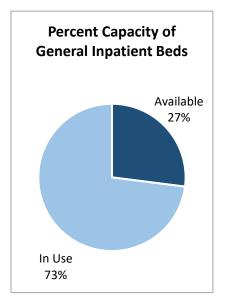
www.DoINeedaCOVID19Test.com www.dph.georgia.gov www.gema.ga.gov www.cdc.gov www.coronavirus.gov

COVID-19 Hotline

^{**}Does not include persons under investigation for COVID-19








Adult Ventilator Statistics			
Capacity	2,896		
In Use	1,082 (37%)		
Availability	1,814 (63%)		

		ER Beds		Critic	al Care B	eds	Genera	l Inpatient	Beds
	Сар	Use	Avail	Сар	Use	Avail	Сар	Use	Avail
Region A	133	31	102	49	35	14	464	232	232
Region B	185	30	155	158	110	48	797	574	223
Region C	225	143	82	163	131	32	797	690	107
Region D	1,007	563	444	1,205	935	270	4,846	3,450	1,396
Region E	142	57	85	70	56	14	599	458	141
Region F	306	165	141	234	213	21	1,464	1,168	296
Region G	229	151	78	178	133	45	1,254	940	314
Region H	89	22	67	40	39	1	258	172	86
Region I	142	64	78	101	90	11	651	518	133
Region J	330	138	192	278	244	34	1,065	811	254
Region K	161	45	116	114	95	19	772	537	235
Region L	108	34	74	73	71	2	508	345	163
Region M	90	37	53	73	47	26	332	200	132
Region N	283	120	163	220	190	30	1,220	943	277
TOTALS	3,430	1,600	1,830	2,956	2,389	567	15,027	11,038	3,989





Published September 1, 2020 3:33 pm

Changes are in RED

Situation Report #166

Most Impacted Counties

Counties	Cases	*Change	Fatalities
Fulton	25,063	+172	525
Gwinnett	24,477	+225	341
Cobb	17,097	+131	395
DeKalb	16,650	+95	304
Hall	7,801	+87	128
Chatham	7,129	+64	124
Clayton	6,529	+51	142
Richmond	6,062	+22	131
Muscogee	5,484	+18	135
Bibb	5,430	+26	127
Cherokee	4,895	+39	79
Henry	4,442	+25	80
Whitfield	4,002	+13	53
Lowndes	3,496	+4	66
Columbia	3,179	+37	45
Douglas	3,179	+12	67
Forsyth	3,154	+63	33
Clarke	3,070	+154	30
Glynn	3,053	+12	71
Dougherty	2,993	+8	180
Houston	2,647	+18	69
Troup	2,602	+13	85
Bartow	2,450	+19	72
Carroll	2,336	+16	62
Unknown	2,480		4

Based on patient county of residence when known *Change in cases from last report

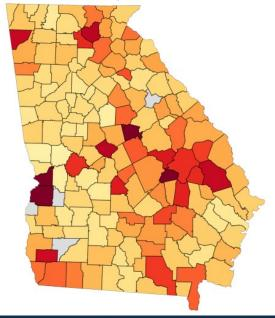
Number in red indicates increase in cases


Cumulative Cases

	Positives	Fatalities
Georgia	272,697	5,733
U.S.	6,055,569	184,114
World	25,572,216	852,405

COVID-19 Reported Cases per 100,000 People Last 14 Days by County

Rates may not be accurate when case counts are <5 and are not presented.





^{*}Current Confirmed COVID-19 Hospitalizations: 1,916

*** Pulled from DPH's 2:50 p.m. Status Report

COVID-19 Mega-Testing Site Schedule Extension

The COVID-19 mega-testing site initially scheduled to be in operation from August 10 - August 26, has extended its calendar through **September 11, 2020**.

The mega-testing site is located at: 1800 Sullivan Road, College Park, Georgia, 30337, and will operate Monday – Friday, 9 a.m. – 5 p.m. Testing is available to all Georgians regardless of symptoms, however, appointments and online registrations are recommended. There is **no charge** for testing.

To register online and to make an appointment, go to doineedacovid19test.com.

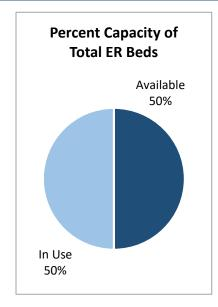
Fatality Statistics			
Average Age 73 years old			
Age Range	1 to 90+ years old		
Male	2,959		
Female	2,765		
Unknown	9		

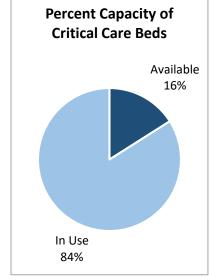
References

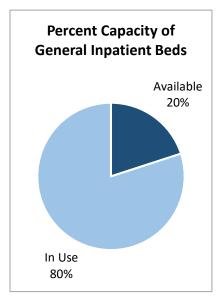
www.DoINeedaCOVID19Test.com www.dph.georgia.gov www.gema.ga.gov www.cdc.gov www.coronavirus.gov

COVID-19 Hotline

^{**}Does not include persons under investigation for COVID-19








Adult Ventilator Statistics			
Capacity	2,877		
In Use	1,055 (37%)		
Availability	1,822 (63%)		

	ER Beds		Critic	Critical Care Beds		Genera	ıl Inpatient	Beds	
	Сар	Use	Avail	Сар	Use	Avail	Сар	Use	Avail
Region A	133	37	96	49	36	13	464	274	190
Region B	185	58	127	158	118	40	797	641	156
Region C	225	120	105	163	146	17	797	735	62
Region D	1,007	647	360	1,206	986	220	4,858	3,785	1,073
Region E	142	41	101	70	61	9	599	530	69
Region F	306	159	147	234	214	20	1,476	1,198	278
Region G	229	140	89	178	138	40	1,254	975	279
Region H	89	32	57	40	36	4	264	194	70
Region I	142	63	79	102	91	11	671	644	27
Region J	330	169	161	278	256	22	1,061	869	192
Region K	161	57	104	116	92	24	770	556	214
Region L	108	39	69	73	69	4	508	360	148
Region M	90	40	50	73	51	22	332	222	110
Region N	283	114	169	220	204	16	1,189	1,001	188
TOTALS	3,430	1,716	1,714	2,960	2,498	462	15,040	11,984	3,056





Published September 2, 2020 3:42 pm

Changes are in RED

Situation Report #167

Most Impacted Counties

most impacted countres									
Counties	Cases	*Change	Fatalities						
Fulton	25,150	+87	527						
Gwinnett	24,608	+131	343						
Cobb	17,210	+113	395						
DeKalb	16,716	+66	309						
Hall	7,869	+68	128						
Chatham	7,161	+32	125						
Clayton	6,561	+32	142						
Richmond	6,102	+40	133						
Muscogee	5,526	+42	141						
Bibb	5,431	+1	130						
Cherokee	4,962	+67	79						
Henry	4,467	+25	81						
Whitfield	4,030	+28	55						
Lowndes	3,521	+25	67						
Columbia	3,210	+31	45						
Forsyth	3,200	+46	33						
Douglas	3,192	+13	67						
Clarke	3,149	+79	30						
Glynn	3,077	+24	73						
Dougherty	3,005	+12	179						
Houston	2,670	+23	70						
Troup	2,614	+12	86						
Bartow	2,479	+29	72						
Carroll	2,346	+10	62						
Unknown	2,508		4						

Based on patient county of residence when known

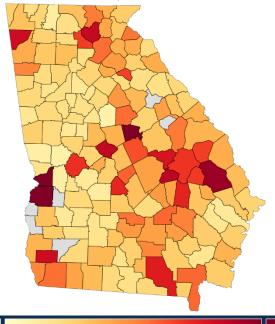
Number in red indicates increase in cases

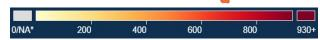
Cumulative Cases

	Positives	Fatalities
Georgia	274,613	5,795
U.S.	6,088,187	184,803
World	25,836,032	858,436

COVID-19 Reported Cases per 100,000 People Last 14 Days by County

Rates may not be accurate when case counts are <5 and are not presented.





^{*}Current Confirmed COVID-19 Hospitalizations: 1,859

*** Pulled from DPH's 2:50 p.m. Status Report

COVID-19 Mega-Testing Site Schedule Extension

The COVID-19 mega-testing site initially scheduled to be in operation from August 10 - August 26, has extended its calendar through **September 11, 2020**.

The mega-testing site is located at: 1800 Sullivan Road, College Park, Georgia, 30337, and will operate Monday – Friday, 9 a.m. – 5 p.m. Testing is available to all Georgians regardless of symptoms, however, appointments and online registrations are recommended. There is **no charge** for testing.

To register online and to make an appointment, go to doineedacovid19test.com.

Fatality Statistics						
Average Age 73 years old						
Age Range	1 to 90+ years old					
Male	2,996					
Female	2,794					
Unknown	5					

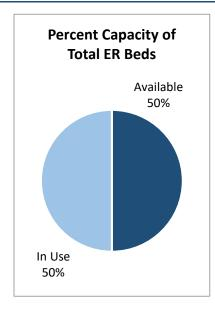
References

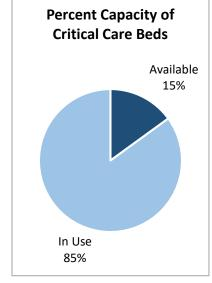
www.DoINeedaCOVID19Test.com www.dph.georgia.gov www.gema.ga.gov www.cdc.gov www.coronavirus.gov

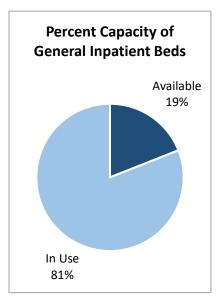
COVID-19 Hotline

^{*}Change in cases from last report

^{**}Does not include persons under investigation for COVID-19








Adult Ventilator Statistics						
Capacity	2,878					
In Use	1,029 (36%)					
Availability	1,849 (64%)					

	ER Beds		Critic	Critical Care Beds			General Inpatient Beds		
	Сар	Use	Avail	Сар	Use	Avail	Сар	Use	Avail
Region A	133	43	90	49	37	12	464	266	198
Region B	185	103	82	158	138	20	797	613	184
Region C	225	103	122	163	137	26	797	737	60
Region D	1,007	589	418	1,208	993	215	4,868	3,887	981
Region E	142	48	94	70	63	7	599	488	111
Region F	306	190	116	234	202	32	1,476	1,228	248
Region G	229	136	93	178	143	35	1,254	1,013	241
Region H	89	33	56	40	39	1	263	200	63
Region I	142	60	82	102	91	11	660	656	4
Region J	330	163	167	278	261	17	1,061	930	131
Region K	161	56	105	117	99	18	769	538	231
Region L	108	48	60	73	67	6	508	371	137
Region M	90	49	41	73	54	19	332	224	108
Region N	283	111	172	223	205	18	1,204	1,038	166
TOTALS	3,430	1,732	1,698	2,966	2,529	437	15,052	12,189	2,863





Published September 3, 2020 3:31 pm

Changes are in RED

Situation Report #168

Most Impacted Counties

	•		
Counties	Cases	*Change	Fatalities
Fulton	25,339	+189	531
Gwinnett	24,763	+155	346
Cobb	17,375	+165	397
DeKalb	16,837	+121	311
Hall	7,946	+77	130
Chatham	7,240	+79	129
Clayton	6,596	+35	146
Richmond	6,165	+63	135
Muscogee	5,547	+21	145
Bibb	5,463	+32	131
Cherokee	5,056	+94	79
Henry	4,492	+25	83
Whitfield	4,064	+34	55
Lowndes	3,550	+29	71
Clarke	3,322	+173	31
Columbia	3,240	+30	46
Forsyth	3,240	+40	35
Douglas	3,216	+24	67
Glynn	3,119	+42	77
Dougherty	2,993	-12	179
Houston	2,706	+36	71
Troup	2,627	+13	87
Bartow	2,506	+27	73
Floyd	2,417	+74	34
Unknown	2,419		3

Based on patient county of residence when known

*Change in cases from last report

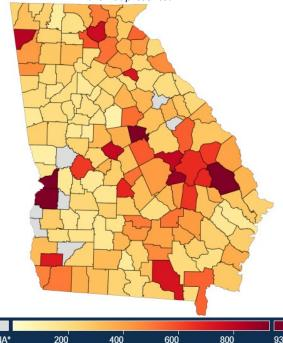
Number in red indicates increase in cases

Cumulative Cases

	Positives	Fatalities
Georgia	277,288	5,868
U.S.	6,131,344	186,293
World	26,118,288	864,801

COVID-19 Reported Cases per 100,000 People Last 14 Days by County

Rates may not be accurate when case counts are <5 and are not presented.



^{*}Current Confirmed COVID-19 Hospitalizations: 1,793

*** Pulled from DPH's 2:50 p.m. Status Report

COVID-19 Mega-Testing Site Schedule Extension

The COVID-19 mega-testing site initially scheduled to be in operation from August 10 - August 26, has extended its calendar through **September 11, 2020**.

The mega-testing site is located at: 1800 Sullivan Road, College Park, Georgia, 30337, and will operate Monday – Friday, 9 a.m. – 5 p.m. Testing is available to all Georgians regardless of symptoms, however, appointments and online registrations are recommended. There is **no charge** for testing.

To register online and to make an appointment, go to doineedacovid19test.com.

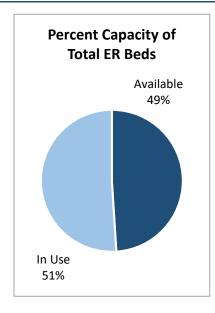
Fatality Statistics						
Average Age	73 years old					
Age Range	1 to 90+ years old					
Male	3,034					
Female	2,828					
Unknown	6					

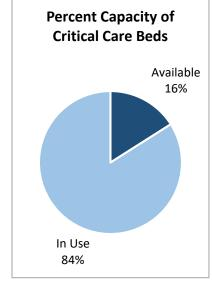
References

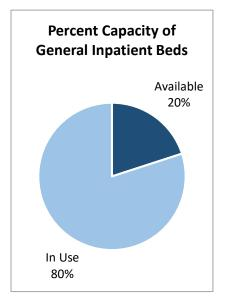
www.DoINeedaCOVID19Test.com www.dph.georgia.gov www.gema.ga.gov www.cdc.gov www.coronavirus.gov

COVID-19 Hotline

^{**}Does not include persons under investigation for COVID-19








Adult Ventilator Statistics						
Capacity	2,875					
In Use	1,028 (36%)					
Availability	1,847 (64%)					

	ER Beds			Critic	Critical Care Beds		General Inpatient Beds		
	Сар	Use	Avail	Сар	Use	Avail	Сар	Use	Avail
Region A	133	38	95	49	40	9	464	254	210
Region B	185	62	123	158	110	48	797	624	173
Region C	225	109	116	163	141	22	800	740	60
Region D	1,007	645	362	1,210	991	219	4,873	3,967	906
Region E	142	58	84	70	63	7	599	499	100
Region F	306	163	143	234	200	34	1,476	1,239	237
Region G	229	160	69	178	145	33	1,254	999	255
Region H	89	27	62	40	39	1	259	185	74
Region I	142	60	82	100	90	10	664	531	133
Region J	330	126	204	278	255	23	1,061	876	185
Region K	161	51	110	117	94	23	769	546	223
Region L	108	58	50	73	67	6	508	367	141
Region M	90	38	52	73	56	17	332	210	122
Region N	283	143	140	219	202	17	1,178	1,023	155
TOTALS	3,430	1,738	1,692	2,962	2,493	469	15,034	12,060	2,974





Published September 4, 2020 3:36 pm

Changes are in RED

Situation Report #169

Most Impacted Counties

Counties	Cases	*Change	Fatalities
Fulton	25,439	+100	535
Gwinnett	24,870	+107	351
Cobb	17,479	+104	401
DeKalb	16,900	+63	311
Hall	8,023	+77	130
Chatham	7,282	+42	130
Clayton	6,618	+22	146
Richmond	6,191	+26	137
Muscogee	5,580	+33	146
Bibb	5,486	+23	131
Cherokee	5,095	+39	80
Henry	4,529	+37	84
Whitfield	4,079	+15	55
Lowndes	3,565	+15	72
Clarke	3,410	+88	32
Forsyth	3,281	+41	36
Columbia	3,266	+26	46
Douglas	3,227	+11	67
Glynn	3,141	+22	78
Dougherty	3,001	+8	180
Houston	2,735	+29	71
Troup	2,634	+7	89
Bartow	2,520	+14	73
Floyd	2,446	+29	34
Unknown	2,505		3

Based on patient county of residence when known

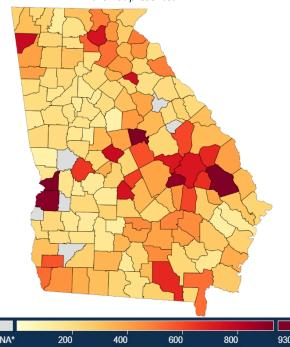
Number in red indicates increase in cases

Cumulative Cases

	Positives	Fatalities			
Georgia	279,354	5,931			
U.S.	6,176,623	187,200			
World	26,418,530	870,790			

COVID-19 Reported Cases per 100,000 People Last 14 Days by County

Rates may not be accurate when case counts are <5 and are not presented.



*Current Confirmed COVID-19 Hospitalizations: 1,742

*** Pulled from DPH's 2:50 p.m. Status Report

GIO COVID-19 Data Hub Replaces GEMA/HS COVID-19 SITREP On Sept. 5

With the recent release of the web-based COVID-19 Data Hub by the Georgia Geospatial Information Office, effective Saturday, Sept. 5, the Georgia Emergency Management and Homeland Security Agency will no longer publish the daily COVID-19 Situation Report.

Data in the GEMA/HS SITREP, including hospitalization bed and ventilator capacity, as well as other information can now be accessed at https://covid-hub.gio.georgia.gov. These numbers are updated twice daily.

Fatality Statistics						
Average Age 73 years old						
Age Range	1 to 90+ years old					
Male	3,069					
Female	2,856					
Unknown	6					

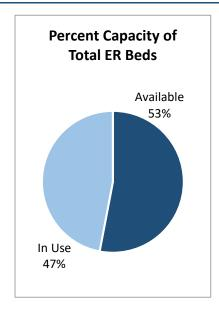
References

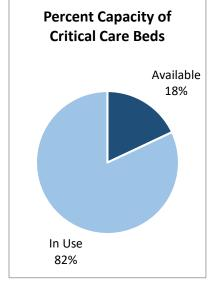
www.DoINeedaCOVID19Test.com www.dph.georgia.gov www.gema.ga.gov www.cdc.gov www.coronavirus.gov

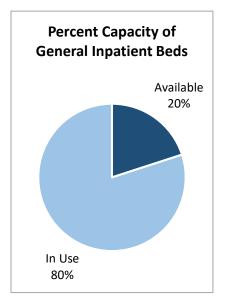
COVID-19 Hotline

^{*}Change in cases from last report

^{**}Does not include persons under investigation for COVID-19







Adult Ventilator Statistics					
Capacity	2,880				
In Use	1,030 (36%)				
Availability	1,850 (64%)				

	ER Beds			Critical Care Beds		General Inpatient Beds			
	Сар	Use	Avail	Сар	Use	Avail	Сар	Use	Avail
Region A	133	38	95	49	33	16	464	227	237
Region B	185	51	134	155	61	94	797	618	179
Region C	225	114	111	163	142	21	800	752	48
Region D	1,007	631	376	1,210	1,000	210	4,875	3,950	925
Region E	142	70	72	70	57	13	599	491	108
Region F	306	169	137	232	204	28	1,470	1,289	181
Region G	229	113	116	178	134	44	1,254	993	261
Region H	89	38	51	41	39	2	261	186	75
Region I	142	51	91	98	92	6	654	527	127
Region J	330	117	213	225	190	35	1,086	841	245
Region K	161	42	119	117	100	17	768	530	238
Region L	108	39	69	73	63	10	508	352	156
Region M	90	32	58	73	56	17	332	209	123
Region N	283	122	161	213	195	18	1,192	1,027	165
TOTALS	3,430	1,627	1,803	2,897	2,366	531	15,060	11,992	3,068

